

Western Downs **Regional Council**

Planning Scheme

Flood Hazard Overlay Map (OM-004)



Low Flood Hazard Area (1% AEP) Medium Flood Hazard Area (1% AEP) High Flood Hazard Area (1% AEP) Extreme Flood Hazard Area (1% AEP)



Hazard Extents

Potential Flood Hazard Areas

Cadastre

Council Boundary



AEP = Annual Exceedance Probability

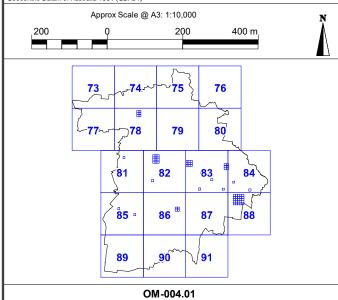
Western Downs Regional Council (C) The State of Queensland

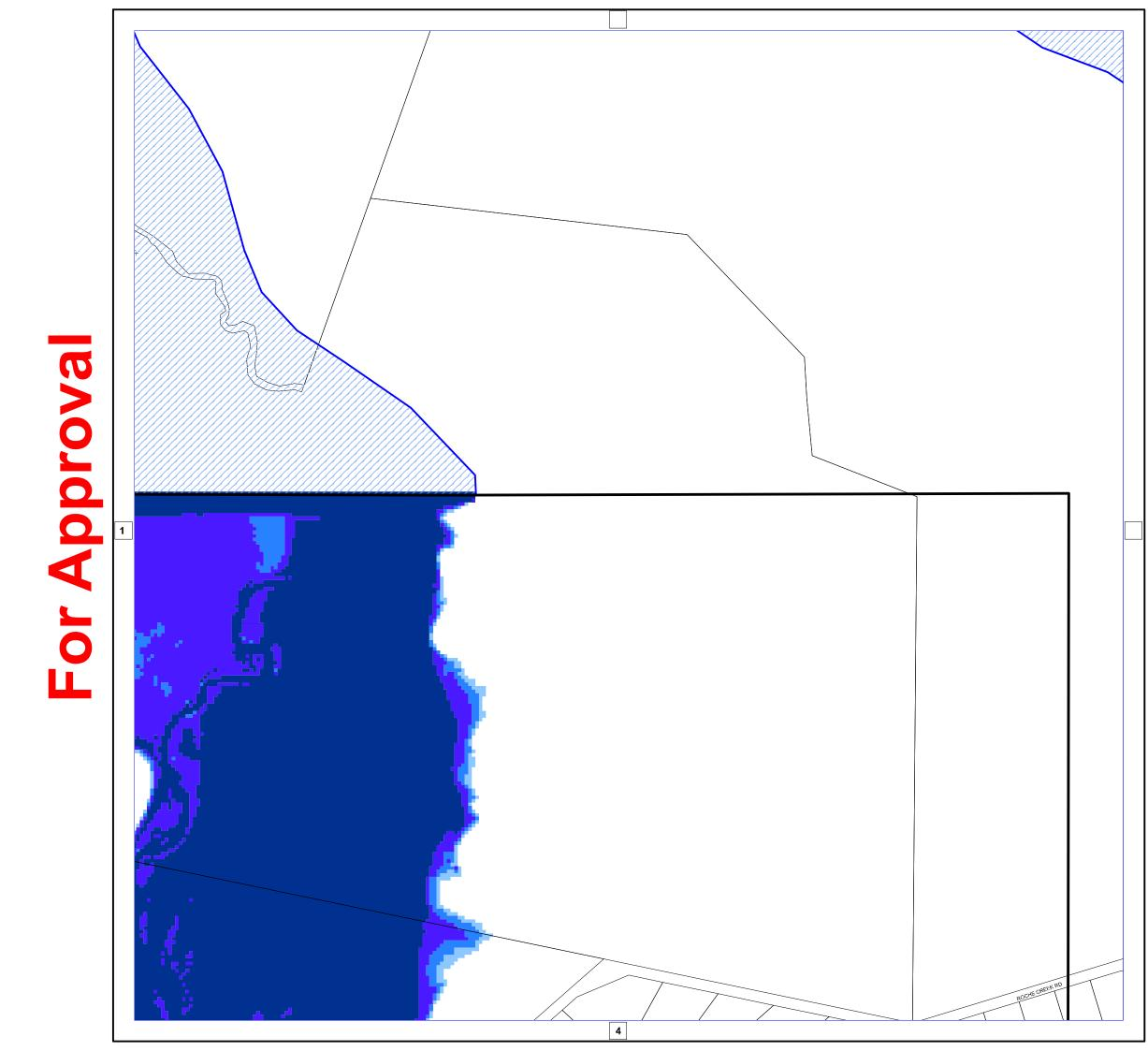
Department of Natural Resources and Mines (DNRM) [2019]

DISCLAIMER: Users of the information recorded in this document (the Information) accept all responsibility and risk associated with the use of the Information and should seek professional advice in relation to dealings with property.

Despite Department of Natural Resources and Mines (DNRM)'s best efforts, DNRM makes no representations or warranties in relation to the Information, and, to the extent permitted by law, exclude or limit all warranties relating to correctness, accuracy, reliability, completeness or currency and all liability for any direct, indirect and consequential costs, losses, damages and expenses incurred in any way (including but not limited to that arising from negligence) in connection with any use of our reliance on the Information.

Copyright Western Downs Regional Council 2019





Western Downs **Regional Council**

Planning Scheme

Flood Hazard Overlay Map (OM-004)

| Le | g | e | ľ | 10 | |
|----|---|---|---|----|--|
| | | | | | |

Low Flood Hazard Area (1% AEP) Medium Flood Hazard Area (1% AEP) High Flood Hazard Area (1% AEP) Extreme Flood Hazard Area (1% AEP)



Hazard Extents

Potential Flood Hazard Areas

Cadastre

Council Boundary

AEP = Annual Exceedance Probability

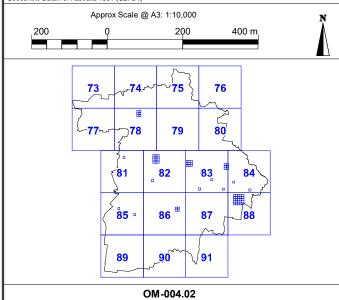
Western Downs Regional Council (C) The State of Queensland

Department of Natural Resources and Mines (DNRM) [2019]

DISCLAIMER: Users of the information recorded in this document (the Information) accept all responsibility and risk associated with the use of the Information and should seek professional advice in relation to dealings with property.

Despite Department of Natural Resources and Mines (DNRM)'s best efforts, DNRM makes no representations or warranties in relation to the Information, and, to the extent permitted by law, exclude or limit all warranties relating to correctness, accuracy, reliability, completeness or currency and all liability for any direct, indirect and consequential costs, losses, damages and expenses incurred in any way (including but not limited to that arising from negligence) in connection with any use of our reliance on the Information.

Copyright Western Downs Regional Council 2019





Western Downs **Regional Council**

Planning Scheme

Flood Hazard Overlay Map (OM-004)



Low Flood Hazard Area (1% AEP) Medium Flood Hazard Area (1% AEP) High Flood Hazard Area (1% AEP) Extreme Flood Hazard Area (1% AEP)



Hazard Extents

Potential Flood Hazard Areas

Cadastre

Council Boundary



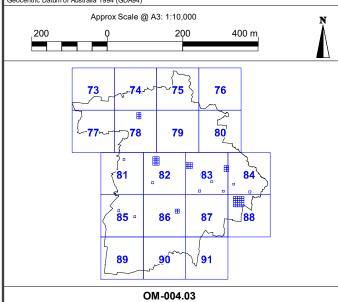
AEP = Annual Exceedance Probability

Western Downs Regional Council (C) The State of Queensland Department of Natural Resources and Mines (DNRM) [2019]

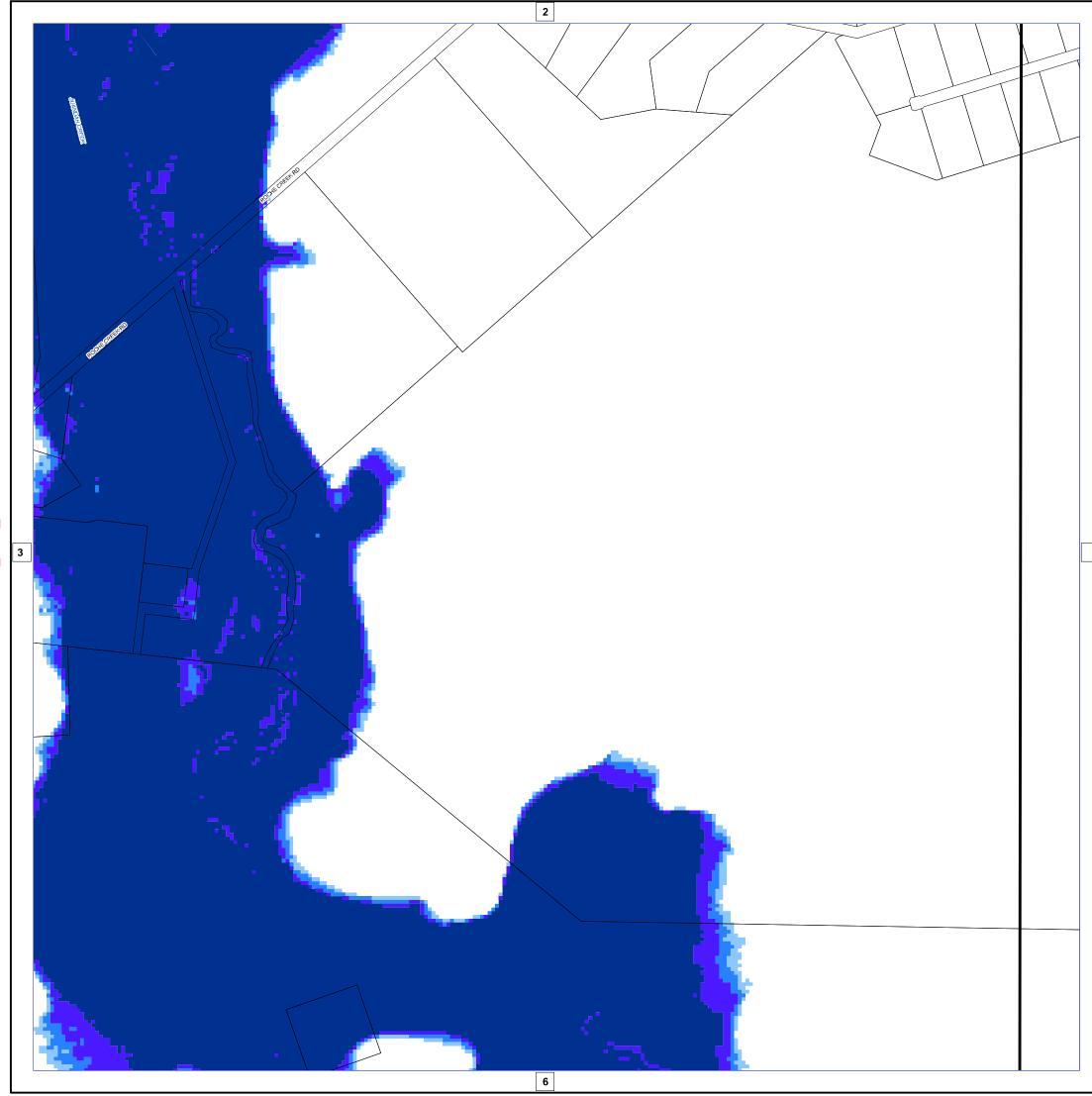
DISCLAIMER: Users of the information recorded in this document (the Information) accept all responsibility and risk associated with the use of the Information and should seek professional advice in relation to dealings with property.

Despite Department of Natural Resources and Mines (DNRM)'s best efforts, DNRM makes no representations or warranties in relation to the Information, and, to the extent permitted by law, exclude or limit all warranties relating to correctness, accuracy, reliability, completeness or currency and all if lability for any direct indirect and consequential costs, losses, damages and expenses incurred in any way (including but not limited to that arising from negligence) in connection with any use of our reliance on the Information.

Copyright Western Downs Regional Council 2019



or Approva



WESTERN DOWNS REGIONAL

Western Downs **Regional Council**

Planning Scheme

Flood Hazard Overlay Map (OM-004)

| Le | g | e | ľ | 10 | |
|----|---|---|---|----|--|
| | | | | | |

Low Flood Hazard Area (1% AEP) Medium Flood Hazard Area (1% AEP) High Flood Hazard Area (1% AEP) Extreme Flood Hazard Area (1% AEP)

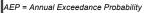


Hazard Extents

Potential Flood Hazard Areas

Cadastre

Council Boundary



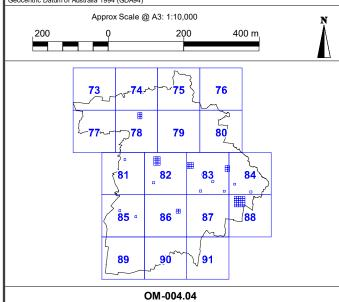
Western Downs Regional Council (C) The State of Queensland

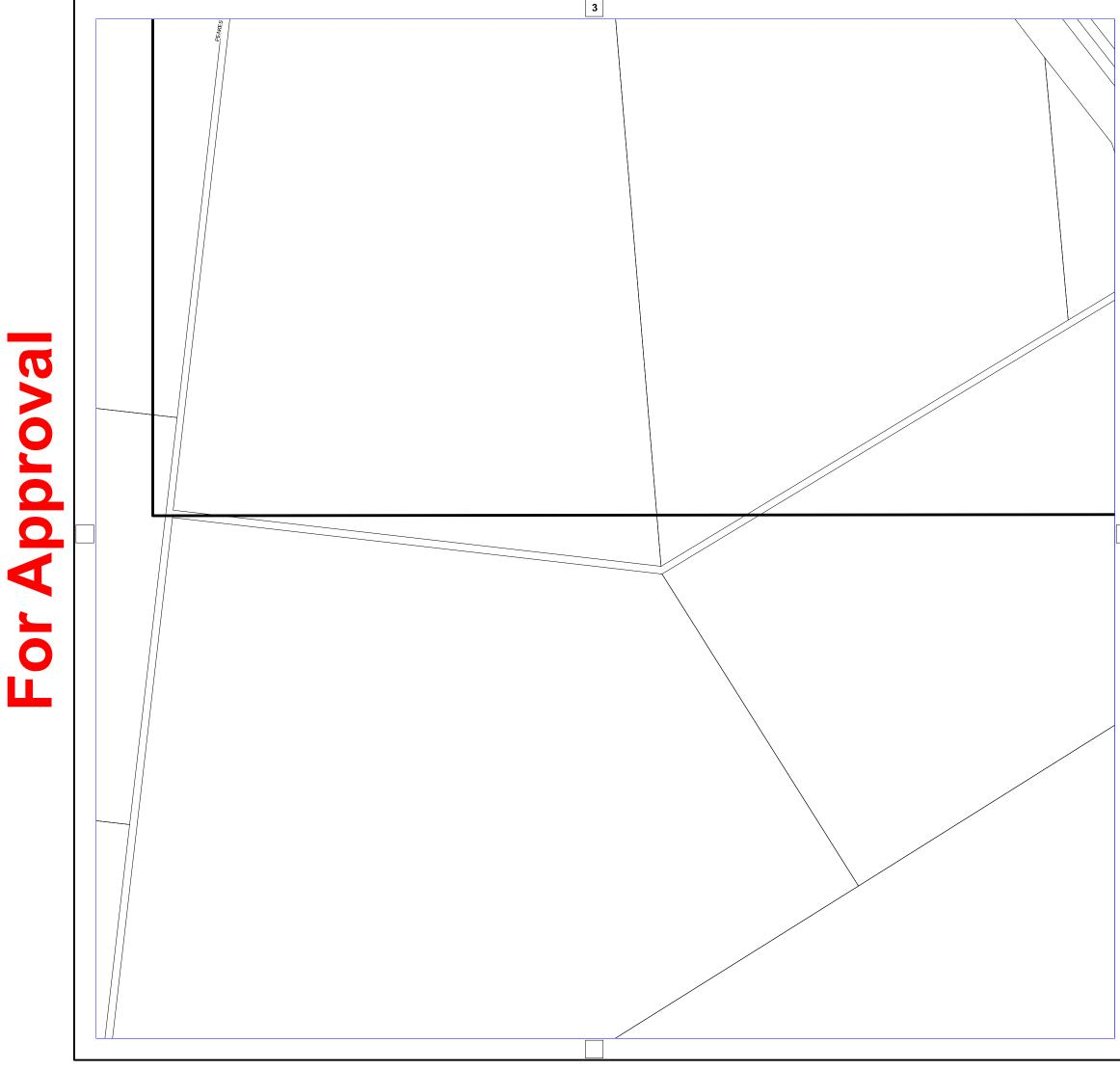
Department of Natural Resources and Mines (DNRM) [2019]

DISCLAIMER: Users of the information recorded in this document (the Information) accept all responsibility and risk associated with the use of the Information and should seek professional advice in relation to dealings with property.

Despite Department of Natural Resources and Mines (DNRM)'s best efforts, DNRM makes no representations or warranties in relation to the Information, and, to the extent permitted by law, exclude or limit all warranties relating to correctness, accuracy, reliability, completeness or currency and all liability for any direct, indirect and consequential costs, losses, damages and expenses incurred in any way (including but not limited to that arising from negligence) in connection with any use of our reliance on the Information.

Copyright Western Downs Regional Council 2019

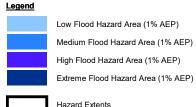




Western Downs **Regional Council**

Planning Scheme

Flood Hazard Overlay Map (OM-004)



Hazard Extents

Potential Flood Hazard Areas

High Flood Hazard Area (1% AEP)

Cadastre

Council Boundary



AEP = Annual Exceedance Probability

Western Downs Regional Council (C) The State of Queensland

Department of Natural Resources and Mines (DNRM) [2019]

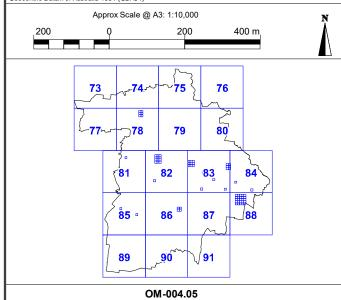
DISCLAIMER: Users of the information recorded in this document (the Information) accept all responsibility and risk associated with the use of the Information and should seek professional advice in relation to dealings with property.

Despite Department of Natural Resources and Mines (DNRM)'s best efforts, DNRM makes no representations or warranties in relation to the Information, and, to the extent permitted by law, exclude or limit all warranties relating to correctness, accuracy, reliability, completeness or currency and all liability for any direct, indirect and consequential costs, losses, damages and expenses incurred in any way (including but not limited to that arising from negligence) in connection with any use of our reliance on the Information.

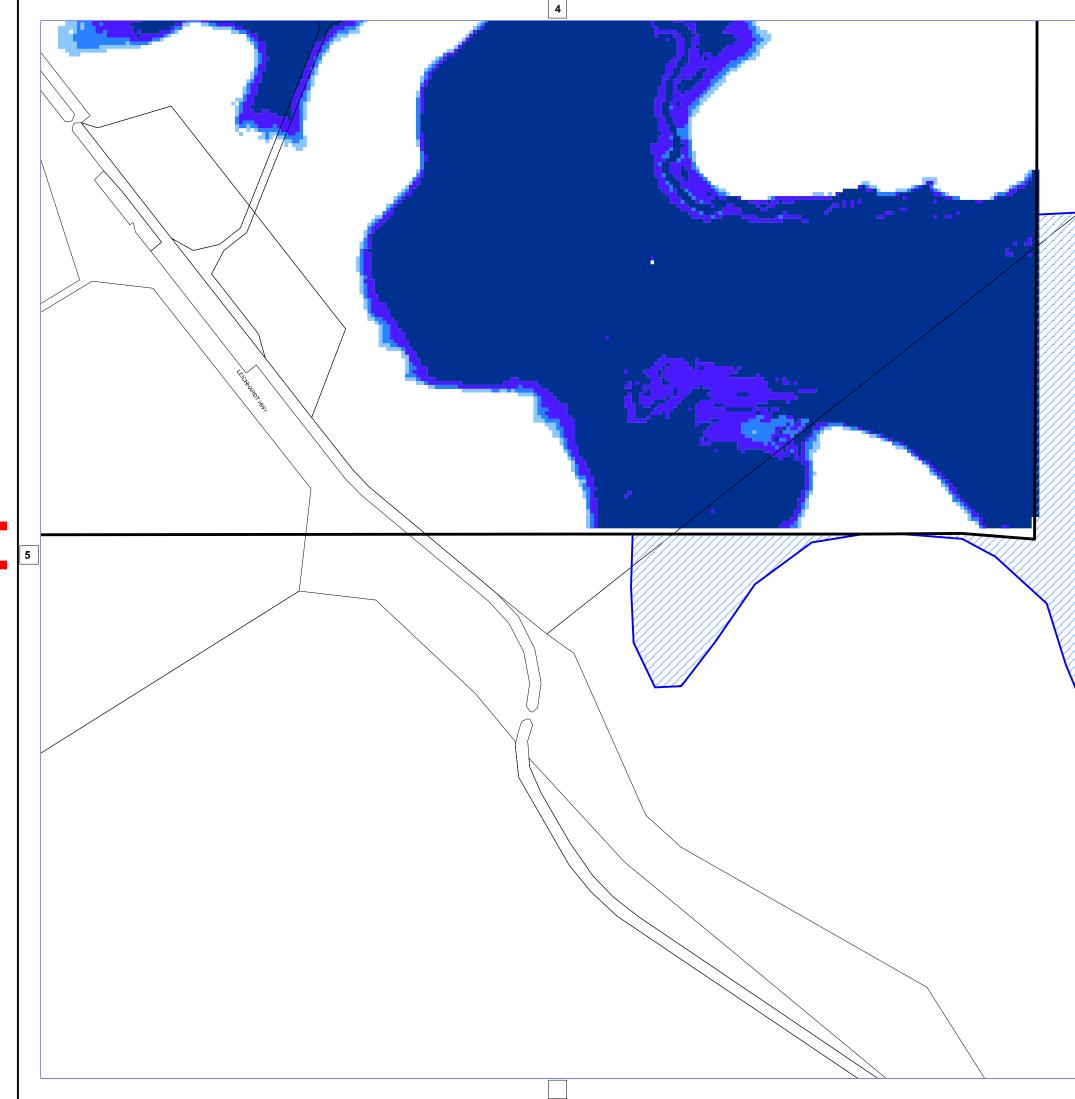
Copyright Western Downs Regional Council 2019

Date Generated: 30/04/2019

Revision 2.0 Geocentric Datum of Australia 1994 (GDA94)



Approva ² D



WESTERN DOWNS REGIONAL

Western Downs **Regional Council**

Planning Scheme

Flood Hazard Overlay Map (OM-004)

| Leg | er | ۱d |
|-----|----|----|
| | | |


Low Flood Hazard Area (1% AEP) Medium Flood Hazard Area (1% AEP) High Flood Hazard Area (1% AEP) Extreme Flood Hazard Area (1% AEP) Hazard Extents



Potential Flood Hazard Areas

Cadastre

Council Boundary



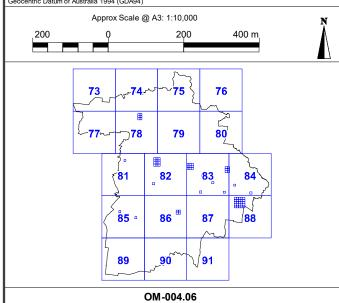
Western Downs Regional Council (C) The State of Queensland

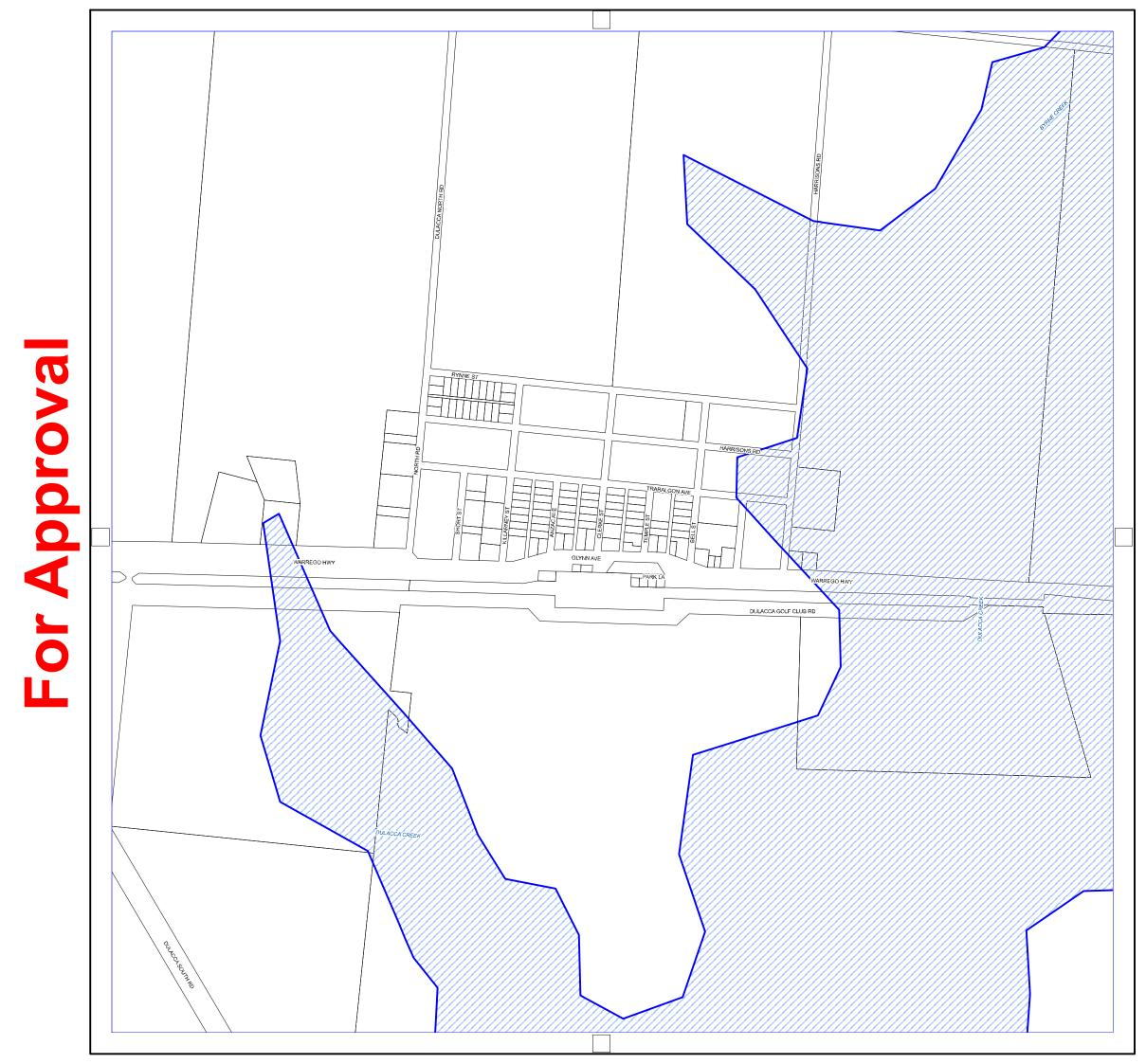
Department of Natural Resources and Mines (DNRM) [2019]

DISCLAIMER: Users of the information recorded in this document (the Information) accept all responsibility and risk associated with the use of the Information and should seek professional advice in relation to dealings with property.

Despite Department of Natural Resources and Mines (DNRM)'s best efforts, DNRM makes no representations or warranties in relation to the Information, and, to the extent permitted by law, exclude or limit all warranties relating to correctness, accuracy, reliability, completeness or currency and all liability for any direct, indirect and consequential costs, losses, damages and expenses incurred in any way (including but not limited to that arising from negligence) in connection with any use of our reliance on the Information.

Copyright Western Downs Regional Council 2019





Western Downs **Regional Council**

Planning Scheme

Flood Hazard Overlay Map (OM-004)

| Leg | er | ۱d |
|-----|----|----|
| | | |

Low Flood Hazard Area (1% AEP) Medium Flood Hazard Area (1% AEP) High Flood Hazard Area (1% AEP) Extreme Flood Hazard Area (1% AEP)



Hazard Extents

Potential Flood Hazard Areas

Cadastre

Council Boundary

AEP = Annual Exceedance Probability

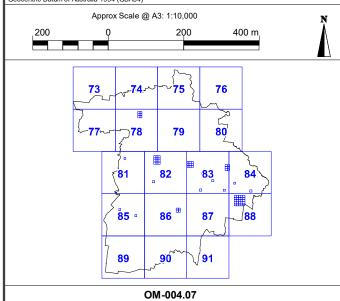
Western Downs Regional Council (C) The State of Queensland

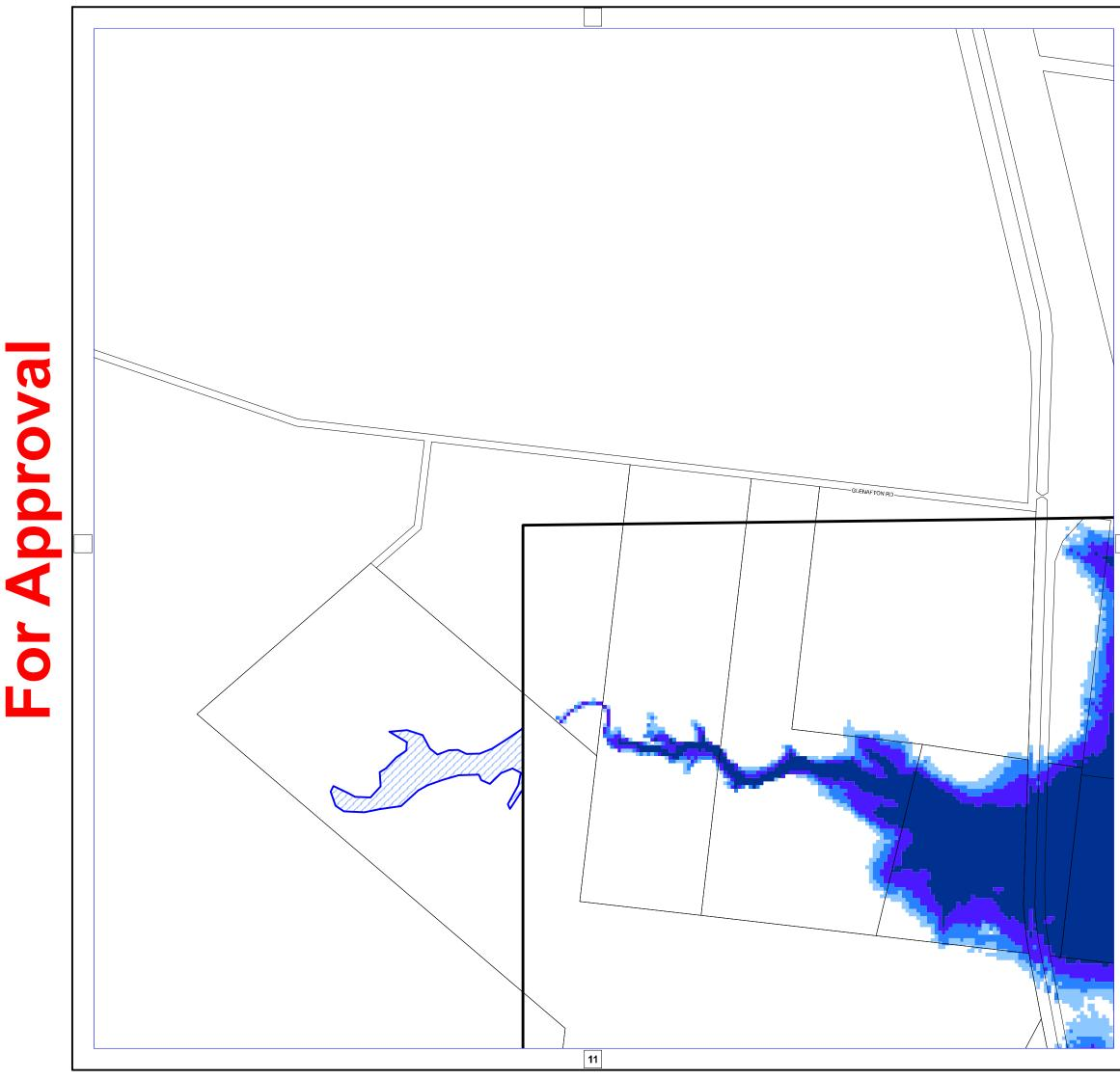
Department of Natural Resources and Mines (DNRM) [2019]

DISCLAIMER: Users of the information recorded in this document (the Information) accept all responsibility and risk associated with the use of the Information and should seek professional advice in relation to dealings with property.

Despite Department of Natural Resources and Mines (DNRM)'s best efforts, DNRM makes no representations or warranties in relation to the Information, and, to the extent permitted by law, exclude or limit all warranties relating to correctness, accuracy, reliability, completeness or currency and all liability for any direct, indirect and consequential costs, losses, damages and expenses incurred in any way (including but not limited to that arising from negligence) in connection with any use of our reliance on the Information.

Copyright Western Downs Regional Council 2019



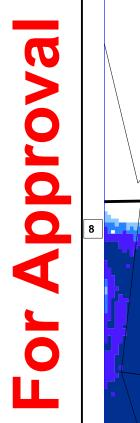


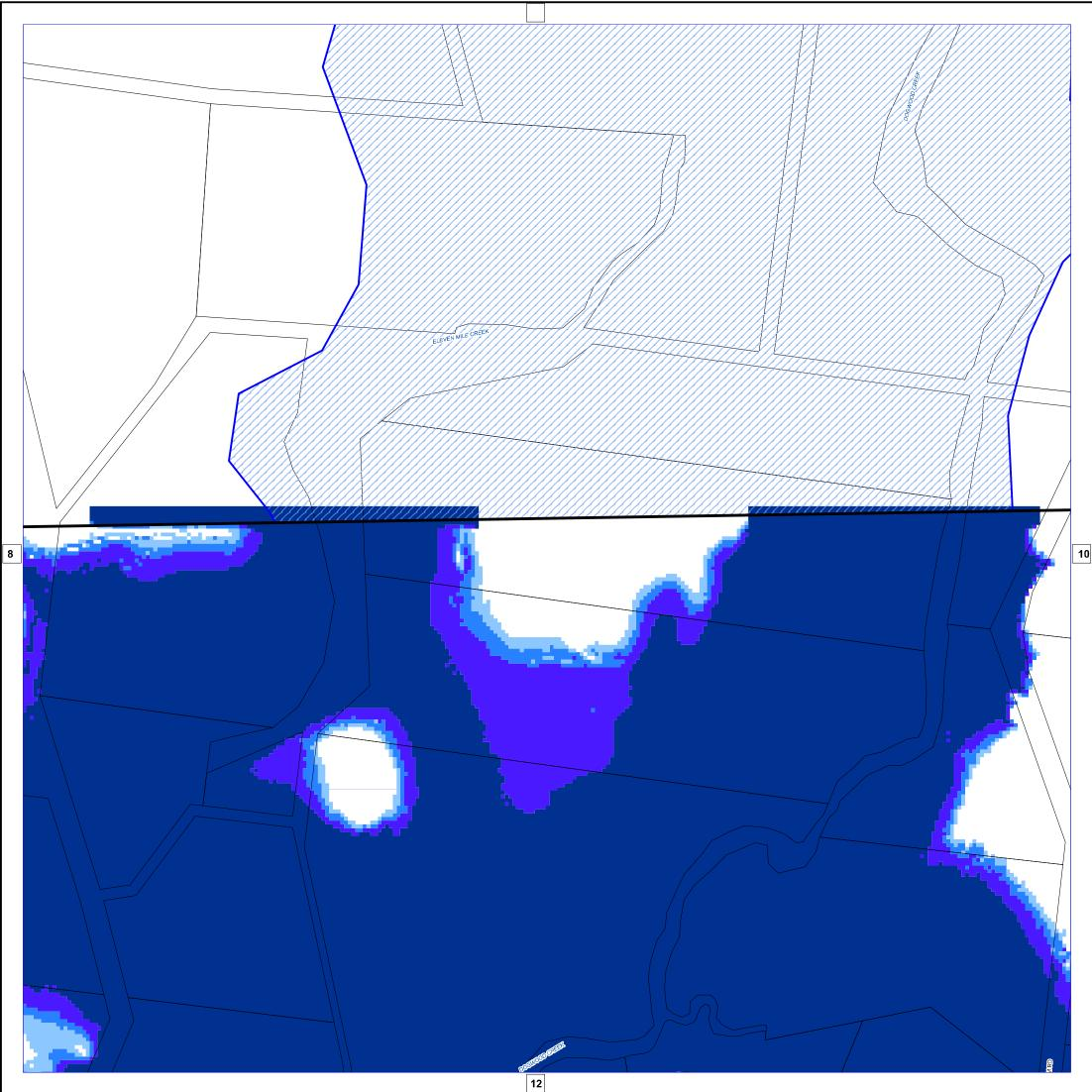
Western Downs **Regional Council**

Planning Scheme

Flood Hazard Overlay Map (OM-004)

Legend Low Flood Hazard Area (1% AEP) Medium Flood Hazard Area (1% AEP) High Flood Hazard Area (1% AEP) Extreme Flood Hazard Area (1% AEP) Hazard Extents Potential Flood Hazard Areas Cadastre Council Boundary AEP = Annual Exceedance Probability Western Downs Regional Council (C) The State of Queensland Department of Natural Resources and Mines (DNRM) [2019] DISCLAIMER: Users of the information recorded in this document (the Information) accept all responsibility and risk associated with the use of the Information and should seek professional advice in relation to dealings with property. Despite Department of Natural Resources and Mines (DNRM)'s best efforts, DNRM makes no representations or warranties in relation to the Information, and, to the extent permitted by law, exclude or limit all warranties relating to correctness, accuracy, reliability, completeness or currency and all flability for any direct, indirect and consequential costs, losses, damages and expenses incurred in any way (including but not limited to that arising from negligence) in connection with any use of our reliance on the Information. Copyright Western Downs Regional Council 2019 Date Generated: 30/04/2019 Revision 2.0 Geocentric Datum of Australia 1994 (GDA94) Approx Scale @ A3: 1:10,000 200 400 m 200 0 73 ʻ**7**5 76 80 79 78 -77 Ħ **82** 83 **18** 84 86 85 • 87 188 90 89 ****/91







Planning Scheme

Flood Hazard Overlay Map (OM-004) Legend Low Flood Hazard Area (1% AEP) Medium Flood Hazard Area (1% AEP) High Flood Hazard Area (1% AEP) Extreme Flood Hazard Area (1% AEP) Hazard Extents Potential Flood Hazard Areas Cadastre Council Boundary AEP = Annual Exceedance Probability Western Downs Regional Council (C) The State of Queensland Department of Natural Resources and Mines (DNRM) [2019] DISCLAIMER: Users of the information recorded in this document (the Information) accept all responsibility and risk associated with the use of the Information and should seek professional advice in relation to dealings with property. Despite Department of Natural Resources and Mines (DNRM)'s best efforts, DNRM makes no representations or warranties in relation to the Information, and, to the extent permitted by law, exclude or limit all warranties relating to correctness, accuracy, reliability, completeness or currency and all liability for any direct, indirect and consequential costs, losses, damages and expenses incurred in any way (including but not limited to that arising from negligence) in connection with any use of our reliance on the Information. Copyright Western Downs Regional Council 2019 Date Generated: 30/04/2019 Revision 2.0 Geocentric Datum of Australia 1994 (GDA94) Approx Scale @ A3: 1:10,000 400 m 200 200 0 73 ʻ**7**5 76 80 79 78 -77 Ħ **82** 83 **18** 84 86 85 • 87 188 90 89 ****/91



Western Downs Regional Council

Planning Scheme

Flood Hazard Overlay Map (OM-004)

| Leg | er | ۱d |
|-----|----|----|
| | | |

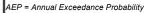
Low Flood Hazard Area (1% AEP) Medium Flood Hazard Area (1% AEP) High Flood Hazard Area (1% AEP) Extreme Flood Hazard Area (1% AEP) Hazard Extents

7777

Potential Flood Hazard Areas

Cadastre

Council Boundary



Western Downs Regional Council (C) The State of Queensland

Department of Natural Resources and Mines (DNRM) [2019]

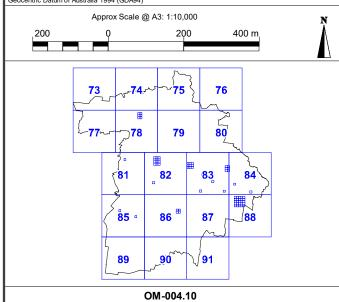
DISCLAIMER: Users of the information recorded in this document (the Information) accept all responsibility and risk associated with the use of the Information and should seek professional advice in relation to dealings with property.

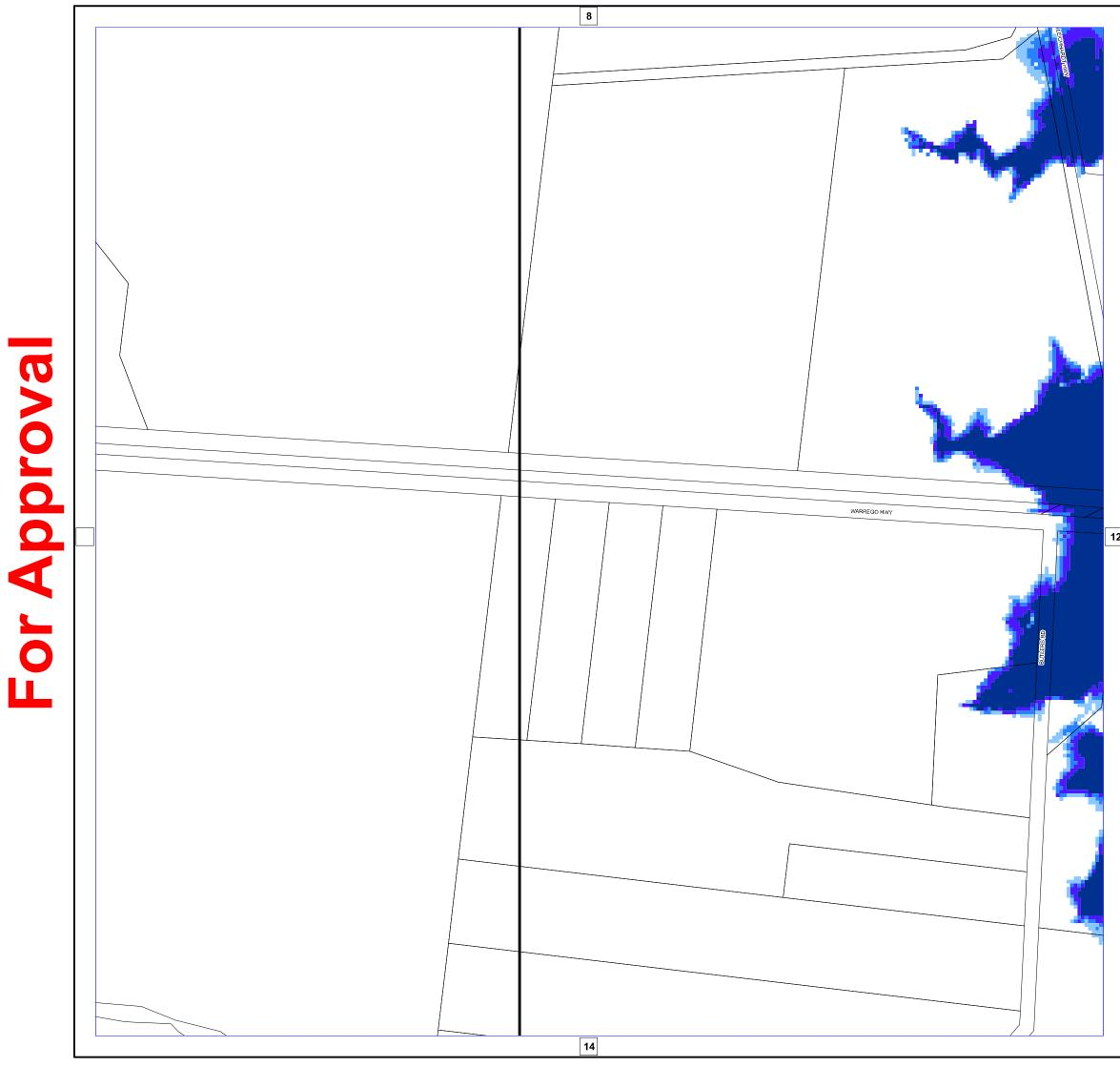
Despite Department of Natural Resources and Mines (DNRM)'s best efforts, DNRM makes no representations or warranties in relation to the Information, and, to the extent permitted by law, exclude or limit all warranties relating to correctness, accuracy, reliability, completeness or currency and all liability for any direct, indirect and consequential costs, losses, damages and expenses incurred in any way (including but not limited to that arising from negligence) in connection with any use of our reliance on the Information.

Copyright Western Downs Regional Council 2019

Date Generated: 30/04/2019

Revision 2.0 Geocentric Datum of Australia 1994 (GDA94)



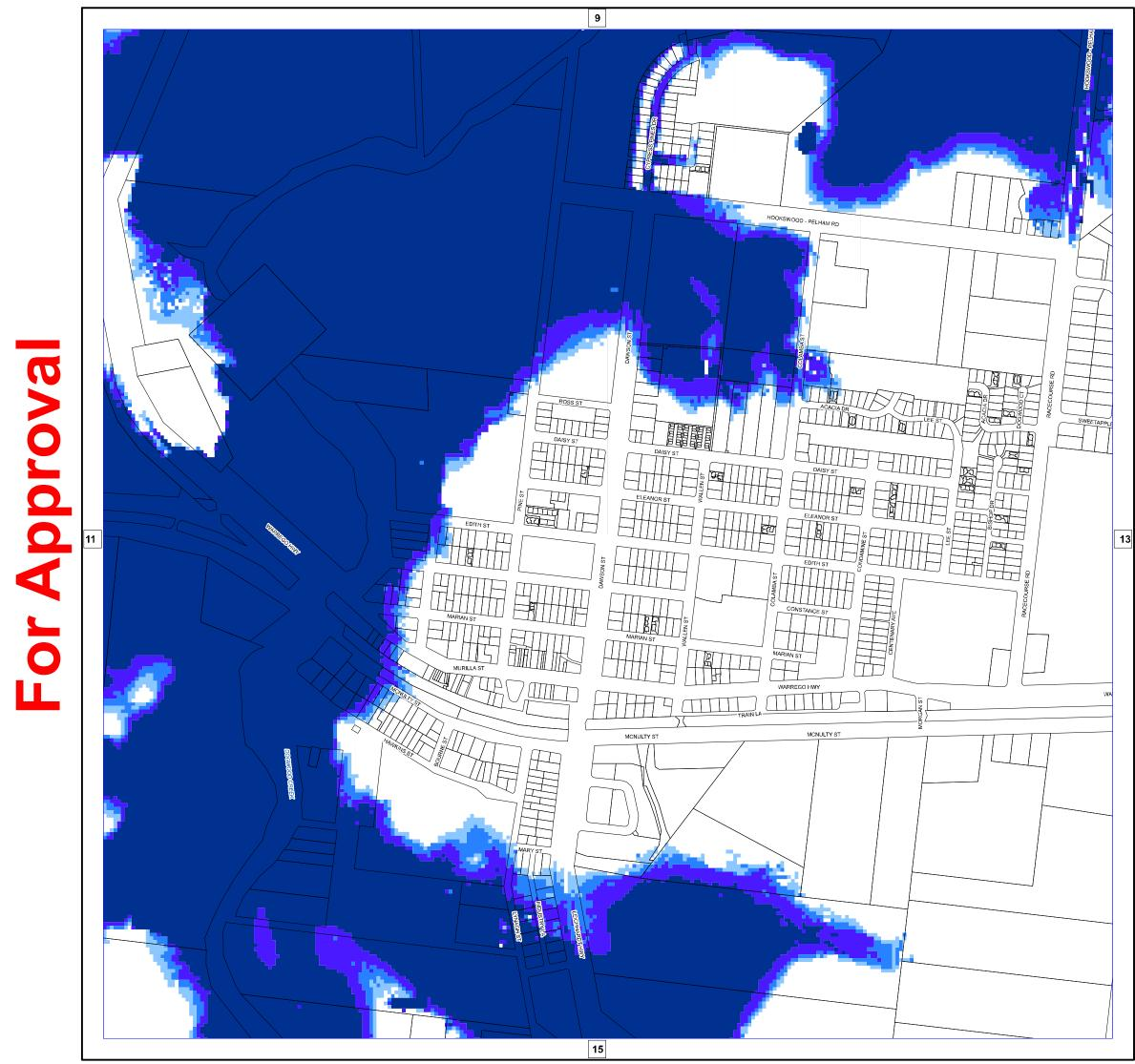




Planning Scheme

| | Flood Hazard Overlay Map (OM-004) |
|--|--|
| Legend | |
| Low Flood Hazard Area (1% AEP) | |
| Medium Flood Hazard Area (1% AEF) | P) |
| High Flood Hazard Area (1% AEP) |) |
| Extreme Flood Hazard Area (1% AF | EP) |
| | |
| Hazard Extents | |
| Potential Flood Hazard Areas | |
| Cadastre | |
| | |
| Council Boundary | |
| | |
| | |
| | |
| | |
| | |
| | |
| | |
| | |
| | |
| | |
| | |
| | |
| | |
| | |
| | |
| | |
| | |
| | |
| EP = Annual Exceedance Probability | D ecore II |
| Western Downs Regional (C) The State of Queen | sland |
| Western Downs Regional (C) The State of Queen Department of Natural Resources and | sland Mines (DNRM) [2019] |
| Western Downs Regional (C) The State of Queen Department of Natural Resources and DISCLAIMER: Users of the information recorded in this docume and risk associated with the use of the Information and should s | sland Mines (DNRM) [2019] nt (the Information) accept all responsibility |
| Western Downs Regional (C) The State of Queen Department of Natural Resources and DISCLAIMER: Users of the information recorded in this docume and risk associated with the use of the Information and should s relation to dealings with property. Despite Department of Natural Resources and Mines (DNRM)'s | sland Mines (DNRM) [2019] nt (the Information) accept all responsibility eek professional advice in best efforts, DNRM makes no |
| Western Downs Regional (C) The State of Queen Department of Natural Resources and DISCLAIMER: Users of the information recorded in this docume and risk associated with the use of the Information and should s relation to dealings with property. Despite Department of Natural Resources and Mines (DNRM)'s representations or warranties in relation to the Information, and, limit all warranties relating to correctness, accuracy, reliability, c | sland Mines (DNRM) [2019] nt (the Information) accept all responsibility eek professional advice in best efforts, DNRM makes no to the extent permitted by law, exclude or ompleteness or currency and all liability for |
| Western Downs Regional (C) The State of Queen Department of Natural Resources and DISCLAIMER: Users of the information recorded in this docume and risk associated with the use of the Information and should s relation to dealings with property. Despite Department of Natural Resources and Mines (DNRM)'s representations or warranties in relation to the Information, and, limit all warranties relating to correctness, accuracy, reliability, c any direct, indirect and consequential costs, losses, damages a but not limited to that arising from negligence) in connection with | sland Mines (DNRM) [2019] nt (the Information) accept all responsibilit eek professional advice in best efforts, DNRM makes no to the extent permitted by law, exclude or ompleteness or currency and all liability fon d expenses incurred in any way (including |
| Western Downs Regional (C) The State of Queen Department of Natural Resources and DISCLAIMER: Users of the information recorded in this docume and risk associated with the use of the Information and should s relation to dealings with property. Despite Department of Natural Resources and Mines (DNRM)'s representations or warranties in relation to the Information, and, limit all warranties relating to correctness, accuracy, reliability, c any direct, indirect and consequential costs, Iosses, damages a but not limited to that arising from negligence) in connection with the Information. | sland Mines (DNRM) [2019] nt (the Information) accept all responsibility eek professional advice in best efforts, DNRM makes no to the extent permitted by law, exclude or ompleteness or currency and all liability for d expenses incurred in any way (including |
| Western Downs Regional (C) The State of Queen Department of Natural Resources and DISCLAIMER: Users of the information recorded in this docume and risk associated with the use of the Information and should s relation to dealings with property. Despite Department of Natural Resources and Mines (DNRM)'s representations or warranties in relation to the Information, and, imit all warranties relating to correctness, accuracy, reliability, c any direct, indirect and consequential costs, losses, damages a but not limited to that arising from negligence) in connection with the Information. Dopyright Western Downs Regional Council 2019 Date Generated: 30/04/2019 Levision 2.0 | sland Mines (DNRM) [2019] nt (the Information) accept all responsibility eek professional advice in best efforts, DNRM makes no to the extent permitted by law, exclude or ompleteness or currency and all liability for d expenses incurred in any way (including |
| Western Downs Regional (C) The State of Queen Department of Natural Resources and DISCLAIMER: Users of the information recorded in this docume and risk associated with the use of the Information and should s relation to dealings with property. Despite Department of Natural Resources and Mines (DNRM)'s representations or warranties in relation to the Information, and, limit all warranties relating to correctness, accuracy, reliability, c any direct, indirect and consequential costs, losses, damages a but not limited to that arising from negligence) in connection with the Information. Copyright Western Downs Regional Council 2019 Vate Generated: 30/04/2019 Revision 2.0 Geocentric Datum of Australia 1994 (GDA94) | sland Mines (DNRM) [2019] nt (the Information) accept all responsibility eek professional advice in best efforts, DNRM makes no to the extent permitted by law, exclude or ompleteness or currency and all liability for d expenses incurred in any way (including |
| Western Downs Regional (C) The State of Queen Department of Natural Resources and DISCLAIMER: Users of the information recorded in this docume and risk associated with the use of the Information and should s relation to dealings with property. Despite Department of Natural Resources and Mines (DNRM)'s representations or warranties in relation to the Information, and, limit all warranties relating to correctness, accuracy, reliability, or any direct, indirect and consequential costs, losses, damages a but not limited to that arising from negligence) in connection with the Information. Sopyright Western Downs Regional Council 2019 bate Generated: 30/04/2019 tevision 2.0 Beocentric Datum of Australia 1994 (GDA94) Approx Scale @ A3: 1:10,000 | sland Mines (DNRM) [2019] nt (the Information) accept all responsibility eek professional advice in best efforts, DNRM makes no to the extent permitted by law, exclude or ompleteness or currency and all liability for nd expenses incurred in any way (including any use of our reliance on |
| Western Downs Regional (C) The State of Queen Department of Natural Resources and DISCLAIMER: Users of the information recorded in this docume and risk associated with the use of the Information and should s relation to dealings with property. Despite Department of Natural Resources and Mines (DNRM)'s representations or warranties in relation to the Information, and, limit all warranties relating to correctness, accuracy, reliability, c any direct, indirect and consequential costs, losses, damages a but not limited to that arising from negligence) in connection with the Information. Copyright Western Downs Regional Council 2019 Vate Generated: 30/04/2019 Revision 2.0 Geocentric Datum of Australia 1994 (GDA94) | sland Mines (DNRM) [2019] nt (the Information) accept all responsibilit eek professional advice in best efforts, DNRM makes no to the extent permitted by law, exclude or ompleteness or currency and all liability of nd expenses incurred in any way (including any use of our reliance on |
| Western Downs Regional (C) The State of Queen Department of Natural Resources and DISCLAIMER: Users of the information recorded in this docume and risk associated with the use of the Information and should s relation to dealings with property. Despite Department of Natural Resources and Mines (DNRM)'s representations or warranties in relation to the Information, and, limit all warranties relating to correctness, accuracy, reliability, or any direct, indirect and consequential costs, losses, damages a but not limited to that arising from negligence) in connection with the Information. Sopyright Western Downs Regional Council 2019 bate Generated: 30/04/2019 tevision 2.0 Beocentric Datum of Australia 1994 (GDA94) Approx Scale @ A3: 1:10,000 | sland Mines (DNRM) [2019] nt (the Information) accept all responsibilit eek professional advice in best efforts, DNRM makes no to the extent permitted by law, exclude or ompleteness or currency and all liability on d expenses incurred in any way (including any use of our reliance on |
| Western Downs Regional (C) The State of Queen Department of Natural Resources and DISCLAIMER: Users of the information recorded in this docume and risk associated with the use of the Information and should s relation to dealings with property. Despite Department of Natural Resources and Mines (DNRM)'s representations or warranties in relation to the Information, and, limit all warranties relating to correctness, accuracy, reliability, or any direct, indirect and consequential costs, losses, damages a but not limited to that arising from negligence) in connection with the Information. Sopyright Western Downs Regional Council 2019 Jate Generated: 30/04/2019 tevision 2.0 Beocentric Datum of Australia 1994 (GDA94) Approx Scale @ A3: 1:10,000 | sland Mines (DNRM) [2019] nt (the Information) accept all responsibilit eek professional advice in best efforts, DNRM makes no to the extent permitted by law, exclude or ompleteness or currency and all liability for nd expenses incurred in any way (includin any use of our reliance on 400 m |
| Western Downs Regional (C) The State of Queen Department of Natural Resources and DISCLAIMER: Users of the information recorded in this docume and risk associated with the use of the Information and should s relation to dealings with property. Despite Department of Natural Resources and Mines (DNRM)'s representations or warranties in relation to the Information, and, limit all warranties relating to correctness, accuracy, reliability, or any direct, indirect and consequential costs, losses, damages a but not limited to that arising from negligence) in connection with the Information. Sopyright Western Downs Regional Council 2019 bate Generated: 30/04/2019 tevision 2.0 Beocentric Datum of Australia 1994 (GDA94) Approx Scale @ A3: 1:10,000 | sland Mines (DNRM) [2019] nt (the Information) accept all responsibilit eek professional advice in best efforts, DNRM makes no to the extent permitted by law, exclude or ompleteness or currency and all liability on d expenses incurred in any way (including any use of our reliance on |
| Western Downs Regional (C) The State of Queen Department of Natural Resources and DISCLAIMER: Users of the information recorded in this docume and risk associated with the use of the Information and should s relation to dealings with property. Despite Department of Natural Resources and Mines (DNRM)'s representations or warranties in relation to the Information, and, imit all warranties relating to correctness, accuracy, relability, c any direct, indirect and consequential costs, losses, damages a but not limited to that arising from negligence) in connection with the Information. Sopyright Western Downs Regional Council 2019 Jate Generated: 30/04/2019 Revision 2.0 Beocentric Datum of Australia 1994 (GDA94) 200 200 | sland Mines (DNRM) [2019] nt (the Information) accept all responsibilit eek professional advice in best efforts, DNRM makes no to the extent permitted by law, exclude or ompleteness or currency and all liability on d expenses incurred in any way (including any use of our reliance on 400 m |
| Western Downs Regional (C) The State of Queen Department of Natural Resources and DISCLAIMER: Users of the information recorded in this docume and risk associated with the use of the Information and should s relation to dealings with property. Despite Department of Natural Resources and Mines (DNRM)'s representations or warranties in relation to the Information, and, limit all warranties relating to correctness, accuracy, reliability, or any direct, indirect and consequential costs, losses, damages a but not limited to that arising from negligence) in connection with the Information. Scopyright Western Downs Regional Council 2019 Date Generated: 30/04/2019 Tevision 2.0 Beocentric Datum of Australia 1994 (GDA94) Approx Scale @ A3: 1:10,000 200 200 73 -74,-75 | sland Mines (DNRM) [2019] nt (the Information) accept all responsibilit eek professional advice in best efforts, DNRM makes no to the extent permitted by law, exclude or ompleteness or currency and all liability on d expenses incurred in any way (including any use of our reliance on 400 m |
| Western Downs Regional (C) The State of Queen Department of Natural Resources and DISCLAIMER: Users of the information recorded in this docume and risk associated with the use of the Information and should s relation to dealings with property. Despite Department of Natural Resources and Mines (DNRM)'s representations or warranties in relation to the Information, and, initi all warranties relating to correctness, accuracy, reliability, c any direct, indirect and consequential costs, losses, damages a but not limited to that arising from negligence) in connection with the Information. Copyright Western Downs Regional Council 2019 Jate Generated: 30/04/2019 Levision 2.0 Seocentric Datum of Australia 1994 (GDA94) Approx Scale @ A3: 1:10,000 200 200 73 74 73 74 | sland Mines (DNRM) [2019] nt (the Information) accept all responsibilit eek professional advice in best efforts, DNRM makes no to the extent permitted by law, exclude or ompleteness or currency and all liability of nd expenses incurred in any way (including any use of our reliance on 400 m |
| Western Downs Regional (C) The State of Queen Department of Natural Resources and DISCLAIMER: Users of the information recorded in this docume and risk associated with the use of the Information and should s relation to dealings with property. Despite Department of Natural Resources and Mines (DNRM)'s representations or warranties in relation to the Information, and, limit all warranties relating to correctness, accuracy, reliability, or any direct, indirect and consequential costs, losses, damages a but not limited to that arising from negligence) in connection with the Information. Scopyright Western Downs Regional Council 2019 Date Generated: 30/04/2019 Revision 2.0 Approx Scale @ A3: 1:10,000 200 200 73 -74,-775 If the state of the sta | sland Mines (DNRM) [2019] nt (the Information) accept all responsibilit eek professional advice in best efforts, DNRM makes no to the extent permitted by law, exclude or completeness or currency and all liability fo nd expenses incurred in any way (including any use of our reliance on 400 m |
| Western Downs Regional (C) The State of Queen Department of Natural Resources and DISCLAIMER: Users of the information recorded in this docume and risk associated with the use of the Information and should s relation to dealings with property. Despite Department of Natural Resources and Mines (DNRM)'s representations or warranties in relation to the Information, and, limit all warranties relating to correctness, accuracy, reliability, or any direct, indirect and consequential costs, losses, damages a but not limited to that arising from negligence) in connection with the Information. Scopyright Western Downs Regional Council 2019 Date Generated: 30/04/2019 Revision 2.0 Approx Scale @ A3: 1:10,000 200 200 73 -74,-775 If the state of the sta | sland Mines (DNRM) [2019] nt (the Information) accept all responsibilit sek professional advice in best efforts. DNRM makes no to the extent permitted by law, exclude or ompleteness or currency and all liability for nd expenses incurred in any way (including any use of our reliance on 400 m 76 80 83 84 84 |
| Western Downs Regional (C) The State of Queen Department of Natural Resources and DISCLAIMER: Users of the information recorded in this docume and risk associated with the use of the Information and should s relation to dealings with property. Despite Department of Natural Resources and Mines (DNRM)'s representations or warranties in relation to the Information, and, limit all warranties relating to correctness, accuracy, reliability, c any direct, indirect and consequential costs, losses, damages a but not limited to that arising from negligence) in connection with the Information. Ropyright Western Downs Regional Council 2019 Jate Generate: 30/04/2019 Revision 2.0 Beocentric Datum of Australia 1994 (GDA94) Approx Scale @ A3: 1:10,000 200 200 73 74 77 78 79 81 82 # | sland Mines (DNRM) [2019] nt (the Information) accept all responsibilit teek professional advice in best efforts, DNRM makes no to the extent permitted by law, exclude or completeness or currency and all liability for de expenses incurred in any way (including any use of our reliance on 400 m |
| Western Downs Regional (C) The State of Queen Department of Natural Resources and DISCLAIMER: Users of the information recorded in this docume and risk associated with the use of the Information and should s relation to dealings with property. Despite Department of Natural Resources and Mines (DNRM)'s representations or warranties in relation to the Information, and, limit all warranties relating to correctness, accuracy, reliability, c any direct, indirect and consequential costs, losses, damages a but not limited to that arising from negligence) in connection with the Information. Ropyright Western Downs Regional Council 2019 Jate Generate: 30/04/2019 Revision 2.0 Beocentric Datum of Australia 1994 (GDA94) Approx Scale @ A3: 1:10,000 200 200 73 74 77 78 79 81 82 # | sland Mines (DNRM) [2019] nt (the Information) accept all responsibility leek professional advice in best efforts. DNRM makes no to the extent permitted by law, exclude or completeness or currency and all liability for nd expenses incurred in any way (including any use of our reliance on 400 m 76 80 83 84 84 |
| Western Downs Regional (C) The State of Queen Department of Natural Resources and DISCLAIMER: Users of the information recorded in this docume and risk associated with the use of the Information and should s relation to dealings with property. Despite Department of Natural Resources and Mines (DNRM)'s representations or warranties in relation to the Information, and, imit all warranties relating to correctness, accuracy, reliability, c any direct, indirect and consequential costs, losses, damages a but not limited to that arising from negligence) in connection with the Information. Dopyright Western Downs Regional Council 2019 Date Generated: 30/04/2019 Levision 2.0 Beocentric Datum of Australia 1994 (GDA94) Approx Scale @ A3: 1:10,000 200 73, -74, -775, 79 81, 0 81, 0 | sland Mines (DNRM) [2019] nt (the Information) accept all responsibility leek professional advice in best efforts, DNRM makes no to the extent permitted by law, exclude or ompleteness or currency and all liability for nd expenses incurred in any way (including any use of our reliance on 400 m 76 80 83 84 84 84 84 84 84 84 84 84 84 |
| Western Downs Regional (C) The State of Queen Department of Natural Resources and DISCLAIMER: Users of the information recorded in this docume and risk associated with the use of the Information and should s relation to dealings with property. Despite Department of Natural Resources and Mines (DNRM)'s representations or warranties in relation to the Information, and, imit all warranties relating to correctness, accuracy, reliability, c any direct, indirect and consequential costs, losses, damages a but not limited to that arising from negligence) in connection with the Information. Dopyright Western Downs Regional Council 2019 Date Generated: 30/04/2019 Levision 2.0 Beocentric Datum of Australia 1994 (GDA94) Approx Scale @ A3: 1:10,000 200 73, -74, -775, 79 81, 0 81, 0 | sland Mines (DNRM) [2019] nt (the Information) accept all responsibilit sek professional advice in best efforts, DNRM makes no to the extent permitted by law, exclude or ompleteness or currency and all liability fo nd expenses incurred in any way (including any use of our reliance on 400 m |

OM-004.11



L

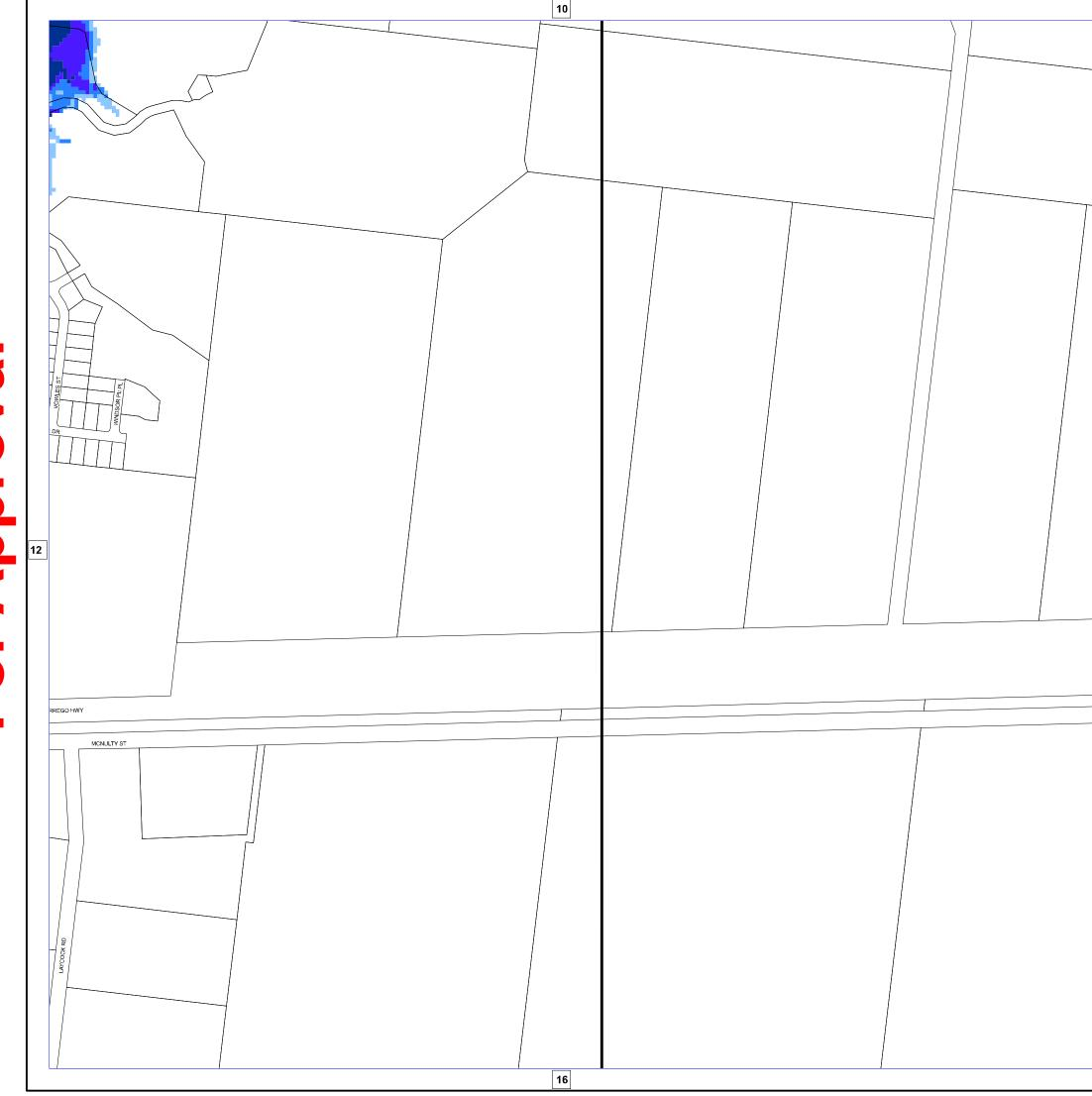


Western Downs **Regional Council**

Planning Scheme

Flood Hazard Overlay Map (OM-004)

Legend Low Flood Hazard Area (1% AEP) Medium Flood Hazard Area (1% AEP) High Flood Hazard Area (1% AEP) Extreme Flood Hazard Area (1% AEP) Hazard Extents Potential Flood Hazard Areas Cadastre Council Boundary AEP = Annual Exceedance Probability Western Downs Regional Council (C) The State of Queensland Department of Natural Resources and Mines (DNRM) [2019] DISCLAIMER: Users of the information recorded in this document (the Information) accept all responsibility and risk associated with the use of the Information and should seek professional advice in relation to dealings with property. Despite Department of Natural Resources and Mines (DNRM)'s best efforts, DNRM makes no representations or warranties in relation to the Information, and, to the extent permitted by law, exclude or limit all warranties relating to correctness, accuracy, reliability, completeness or currency and all illability for any direct, indirect and consequential costs, losses, damages and expenses incurred in any way (including but not limited to that arising from negligence) in connection with any use of our reliance on the Information. Copyright Western Downs Regional Council 2019 Date Generated: 30/04/2019 Revision 2.0 Geocentric Datum of Australia 1994 (GDA94) Approx Scale @ A3: 1:10,000 200 400 m 200 73 **75** 76 80 79 78 -77 ⊞ **82** 83 81 آ 84 86 85 • 87 88 90 89 ****/91



Approval 12 20

WESTERN DOWNS REGIONAL

Western Downs **Regional Council**

Planning Scheme

Flood Hazard Overlay Map (OM-004)

| Leg | er | ۱d |
|-----|----|----|
| | | |


Low Flood Hazard Area (1% AEP) Medium Flood Hazard Area (1% AEP) High Flood Hazard Area (1% AEP) Extreme Flood Hazard Area (1% AEP) Hazard Extents



Potential Flood Hazard Areas

Cadastre

Council Boundary



Western Downs Regional Council (C) The State of Queensland

Department of Natural Resources and Mines (DNRM) [2019]

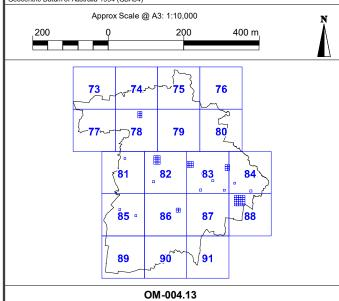
DISCLAIMER: Users of the information recorded in this document (the Information) accept all responsibility and risk associated with the use of the Information and should seek professional advice in relation to dealings with property.

Despite Department of Natural Resources and Mines (DNRM)'s best efforts, DNRM makes no representations or warranties in relation to the Information, and, to the extent permitted by law, exclude or limit all warranties relating to correctness, accuracy, reliability, completeness or currency and all liability for any direct, indirect and consequential costs, losses, damages and expenses incurred in any way (including but not limited to that arising from negligence) in connection with any use of our reliance on the Information.

Copyright Western Downs Regional Council 2019

Date Generated: 30/04/2019

Revision 2.0 Geocentric Datum of Australia 1994 (GDA94)







Planning Scheme

Flood Hazard Overlay Map (OM-004)



Low Flood Hazard Area (1% AEP) Medium Flood Hazard Area (1% AEP) High Flood Hazard Area (1% AEP) Extreme Flood Hazard Area (1% AEP)

Hazard Extents

Potential Flood Hazard Areas

Cadastre

Council Boundary



AEP = Annual Exceedance Probability

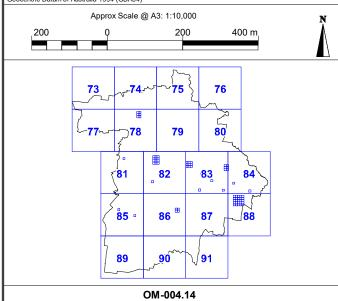
Western Downs Regional Council (C) The State of Queensland

Department of Natural Resources and Mines (DNRM) [2019]

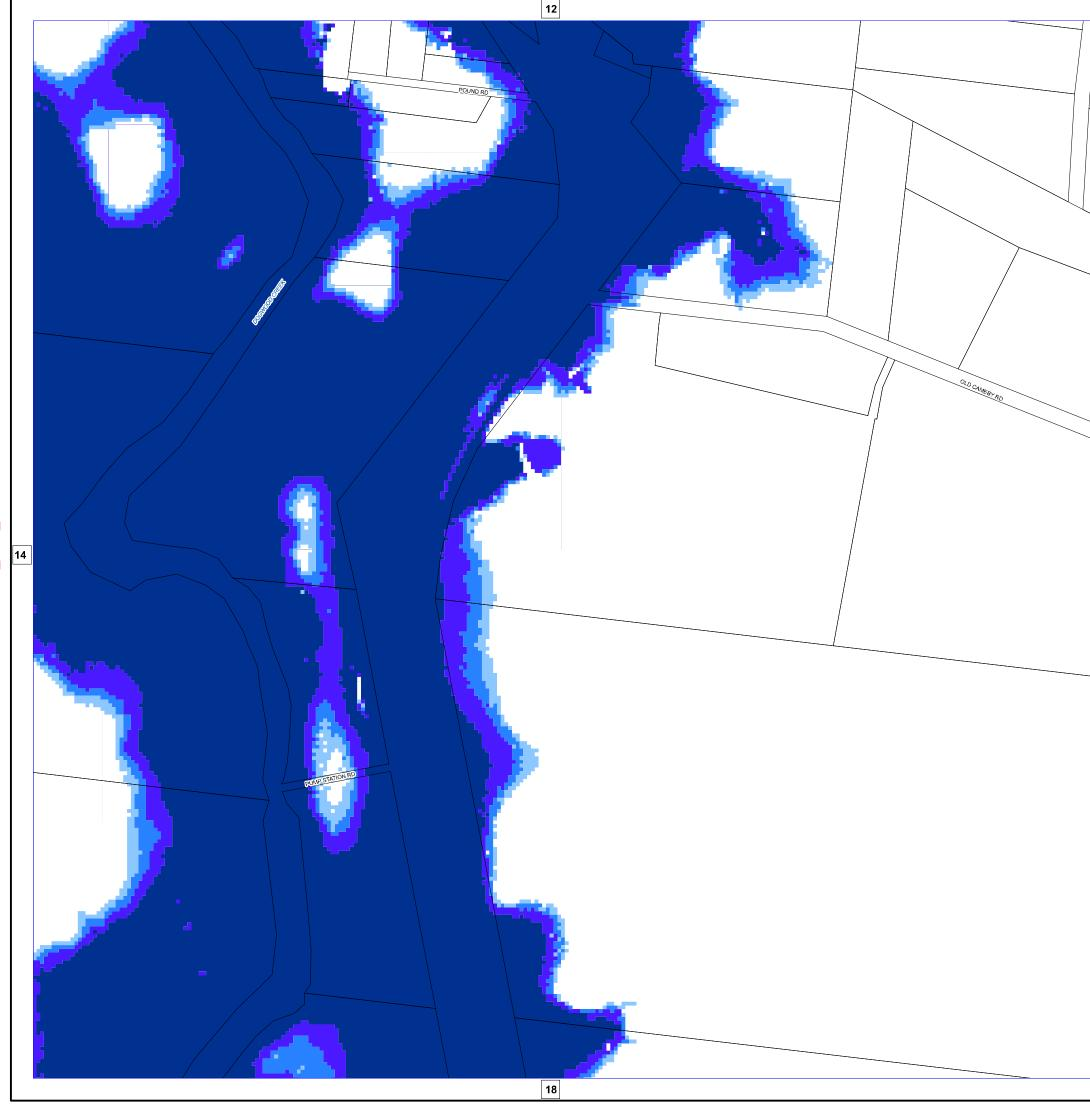
DISCLAIMER: Users of the information recorded in this document (the Information) accept all responsibility and risk associated with the use of the Information and should seek professional advice in relation to dealings with property.

Despite Department of Natural Resources and Mines (DNRM)'s best efforts, DNRM makes no representations or warranties in relation to the Information, and, to the extent permitted by law, exclude or limit all warranties relating to correctness, accuracy, reliability, completeness or currency and all liability for any direct, indirect and consequential costs, losses, damages and expenses incurred in any way (including but not limited to that arising from negligence) in connection with any use of our reliance on the Information.

Copyright Western Downs Regional Council 2019



For Approval



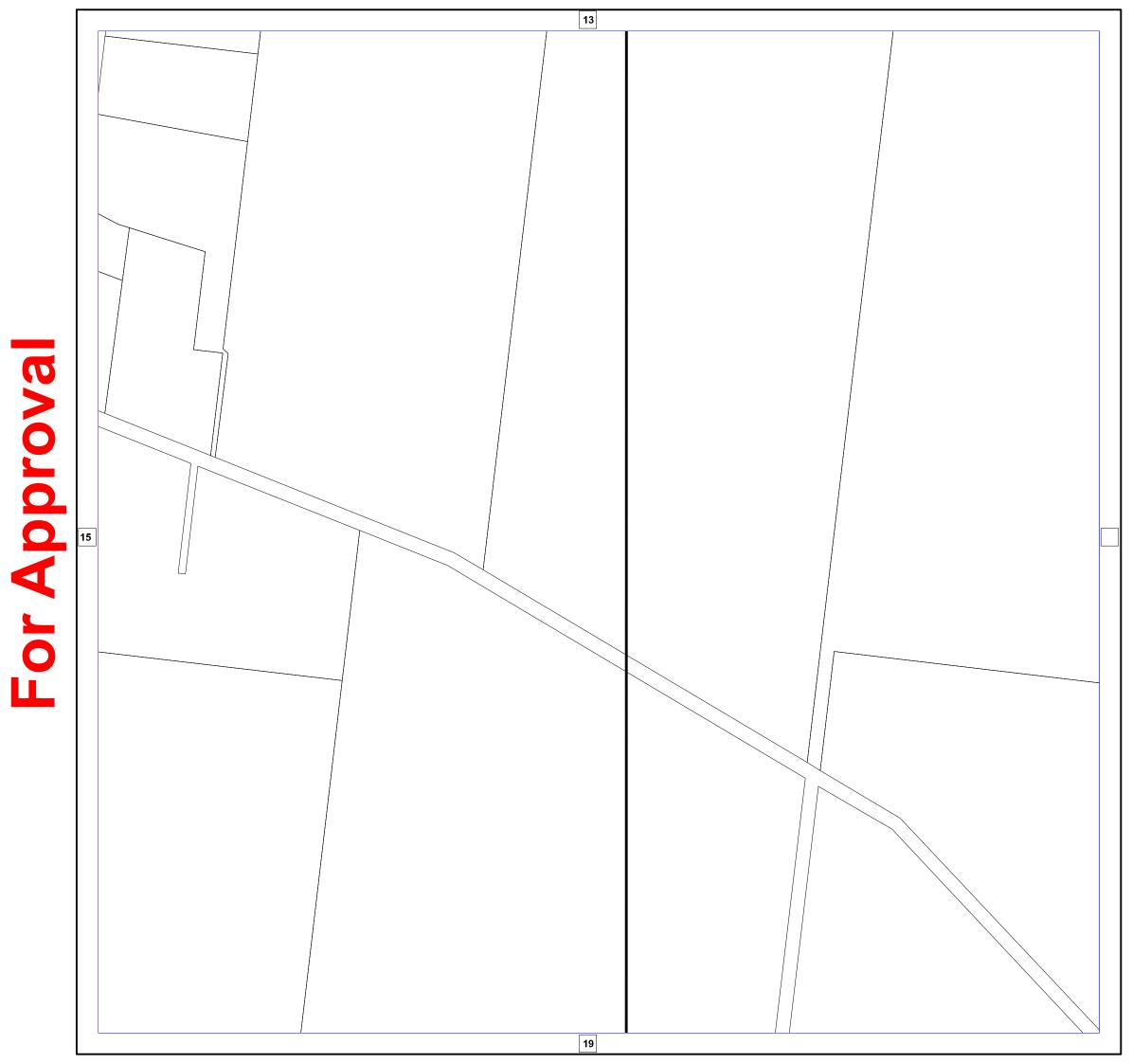


Western Downs Regional Council

Planning Scheme

Flood Hazard Overlay Map (OM-004) Legend Low Flood Hazard Area (1% AEP) Medium Flood Hazard Area (1% AEP) High Flood Hazard Area (1% AEP) Extreme Flood Hazard Area (1% AEP) Hazard Extents Potential Flood Hazard Areas Cadastre Council Boundary 16 AEP = Annual Exceedance Probability Western Downs Regional Council (C) The State of Queensland Department of Natural Resources and Mines (DNRM) [2019] DISCLAIMER: Users of the information recorded in this document (the Information) accept all responsibility and risk associated with the use of the Information and should seek professional advice in relation to dealings with property. Despite Department of Natural Resources and Mines (DNRM)'s best efforts, DNRM makes no representations or warranties in relation to the Information, and, to the extent permitted by law, exclude or limit all warranties relating to correctness, accuracy, reliability, completeness or currency and all liability for any direct, indirect and consequential costs, losses, damages and expenses incurred in any way (including but not limited to that arising from negligence) in connection with any use of our reliance on the Information. Copyright Western Downs Regional Council 2019 Date Generated: 30/04/2019 Revision 2.0 Geocentric Datum of Australia 1994 (GDA94) Approx Scale @ A3: 1:10,000 200 400 m 200 0 73 76 80 79 78 -77 ⊞ **82** 83 **18** 84 86 85 • 87 90 89 ****/91

OM-004.15



Western Downs **Regional Council**

Planning Scheme

Flood Hazard Overlay Map (OM-004)

| Leg | er | ۱d |
|-----|----|----|
| | | |

Low Flood Hazard Area (1% AEP) Medium Flood Hazard Area (1% AEP) High Flood Hazard Area (1% AEP) Extreme Flood Hazard Area (1% AEP) Hazard Extents



Potential Flood Hazard Areas

Cadastre

Council Boundary

AEP = Annual Exceedance Probability

Western Downs Regional Council (C) The State of Queensland

Department of Natural Resources and Mines (DNRM) [2019]

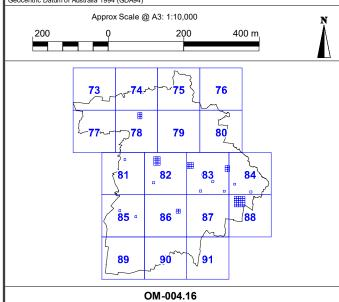
DISCLAIMER: Users of the information recorded in this document (the Information) accept all responsibility and risk associated with the use of the Information and should seek professional advice in relation to dealings with property.

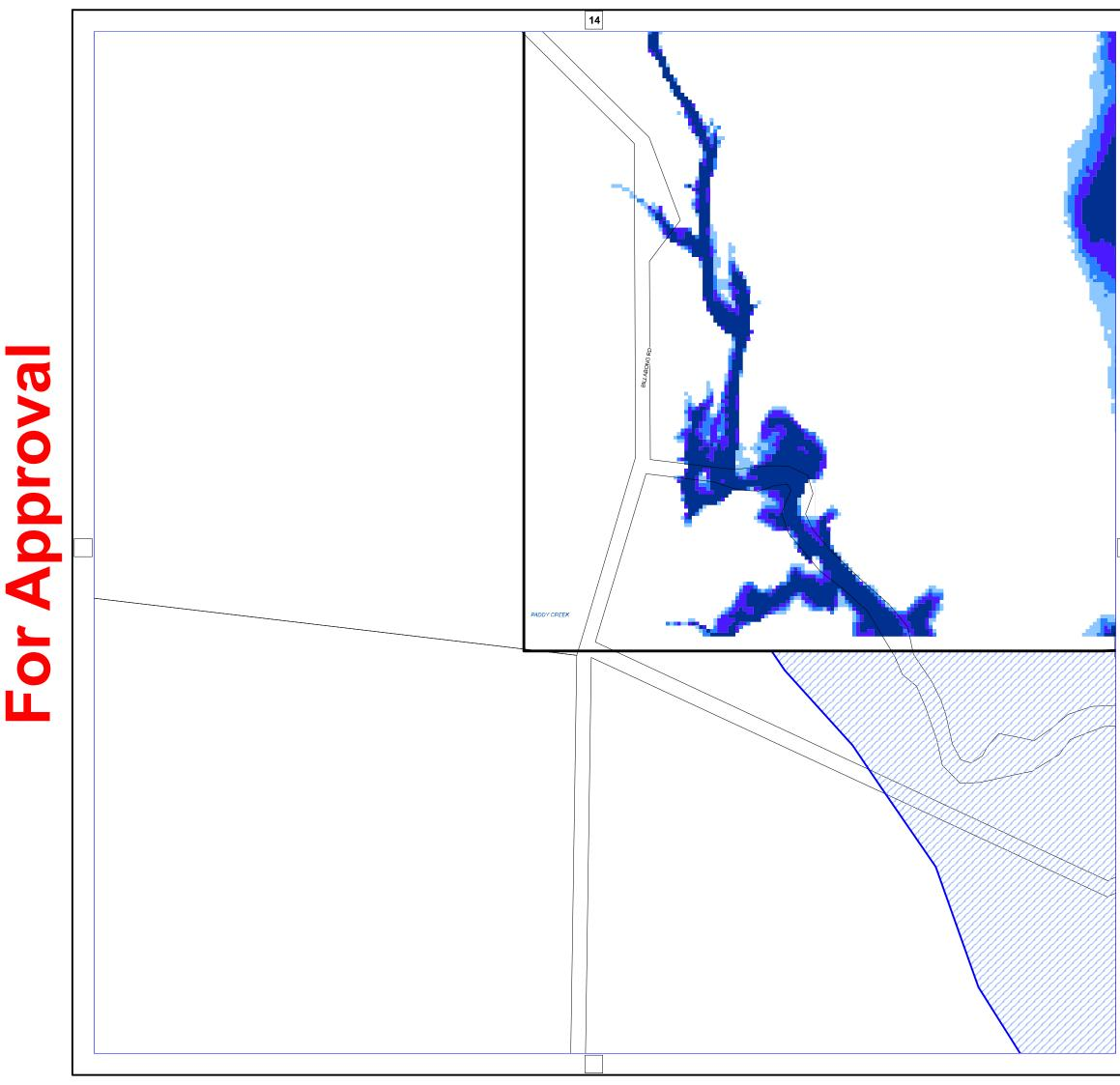
Despite Department of Natural Resources and Mines (DNRM)'s best efforts, DNRM makes no representations or warranties in relation to the Information, and, to the extent permitted by law, exclude or limit all warranties relating to correctness, accuracy, reliability, completeness or currency and all liability for any direct, indirect and consequential costs, losses, damages and expenses incurred in any way (including but not limited to that arising from negligence) in connection with any use of our reliance on the Information.

Copyright Western Downs Regional Council 2019

Date Generated: 30/04/2019

Revision 2.0 Geocentric Datum of Australia 1994 (GDA94)







Planning Scheme

Flood Hazard Overlay Map (OM-004)



Low Flood Hazard Area (1% AEP) Medium Flood Hazard Area (1% AEP) High Flood Hazard Area (1% AEP) Extreme Flood Hazard Area (1% AEP)



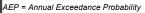
Hazard Extents

Potential Flood Hazard Areas

Cadastre

Council Boundary





Western Downs Regional Council (C) The State of Queensland

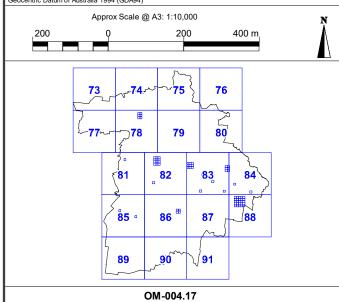
Department of Natural Resources and Mines (DNRM) [2019]

DISCLAIMER: Users of the information recorded in this document (the Information) accept all responsibility and risk associated with the use of the Information and should seek professional advice in relation to dealings with property.

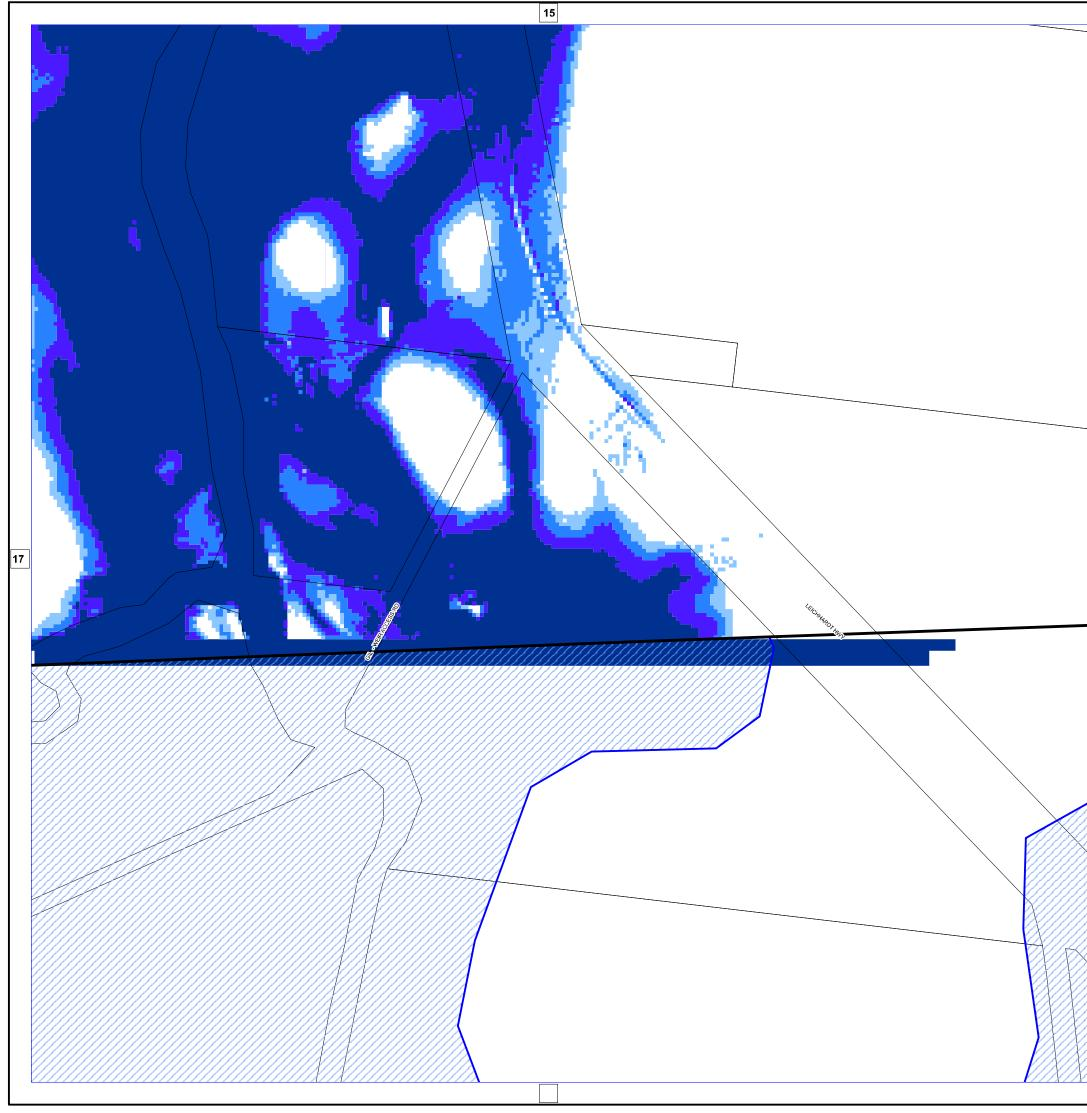
Despite Department of Natural Resources and Mines (DNRM)'s best efforts, DNRM makes no representations or warranties in relation to the Information, and, to the extent permitted by law, exclude or limit all warranties relating to correctness, accuracy, reliability, completeness or currency and all flability for any direct, indirect and consequential costs, losses, damages and expenses incurred in any way (including but not limited to that arising from negligence) in connection with any use of our reliance on the Information.

Copyright Western Downs Regional Council 2019 Date Generated: 30/04/2019

Revision 2.0 Geocentric Datum of Australia 1994 (GDA94)



For Approval





Western Downs Regional Council

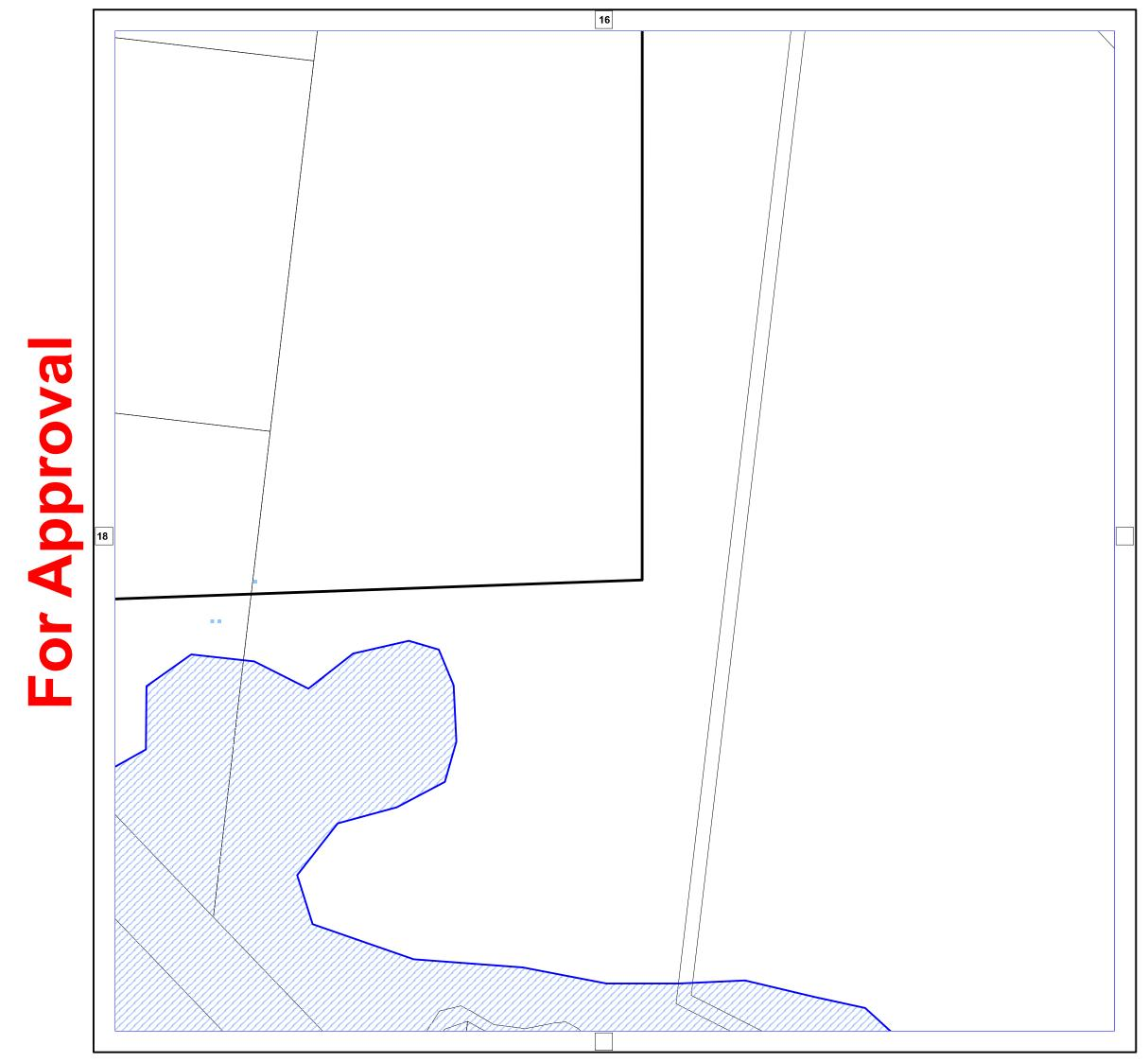
| VVE3TERIN DUVVINS COUNCIL | Planning Scheme |
|--|---|
| | Flood Hazard Overlay Map (OM-004) |
| Legend | |
| Low Flood Hazard Area (1% AEP) | |
| Medium Flood Hazard Area (1% AE | P) |
| High Flood Hazard Area (1% AEP) | |
| Extreme Flood Hazard Area (1% AE | P) |
| Hazard Extents | |
| Potential Flood Hazard Areas | |
| | |
| Cadastre | |
| Council Boundary | |
| | |
| | |
| | |
| | |
| | |
| | |
| | |
| | |
| | |
| | |
| | |
| | |
| | |
| | |
| | |
| | |
| AEP = Annual Exceedance Probability | |
| Western Downs Regional (C) The State of Queens | |
| Department of Natural Resources and M | Mines (DNRM) [2019] |
| DISCLAIMER: Users of the information recorded in this documer and risk associated with the use of the Information and should se | nt (the Information) accept all responsibility ek professional advice in |
| relation to dealings with property. Despite Department of Natural Resources and Mines (DNRM)'s to | pest efforts, DNRM makes no |
| representations or warranties in relation to the Information, and, limit all warranties relating to correctness, accuracy, reliability, co | to the extent permitted by law, exclude or ompleteness or currency and all liability for |
| any direct, indirect and consequential costs, losses, damages an but not limited to that arising from negligence) in connection with the left arresting. | nd expenses incurred in any way (including any use of our reliance on |
| the Information. Copyright Western Downs Regional Council 2019 | |
| Date Generated: 30/04/2019 Revision 2.0 | |
| Geocentric Datum of Australia 1994 (GDA94) | |
| Approx Scale @ A3: 1:10,000 .200 0 200 | 400 m |
| | |
| | |
| 73 -74-75 | 76 |
| | |
| | ~ |
| | |
| 77~78 79 | 80 |
| | |
| | B3 [■] 84 √ |
| | |
| | B3 [■] 84 |

OM-004.18

90

∖/91

89



Western Downs Regional Council

Planning Scheme

Flood Hazard Overlay Map (OM-004)

| L | Ðg | e | nc |
|---|----|---|----|
| | | | |

Low Flood Hazard Area (1% AEP) Medium Flood Hazard Area (1% AEP) High Flood Hazard Area (1% AEP) Extreme Flood Hazard Area (1% AEP)




Hazard Extents

Potential Flood Hazard Areas

Cadastre

Council Boundary



Western Downs Regional Council (C) The State of Queensland

Department of Natural Resources and Mines (DNRM) [2019]

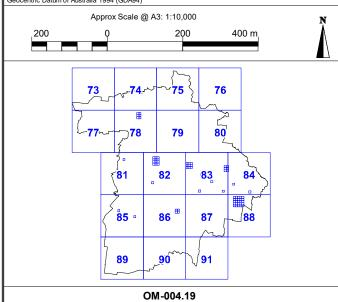
DISCLAIMER: Users of the information recorded in this document (the Information) accept all responsibility and risk associated with the use of the Information and should seek professional advice in relation to dealings with property.

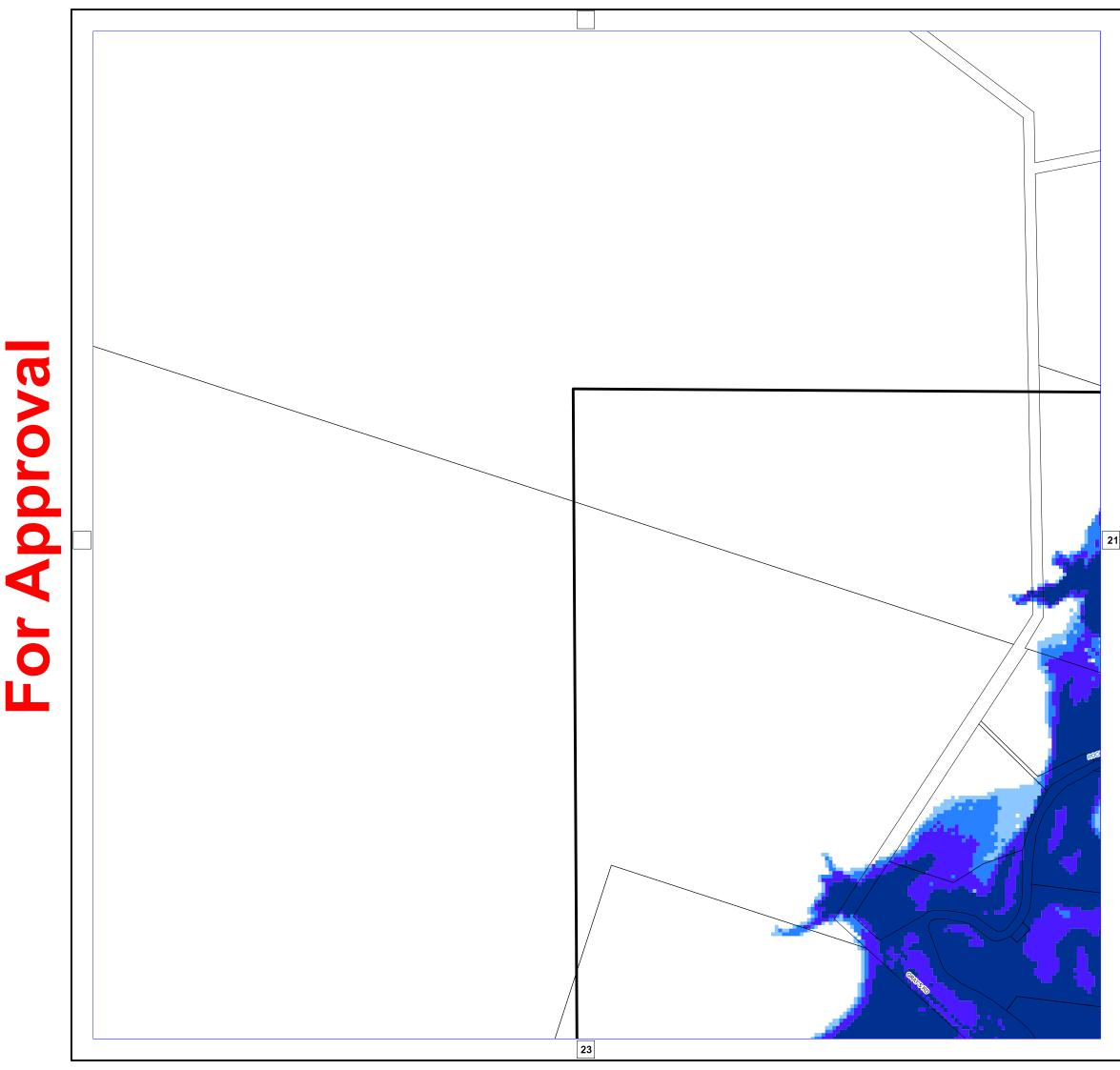
Despite Department of Natural Resources and Mines (DNRM)'s best efforts, DNRM makes no representations or warranties in relation to the Information, and, to the extent permitted by law, exclude or limit all warranties relating to correctness, accuracy, reliability, completeness or currency and all liability for any direct, indirect and consequential costs, losses, damages and expenses incurred in any way (including but not limited to that arising from negligence) in connection with any use of our reliance on the Information.

Copyright Western Downs Regional Council 2019

Date Generated: 30/04/2019

Revision 2.0 Geocentric Datum of Australia 1994 (GDA94)



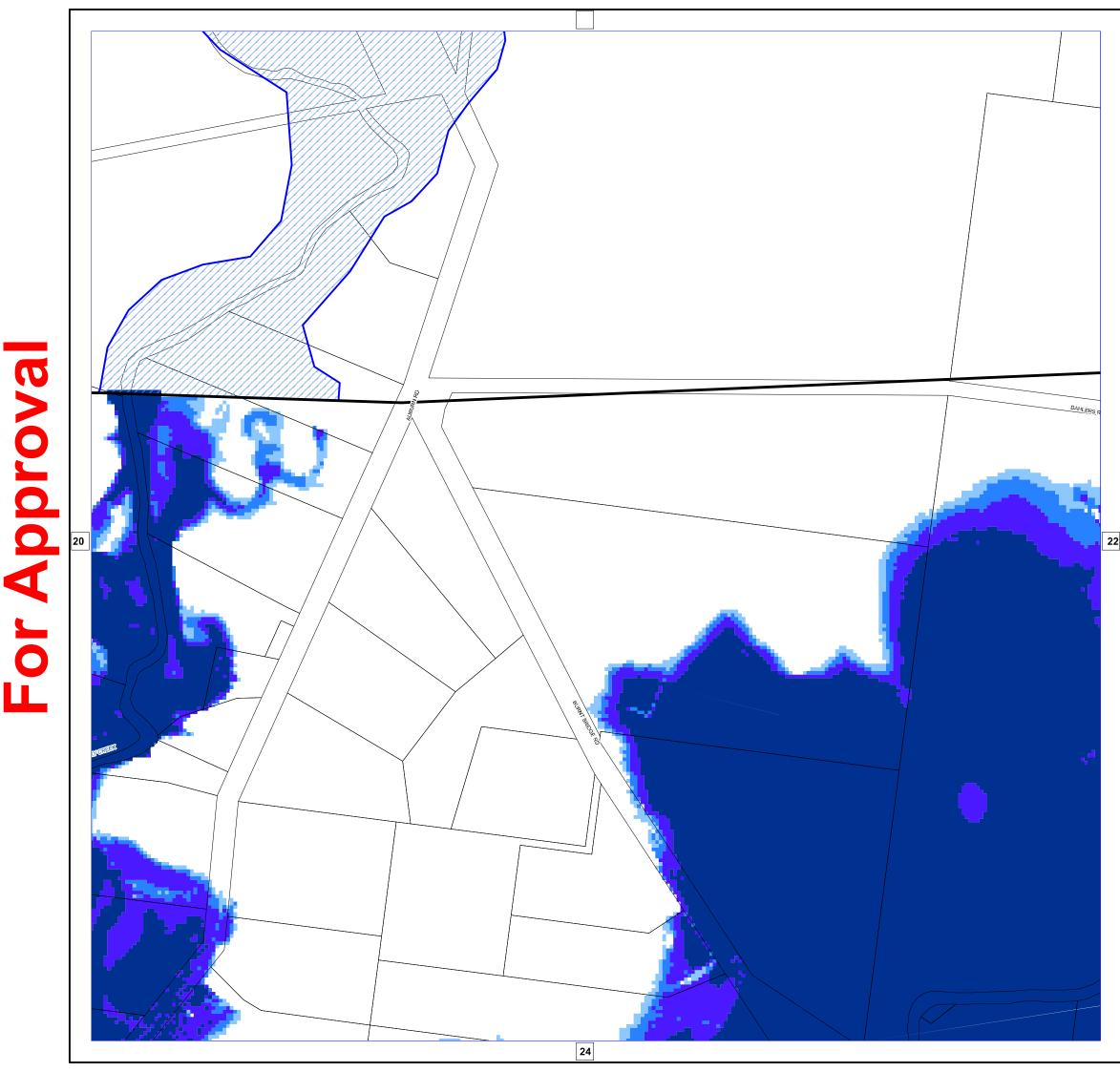




Planning Scheme

Flood Hazard Overlay Map (OM-004)

Legend Low Flood Hazard Area (1% AEP) Medium Flood Hazard Area (1% AEP) High Flood Hazard Area (1% AEP) Extreme Flood Hazard Area (1% AEP) Hazard Extents Potential Flood Hazard Areas Cadastre Council Boundary AEP = Annual Exceedance Probability Western Downs Regional Council (C) The State of Queensland Department of Natural Resources and Mines (DNRM) [2019] DISCLAIMER: Users of the information recorded in this document (the Information) accept all responsibility and risk associated with the use of the Information and should seek professional advice in relation to dealings with property. Despite Department of Natural Resources and Mines (DNRM)'s best efforts, DNRM makes no representations or warranties in relation to the Information, and, to the extent permitted by law, exclude or limit all warranties relating to correctness, accuracy, reliability, completeness or currency and all if lability for any direct, indirect and consequential costs, losses, damages and expenses incurred in any way (including but not limited to that arising from negligence) in connection with any use of our reliance on the Information. Copyright Western Downs Regional Council 2019 Date Generated: 30/04/2019 Revision 2.0 Geocentric Datum of Australia 1994 (GDA94) Approx Scale @ A3: 1:10,000 200 400 m 200 0 73 75 76 80 79 -**77**m 78 **82** 83 84 **18** 86 85 • 87 88 90 89 **\/91**

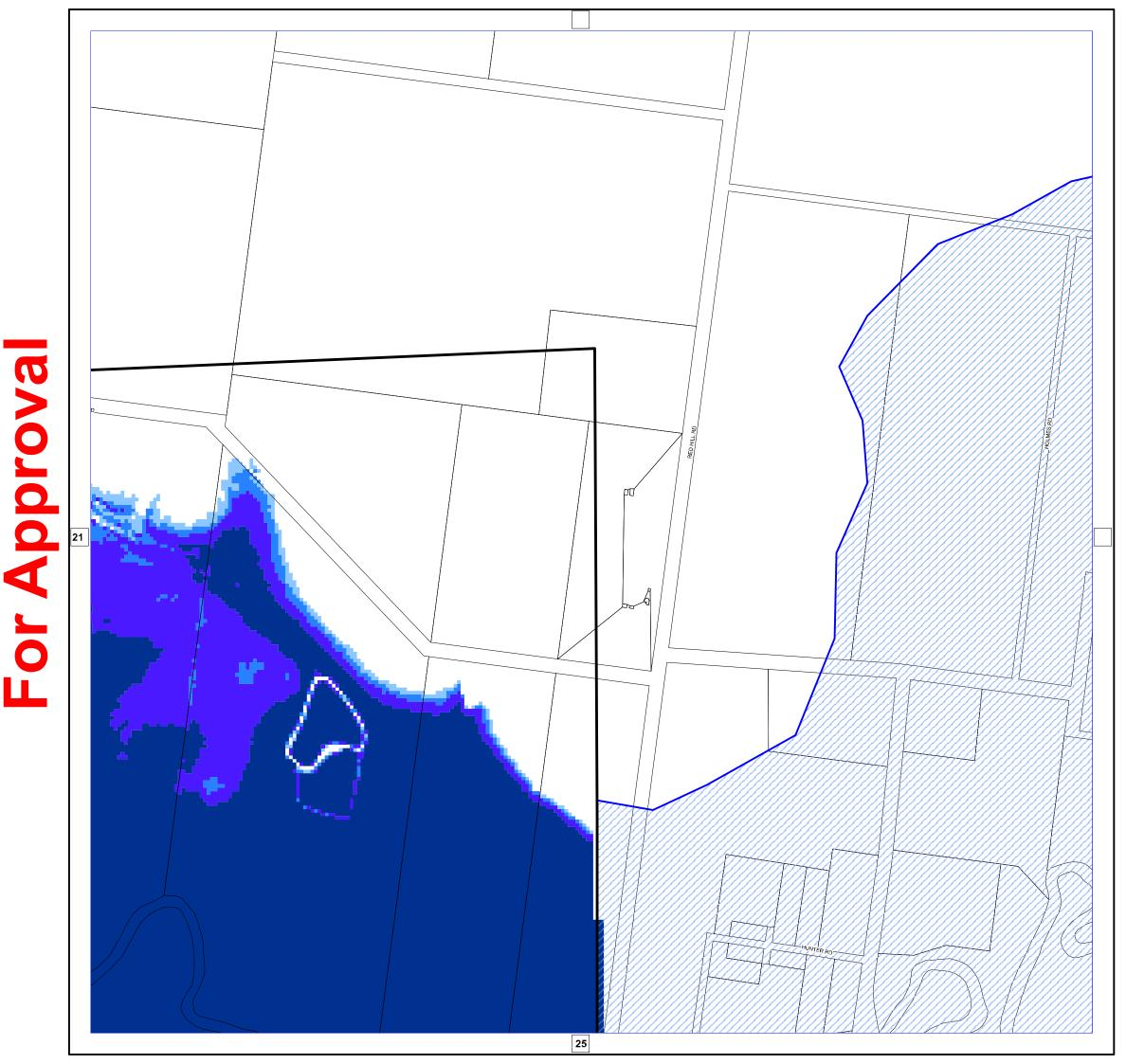




Planning Scheme

Flood Hazard Overlay Map (OM-004)

Legend Low Flood Hazard Area (1% AEP) Medium Flood Hazard Area (1% AEP) High Flood Hazard Area (1% AEP) Extreme Flood Hazard Area (1% AEP) Hazard Extents Potential Flood Hazard Areas Cadastre Council Boundary AEP = Annual Exceedance Probability Western Downs Regional Council (C) The State of Queensland Department of Natural Resources and Mines (DNRM) [2019] DISCLAIMER: Users of the information recorded in this document (the Information) accept all responsibility and risk associated with the use of the Information and should seek professional advice in relation to dealings with property. Despite Department of Natural Resources and Mines (DNRM)'s best efforts, DNRM makes no representations or warranties in relation to the Information, and, to the extent permitted by law, exclude or limit all warranties relating to correctness, accuracy, reliability, completeness or currency and all flability for any direct, indirect and consequential costs, losses, damages and expenses incurred in any way (including but not limited to that arising from negligence) in connection with any use of our reliance on the Information. Copyright Western Downs Regional Council 2019 Date Generated: 30/04/2019 Revision 2.0 Geocentric Datum of Australia 1994 (GDA94) Approx Scale @ A3: 1:10,000 200 400 m 200 0 73 **′75** 76 80 79 -**7**7m 78 Ħ **82** 83 84 **18 86** [⊞] 85 • 87 88 90 89 **\/91**



Western Downs **Regional Council**

Planning Scheme

Flood Hazard Overlay Map (OM-004)

| Leg | er | ۱d |
|-----|----|----|
| | | |

Low Flood Hazard Area (1% AEP) Medium Flood Hazard Area (1% AEP) High Flood Hazard Area (1% AEP) Extreme Flood Hazard Area (1% AEP) Hazard Extents



Potential Flood Hazard Areas

Cadastre

Council Boundary

AEP = Annual Exceedance Probability

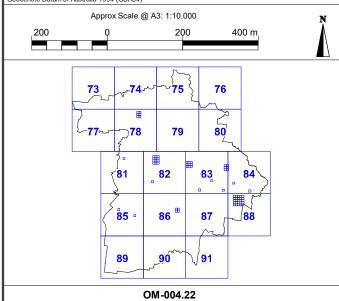
Western Downs Regional Council (C) The State of Queensland

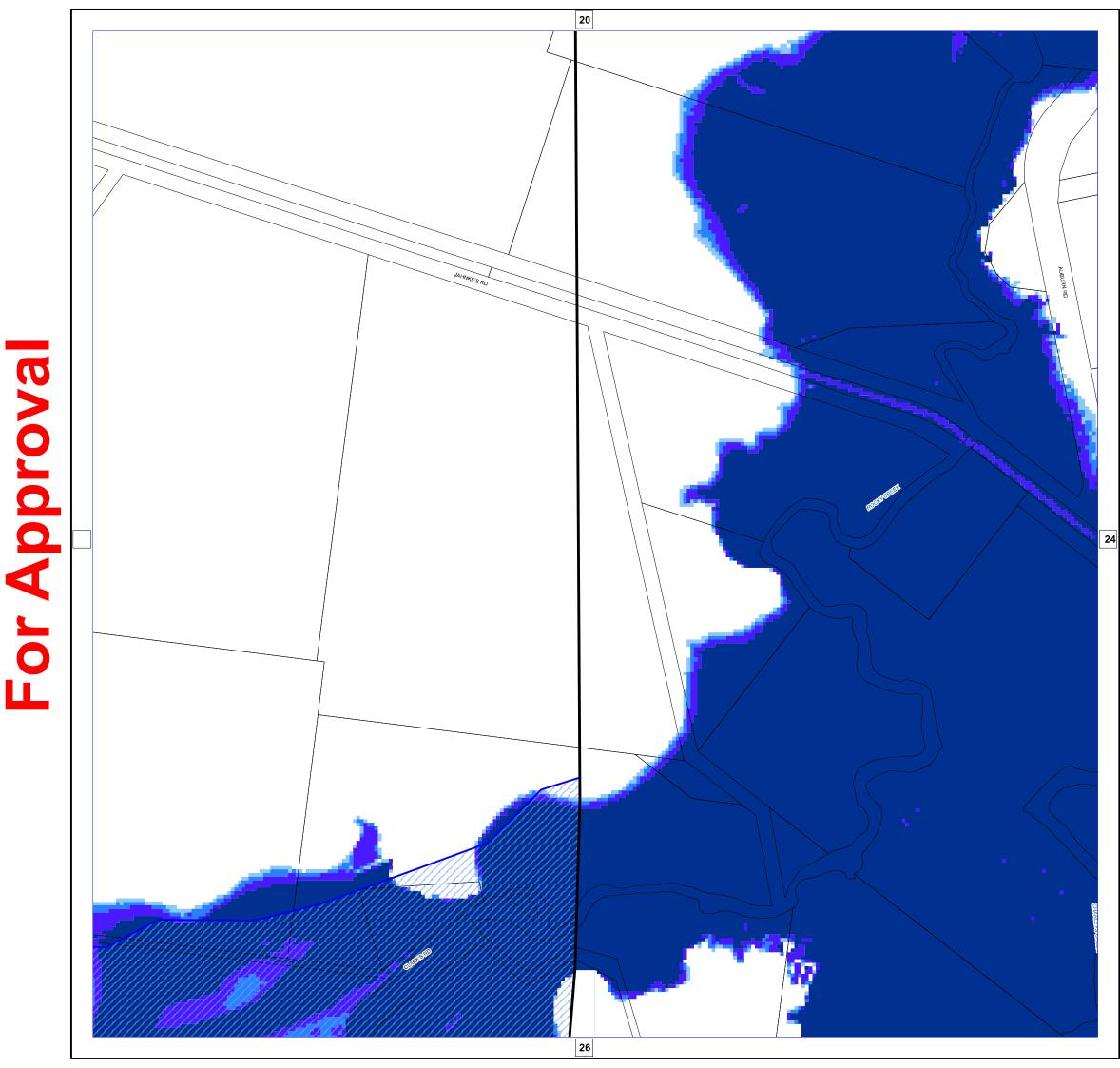
Department of Natural Resources and Mines (DNRM) [2019]

DISCLAIMER: Users of the information recorded in this document (the Information) accept all responsibility and risk associated with the use of the Information and should seek professional advice in relation to dealings with property.

Despite Department of Natural Resources and Mines (DNRM)'s best efforts, DNRM makes no representations or warranties in relation to the Information, and, to the extent permitted by law, exclude or limit all warranties relating to correctness, accuracy, reliability, completeness or currency and all liability for any direct, indirect and consequential costs, losses, damages and expenses incurred in any way (including but not limited to that arising from negligence) in connection with any use of our reliance on the Information.

Copyright Western Downs Regional Council 2019





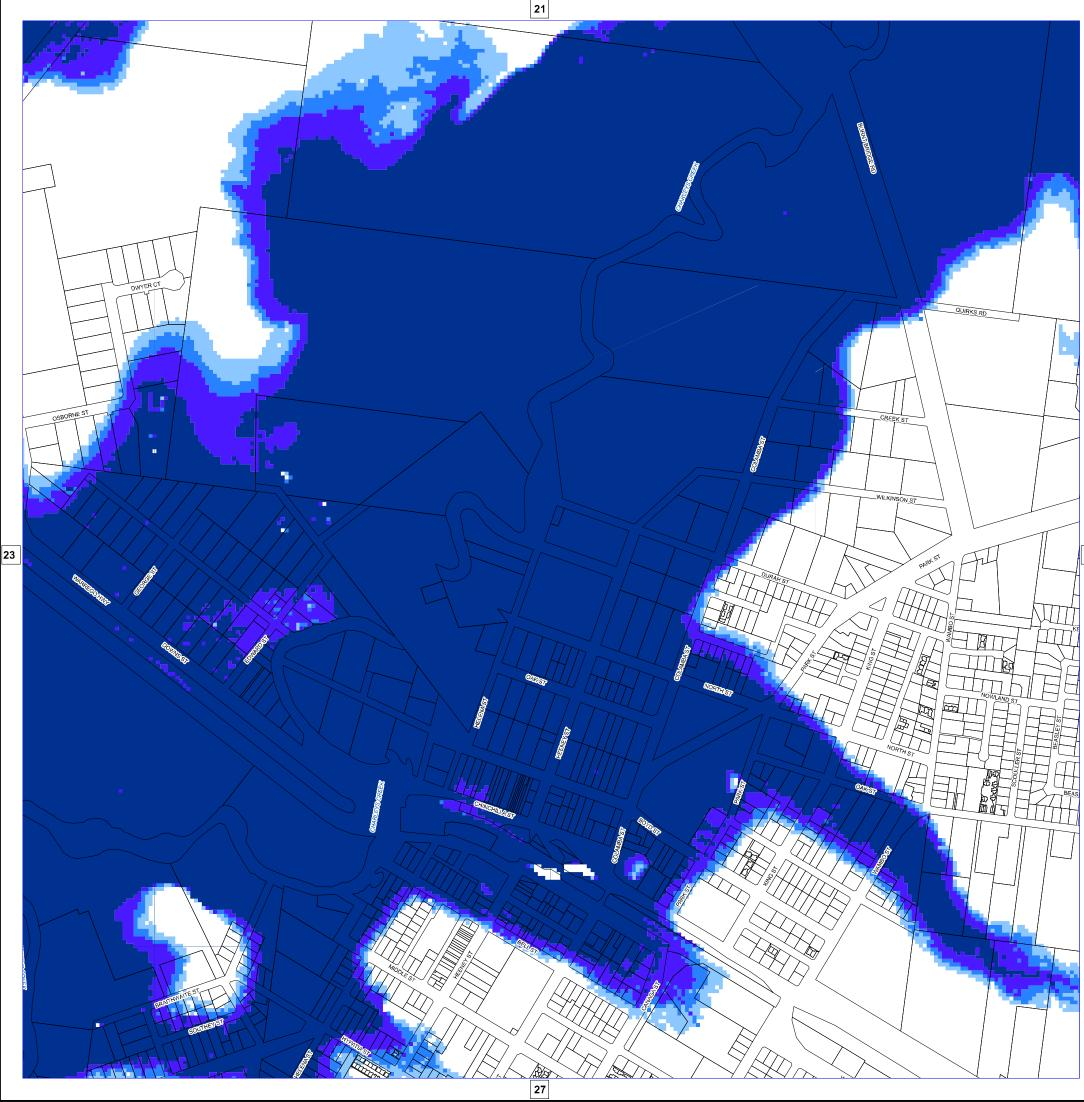


Planning Scheme

Flood Hazard Overlay Map (OM-004)

Legend Low Flood Hazard Area (1% AEP) Medium Flood Hazard Area (1% AEP) High Flood Hazard Area (1% AEP) Extreme Flood Hazard Area (1% AEP) Hazard Extents Potential Flood Hazard Areas Cadastre Council Boundary AEP = Annual Exceedance Probability Western Downs Regional Council (C) The State of Queensland Department of Natural Resources and Mines (DNRM) [2019] DISCLAIMER: Users of the information recorded in this document (the Information) accept all responsibility and risk associated with the use of the Information and should seek professional advice in relation to dealings with property. Despite Department of Natural Resources and Mines (DNRM)'s best efforts, DNRM makes no representations or warranties in relation to the Information, and, to the extent permitted by law, exclude or limit all warranties relating to correctness, accuracy, reliability, completeness or currency and all liability for any direct, indirect and consequential costs, losses, damages and expenses incurred in any way (including but not limited to that arising from negligence) in connection with any use of our reliance on the Information. Copyright Western Downs Regional Council 2019 Date Generated: 30/04/2019 Revision 2.0 Geocentric Datum of Australia 1994 (GDA94) Approx Scale @ A3: 1:10,000 400 m 200 200 0 73 76 80 79 78 -77 ⊞ **82** 83 **18** 86 85 • 87 90 89 ****/91







Planning Scheme

Flood Hazard Overlay Map (OM-004)



Low Flood Hazard Area (1% AEP) Medium Flood Hazard Area (1% AEP) High Flood Hazard Area (1% AEP) Extreme Flood Hazard Area (1% AEP)



Hazard Extents

Potential Flood Hazard Areas

Cadastre

Council Boundary



AEP = Annual Exceedance Probability

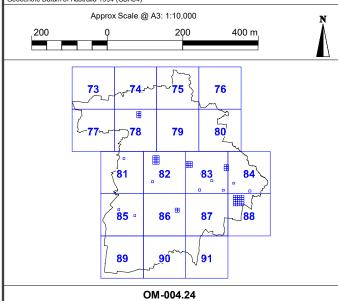
Western Downs Regional Council (C) The State of Queensland

Department of Natural Resources and Mines (DNRM) [2019]

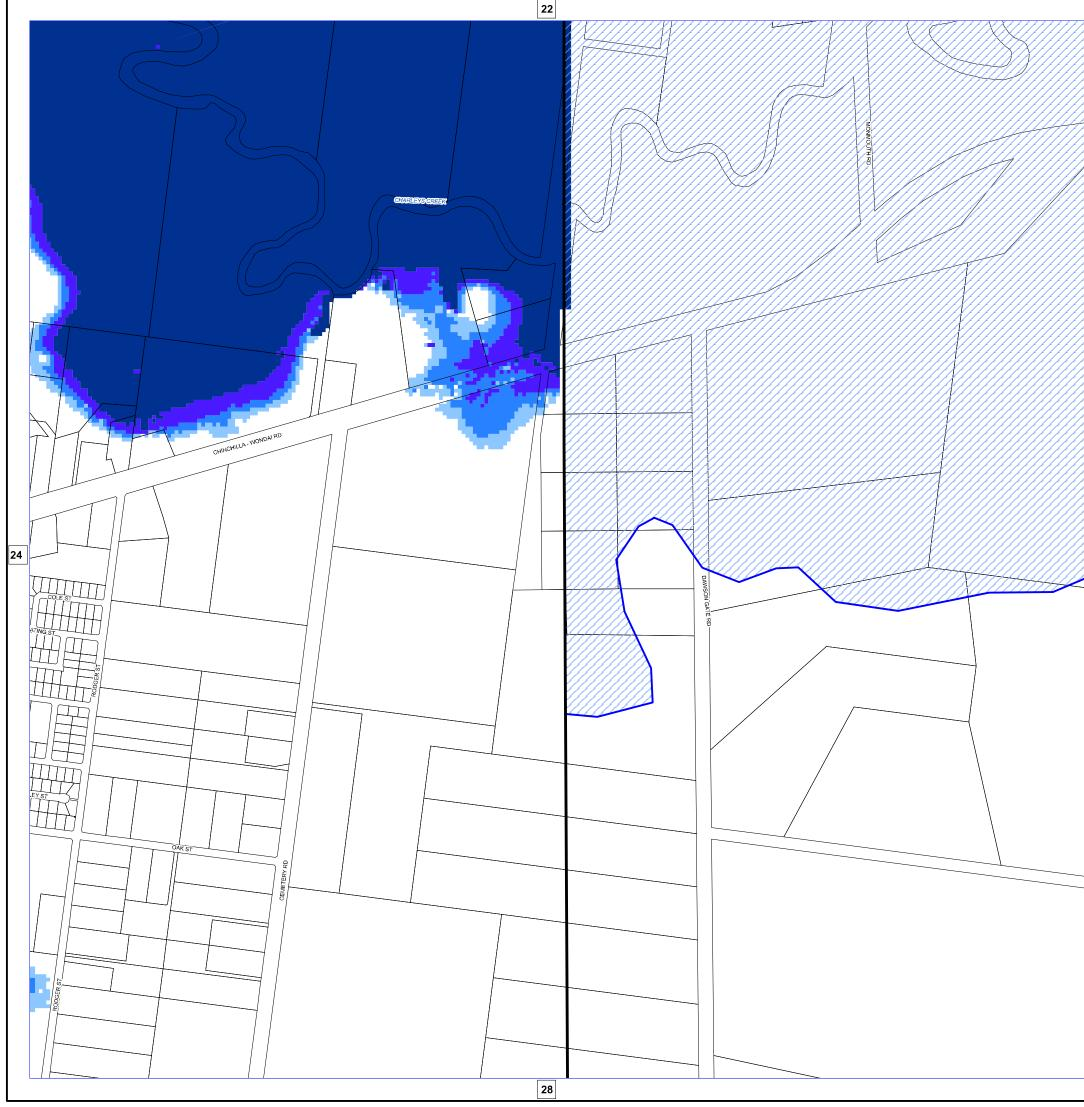
DISCLAIMER: Users of the information recorded in this document (the Information) accept all responsibility and risk associated with the use of the Information and should seek professional advice in relation to dealings with property.

Despite Department of Natural Resources and Mines (DNRM)'s best efforts, DNRM makes no representations or warranties in relation to the Information, and, to the extent permitted by law, exclude or limit all warranties relating to correctness, accuracy, reliability, completeness or currency and all liability for any direct, indirect and consequential costs, losses, damages and expenses incurred in any way (including but not limited to that arising from negligence) in connection with any use of our reliance on the Information.

Copyright Western Downs Regional Council 2019







Western Downs **Regional Council**

Planning Scheme

Flood Hazard Overlay Map (OM-004)

| Leg | er | ۱d |
|-----|----|----|
| | | |

Low Flood Hazard Area (1% AEP) Medium Flood Hazard Area (1% AEP) High Flood Hazard Area (1% AEP) Extreme Flood Hazard Area (1% AEP) Hazard Extents



Potential Flood Hazard Areas

Cadastre

Council Boundary

AEP = Annual Exceedance Probability

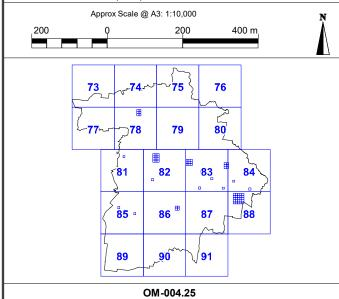
Western Downs Regional Council (C) The State of Queensland

Department of Natural Resources and Mines (DNRM) [2019]

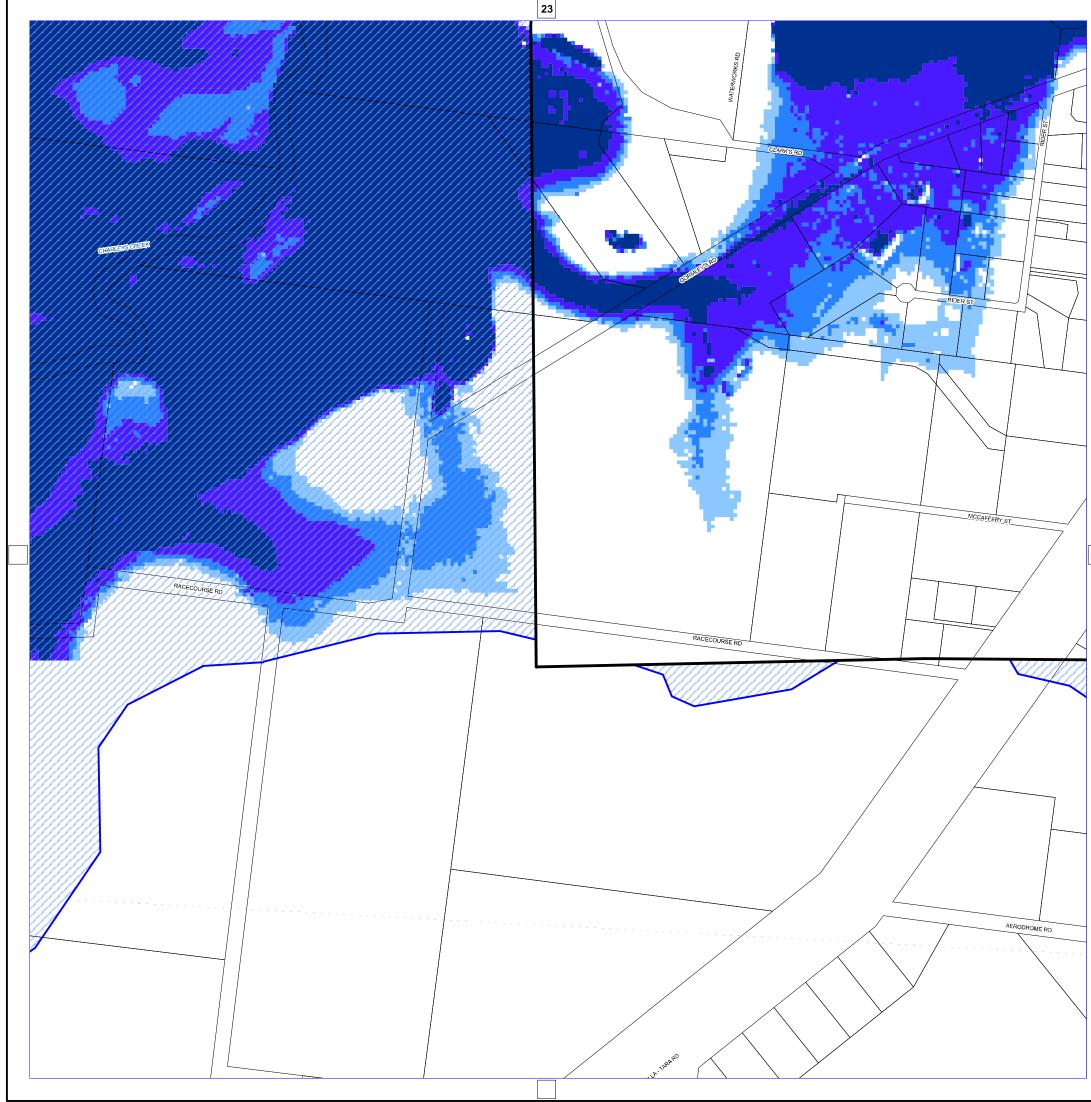
DISCLAIMER: Users of the information recorded in this document (the Information) accept all responsibility and risk associated with the use of the Information and should seek professional advice in relation to dealings with property.

Despite Department of Natural Resources and Mines (DNRM)'s best efforts, DNRM makes no representations or warranties in relation to the Information, and, to the extent permitted by law, exclude or limit all warranties relating to correctness, accuracy, reliability, completeness or currency and all liability for any direct, indirect and consequential costs, losses, damages and expenses incurred in any way (including but not limited to that arising from negligence) in connection with any use of our reliance on the Information.

Copyright Western Downs Regional Council 2019



or Approva



WESTERN DOWNS REGIONAL

Western Downs **Regional Council**

Planning Scheme

Flood Hazard Overlay Map (OM-004)



Low Flood Hazard Area (1% AEP) Medium Flood Hazard Area (1% AEP) High Flood Hazard Area (1% AEP) Extreme Flood Hazard Area (1% AEP)



Hazard Extents

Potential Flood Hazard Areas

Cadastre

Council Boundary



AEP = Annual Exceedance Probability

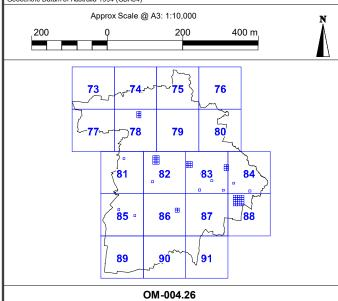
Western Downs Regional Council (C) The State of Queensland

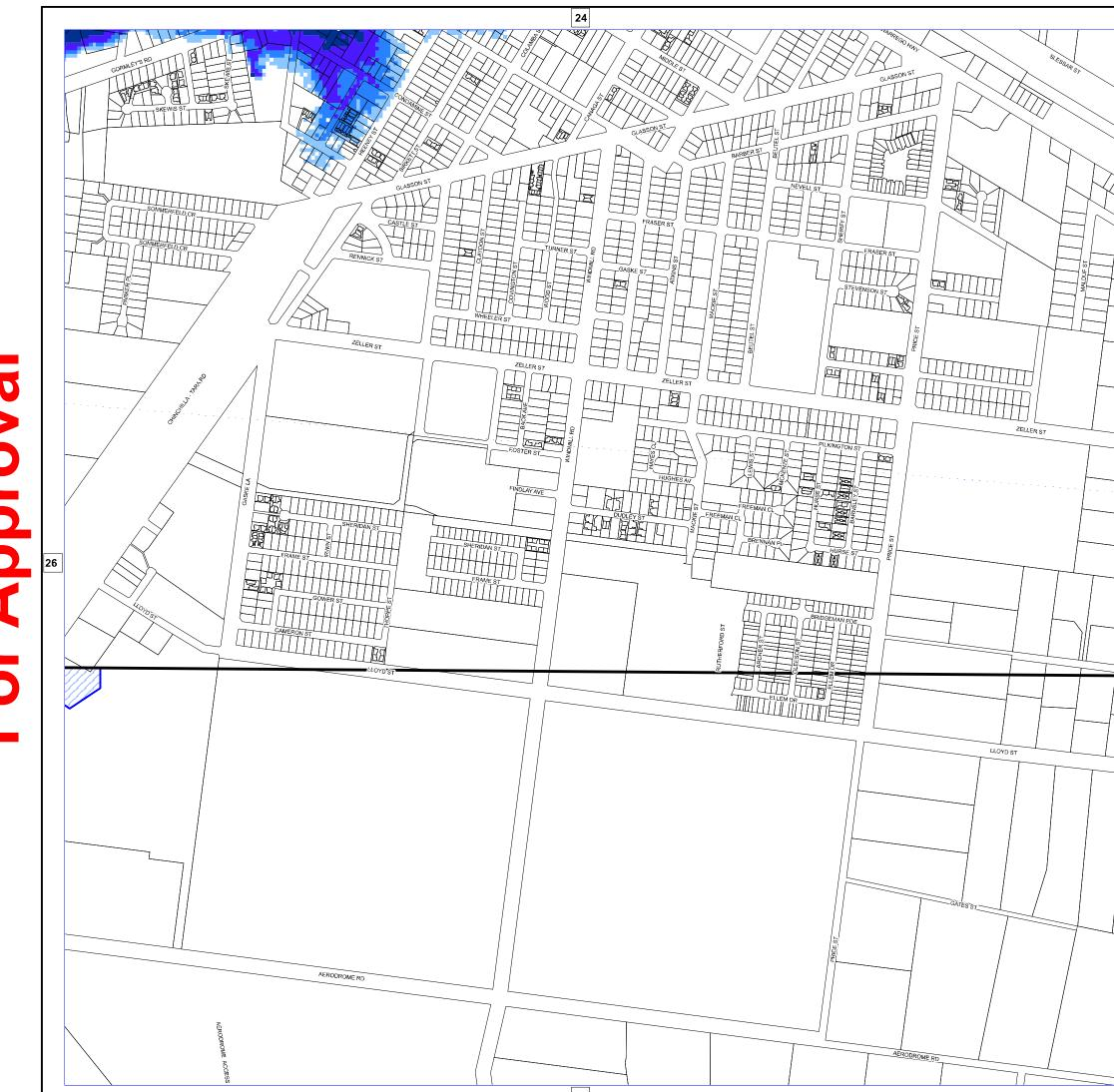
Department of Natural Resources and Mines (DNRM) [2019]

DISCLAIMER: Users of the information recorded in this document (the Information) accept all responsibility and risk associated with the use of the Information and should seek professional advice in relation to dealings with property.

Despite Department of Natural Resources and Mines (DNRM)'s best efforts, DNRM makes no representations or warranties in relation to the Information, and, to the extent permitted by law, exclude or limit all warranties relating to correctness, accuracy, reliability, completeness or currency and all liability for any direct, indirect and consequential costs, losses, damages and expenses incurred in any way (including but not limited to that arising from negligence) in connection with any use of our reliance on the Information.

Copyright Western Downs Regional Council 2019





Approva

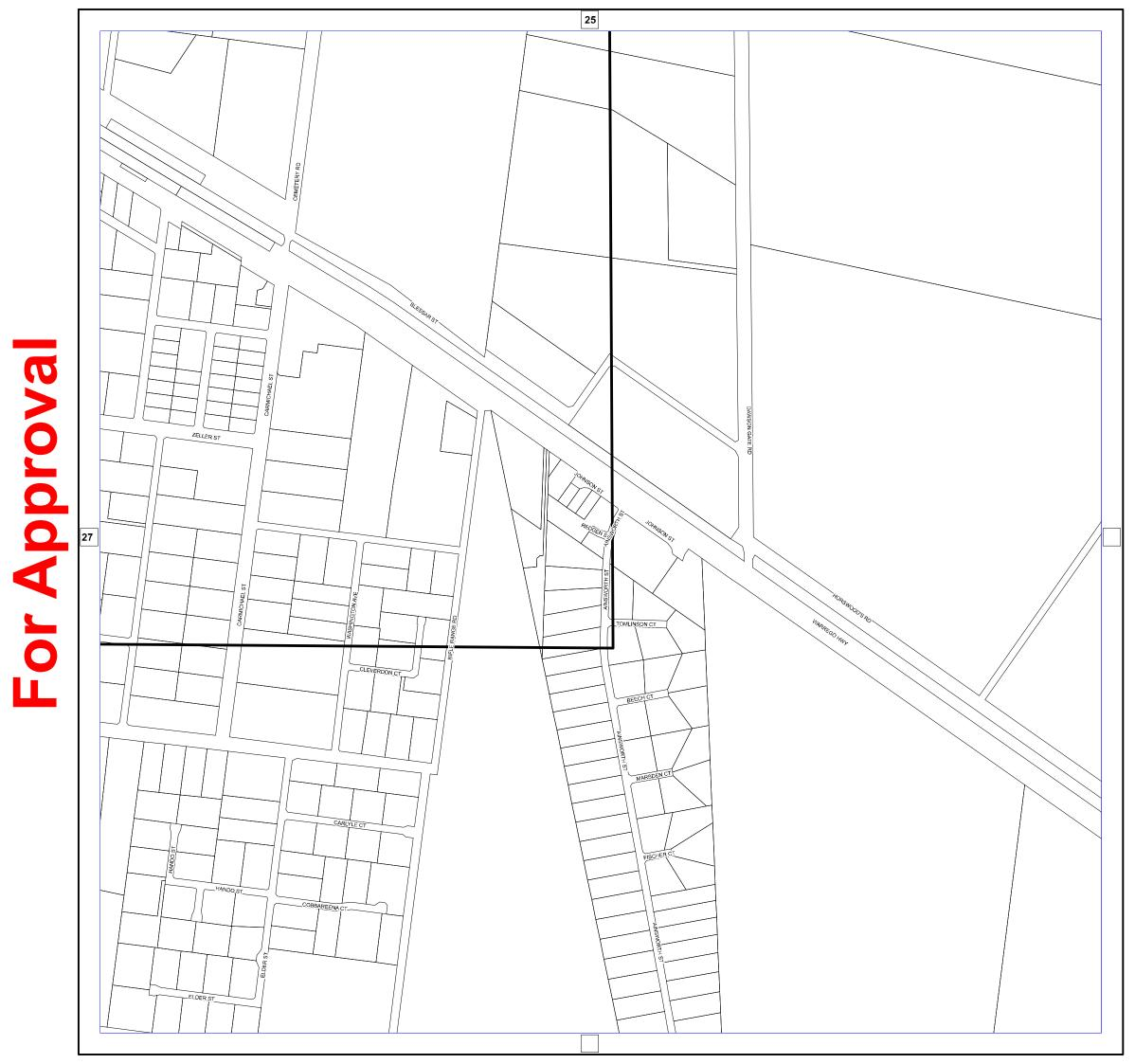


Western Downs **Regional Council**

Planning Scheme

Flood Hazard Overlay Map (OM-004)

Legend Low Flood Hazard Area (1% AEP) Medium Flood Hazard Area (1% AEP) High Flood Hazard Area (1% AEP) Extreme Flood Hazard Area (1% AEP) Hazard Extents Potential Flood Hazard Areas Cadastre Council Boundary AEP = Annual Exceedance Probability Western Downs Regional Council (C) The State of Queensland Department of Natural Resources and Mines (DNRM) [2019] DISCLAIMER: Users of the information recorded in this document (the Information) accept all responsibility and risk associated with the use of the Information and should seek professional advice in relation to dealings with property. Despite Department of Natural Resources and Mines (DNRM)'s best efforts, DNRM makes no representations or warranties in relation to the Information, and, to the extent permitted by law, exclude or limit all warranties relating to correctness, accuracy, reliability, completeness or currency and all liability for any direct, indirect and consequential costs, losses, damages and expenses incurred in any way (including but not limited to that arising from negligence) in connection with any use of our reliance on the Information Copyright Western Downs Regional Council 2019 Date Generated: 30/04/2019 Revision 2.0 Geocentric Datum of Australia 1994 (GDA94) Approx Scale @ A3: 1:10,000 200 200 0 400 m 73 74 -∽<mark>′75</mark> 76 80 79 78 -77 ⊞ **82** 83 84[\] **18** 86 _<mark>|88</mark> 85 -87 90 89 **91**



Western Downs **Regional Council**

Planning Scheme

Flood Hazard Overlay Map (OM-004)

| Leg | er | ۱d |
|-----|----|----|
| | | |

Low Flood Hazard Area (1% AEP) Medium Flood Hazard Area (1% AEP) High Flood Hazard Area (1% AEP) Extreme Flood Hazard Area (1% AEP) Hazard Extents



Potential Flood Hazard Areas

Cadastre

Council Boundary

AEP = Annual Exceedance Probability

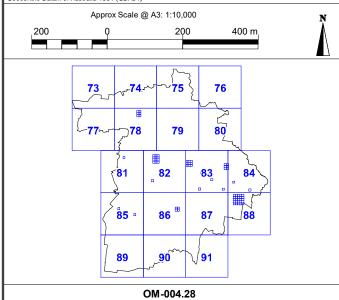
Western Downs Regional Council (C) The State of Queensland

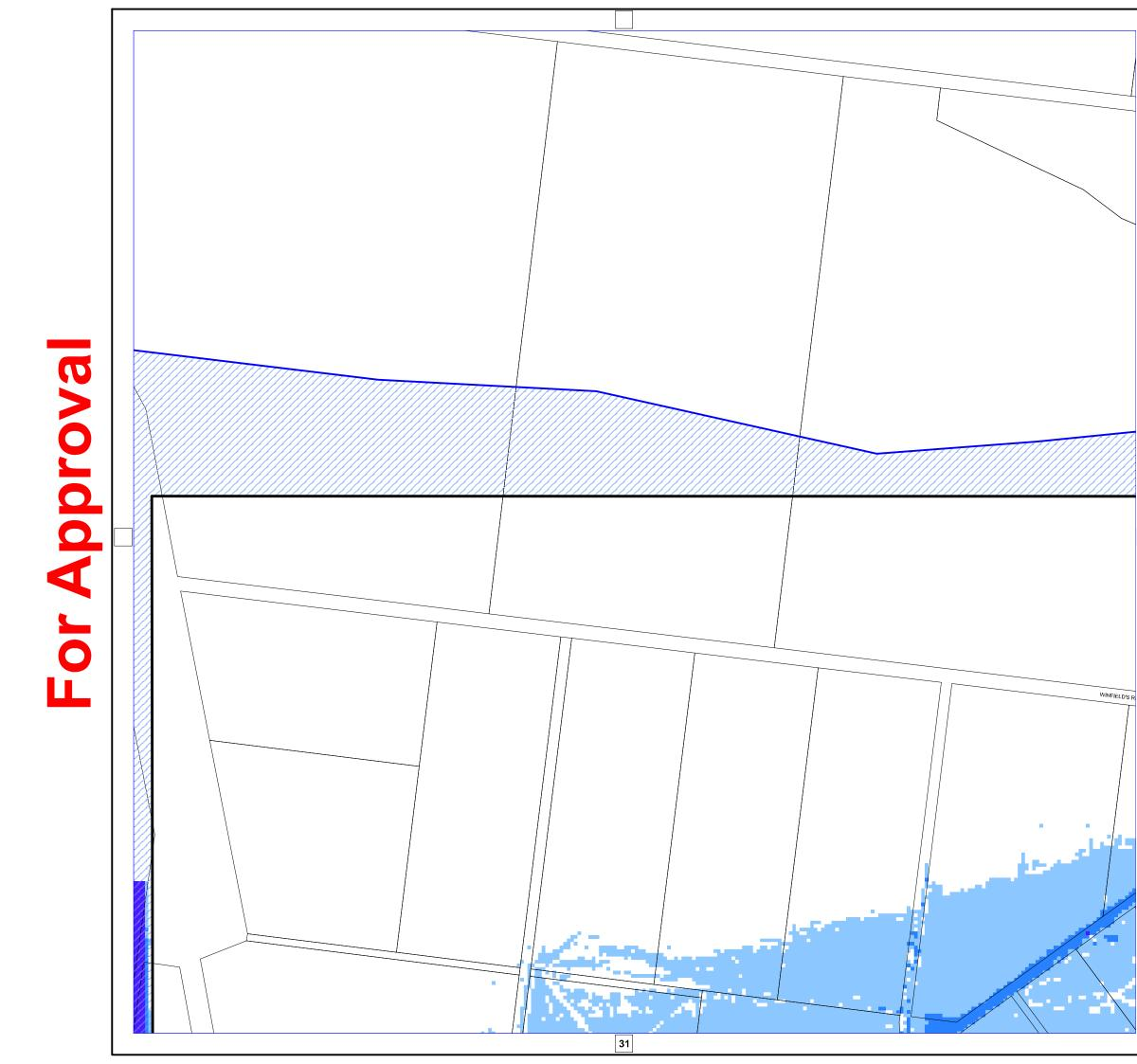
Department of Natural Resources and Mines (DNRM) [2019]

DISCLAIMER: Users of the information recorded in this document (the Information) accept all responsibility and risk associated with the use of the Information and should seek professional advice in relation to dealings with property.

Despite Department of Natural Resources and Mines (DNRM)'s best efforts, DNRM makes no representations or warranties in relation to the Information, and, to the extent permitted by law, exclude or limit all warranties relating to correctness, accuracy, reliability, completeness or currency and all liability for any direct, indirect and consequential costs, losses, damages and expenses incurred in any way (including but not limited to that arising from negligence) in connection with any use of our reliance on the Information.

Copyright Western Downs Regional Council 2019





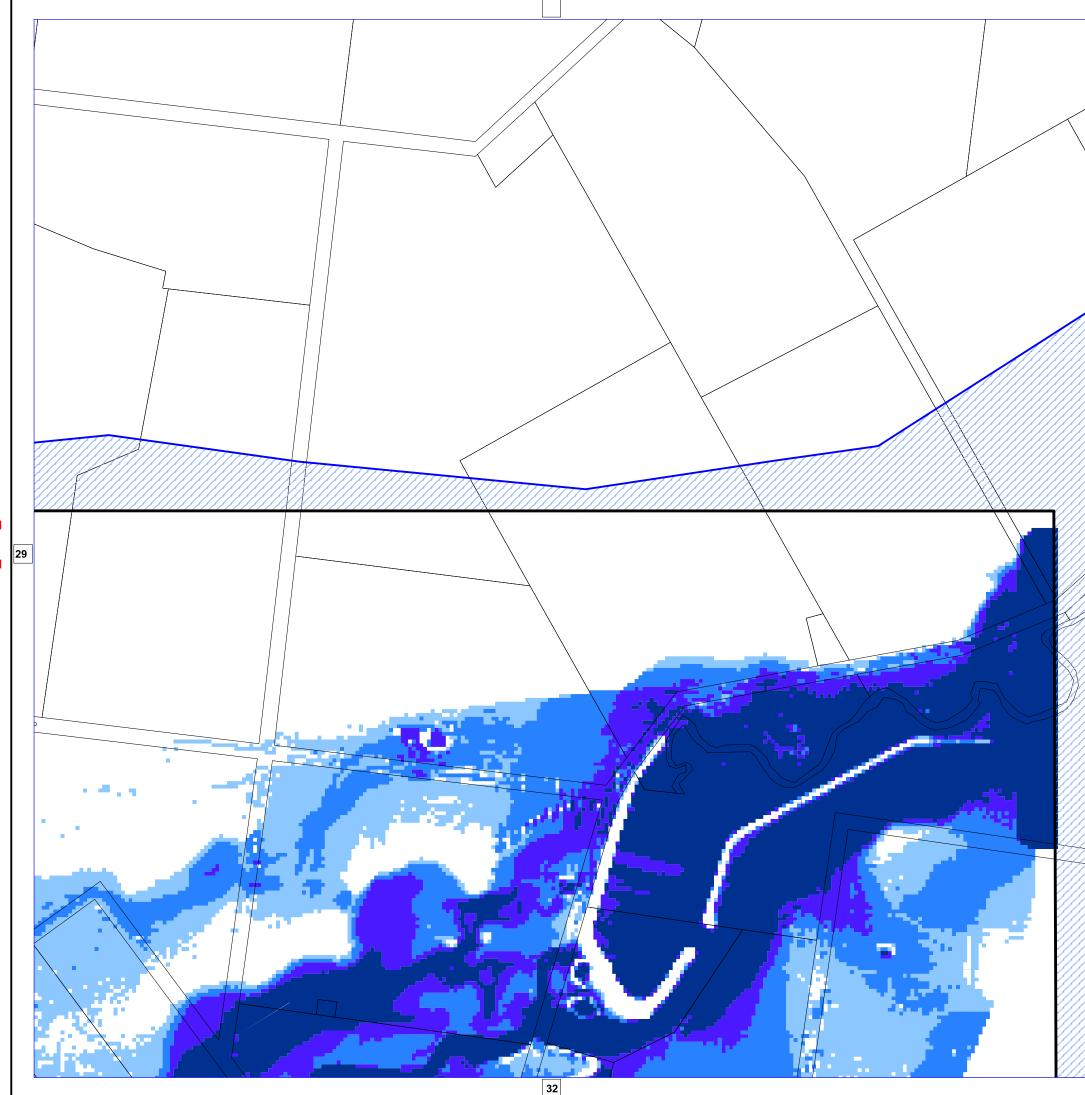


Planning Scheme

Flood Hazard Overlay Map (OM-004)

Legend Low Flood Hazard Area (1% AEP) Medium Flood Hazard Area (1% AEP) High Flood Hazard Area (1% AEP) Extreme Flood Hazard Area (1% AEP) Hazard Extents Potential Flood Hazard Areas Cadastre Council Boundary 30 AEP = Annual Exceedance Probability Western Downs Regional Council (C) The State of Queensland Department of Natural Resources and Mines (DNRM) [2019] DISCLAIMER: Users of the information recorded in this document (the Information) accept all responsibility and risk associated with the use of the Information and should seek professional advice in relation to dealings with property. Despite Department of Natural Resources and Mines (DNRM)'s best efforts, DNRM makes no representations or warranties in relation to the Information, and, to the extent permitted by law, exclude or limit all warranties relating to correctness, accuracy, reliability, completeness or currency and all illability for any direct, indirect and consequential costs, losses, damages and expenses incurred in any way (including but not limited to that arising from negligence) in connection with any use of our reliance on the Information. Copyright Western Downs Regional Council 2019 Date Generated: 30/04/2019 Revision 2.0 Geocentric Datum of Australia 1994 (GDA94) Approx Scale @ A3: 1:10,000 200 400 m 200 0 73 ʻ**7**5 76 80 79 78 -77-⊞ **82** 83 **18** 84 86 85 • 87 188 90 89 ****/91 OM-004.29

Approva



WESTERN DOWNS REGIONAL

Western Downs **Regional Council**

Planning Scheme

Flood Hazard Overlay Map (OM-004)

| Leg | er | ۱d |
|-----|----|----|
| | | |

Low Flood Hazard Area (1% AEP) Medium Flood Hazard Area (1% AEP) High Flood Hazard Area (1% AEP) Extreme Flood Hazard Area (1% AEP)



Hazard Extents

Potential Flood Hazard Areas

Cadastre

Council Boundary

AEP = Annual Exceedance Probability

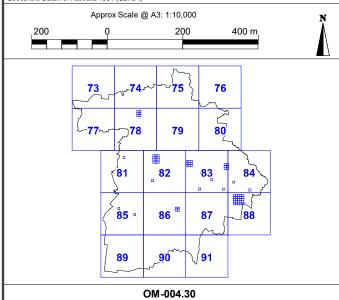
Western Downs Regional Council (C) The State of Queensland

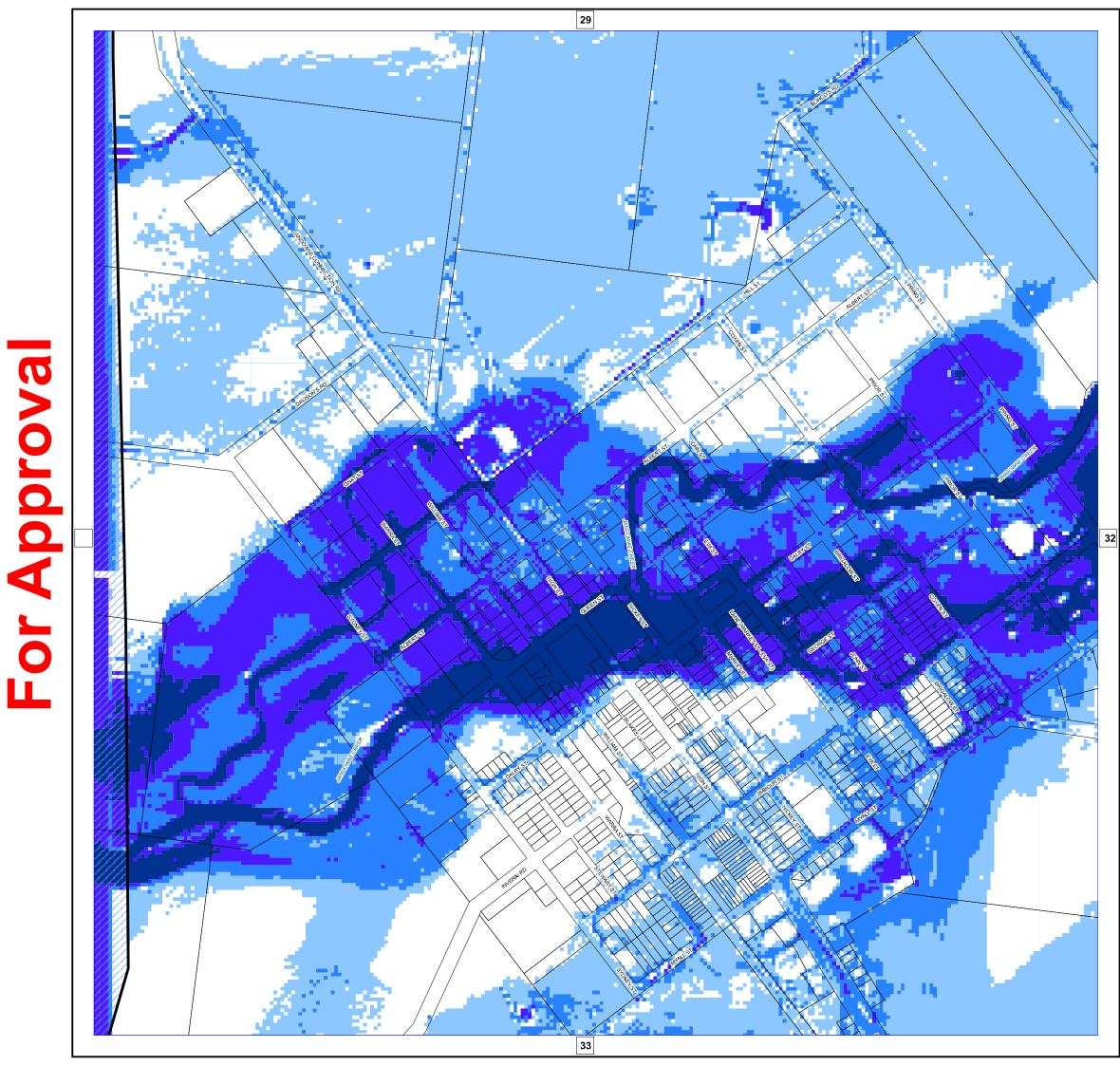
Department of Natural Resources and Mines (DNRM) [2019]

DISCLAIMER: Users of the information recorded in this document (the Information) accept all responsibility and risk associated with the use of the Information and should seek professional advice in relation to dealings with property.

Despite Department of Natural Resources and Mines (DNRM)'s best efforts, DNRM makes no representations or warranties in relation to the Information, and, to the extent permitted by law, exclude or limit all warranties relating to correctness, accuracy, reliability, completeness or currency and all liability for any direct, indirect and consequential costs, losses, damages and expenses incurred in any way (including but not limited to that arising from negligence) in connection with any use of our reliance on the Information.

Copyright Western Downs Regional Council 2019





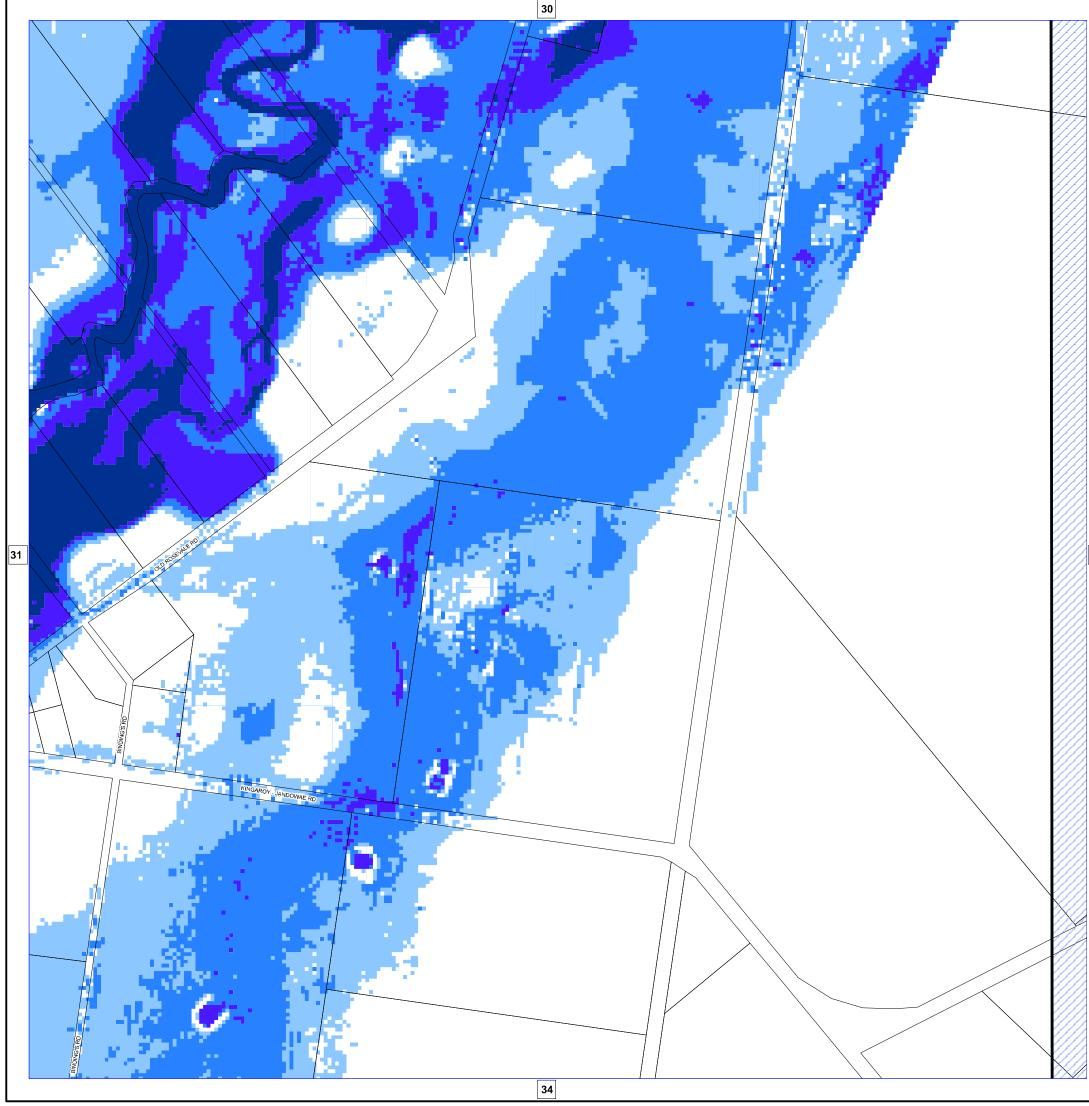
WESTERN DOWNS REGIONAL COUNCIL

Western Downs Regional Council

Planning Scheme

Flood Hazard Overlay Map (OM-004) Legend Low Flood Hazard Area (1% AEP) Medium Flood Hazard Area (1% AEP) High Flood Hazard Area (1% AEP) Extreme Flood Hazard Area (1% AEP) Hazard Extents Potential Flood Hazard Areas Cadastre Council Boundary AEP = Annual Exceedance Probability Western Downs Regional Council (C) The State of Queensland Department of Natural Resources and Mines (DNRM) [2019] DISCLAIMER: Users of the information recorded in this document (the Information) accept all responsibility and risk associated with the use of the Information and should seek professional advice in relation to dealings with property. Despite Department of Natural Resources and Mines (DNRM)'s best efforts, DNRM makes no representations or warranties in relation to the Information, and, to the extent permitted by law, exclude or limit all warranties relating to correctness, accuracy, reliability, completeness or currency and all liability for any direct, indirect and consequential costs, losses, damages and expenses incurred in any way (including but not limited to that arising from negligence) in connection with any use of our reliance on the Information. Copyright Western Downs Regional Council 2019 Date Generated: 30/04/2019 Revision 2.0 Geocentric Datum of Australia 1994 (GDA94) Approx Scale @ A3: 1:10,000 200 400 m 200 73 76 79 80 78 -77 ⊞ **82** 81 83 86 85 • 87 89 90 **91**





Western Downs **Regional Council**

Planning Scheme

Flood Hazard Overlay Map (OM-004)

| Le | g | e | ľ | 10 | |
|----|---|---|---|----|--|
| | | | | | |

Low Flood Hazard Area (1% AEP) Medium Flood Hazard Area (1% AEP) High Flood Hazard Area (1% AEP) Extreme Flood Hazard Area (1% AEP)




Hazard Extents

Potential Flood Hazard Areas

Cadastre

Council Boundary



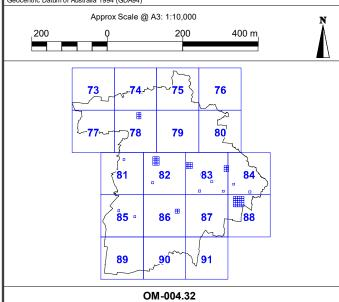
Western Downs Regional Council (C) The State of Queensland


Department of Natural Resources and Mines (DNRM) [2019]

DISCLAIMER: Users of the information recorded in this document (the Information) accept all responsibility and risk associated with the use of the Information and should seek professional advice in relation to dealings with property.

Despite Department of Natural Resources and Mines (DNRM)'s best efforts, DNRM makes no representations or warranties in relation to the Information, and, to the extent permitted by law, exclude or limit all warranties relating to correctness, accuracy, reliability, completeness or currency and all liability for any direct, indirect and consequential costs, losses, damages and expenses incurred in any way (including but not limited to that arising from negligence) in connection with any use of our reliance on the Information.

Copyright Western Downs Regional Council 2019





Western Downs **Regional Council**

Planning Scheme

Flood Hazard Overlay Map (OM-004)



Low Flood Hazard Area (1% AEP) Medium Flood Hazard Area (1% AEP) High Flood Hazard Area (1% AEP) Extreme Flood Hazard Area (1% AEP)



Hazard Extents

Potential Flood Hazard Areas

Cadastre

Council Boundary

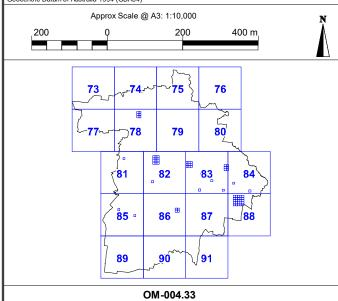
AEP = Annual Exceedance Probability

Western Downs Regional Council (C) The State of Queensland Department of Natural Resources and Mines (DNRM) [2019]

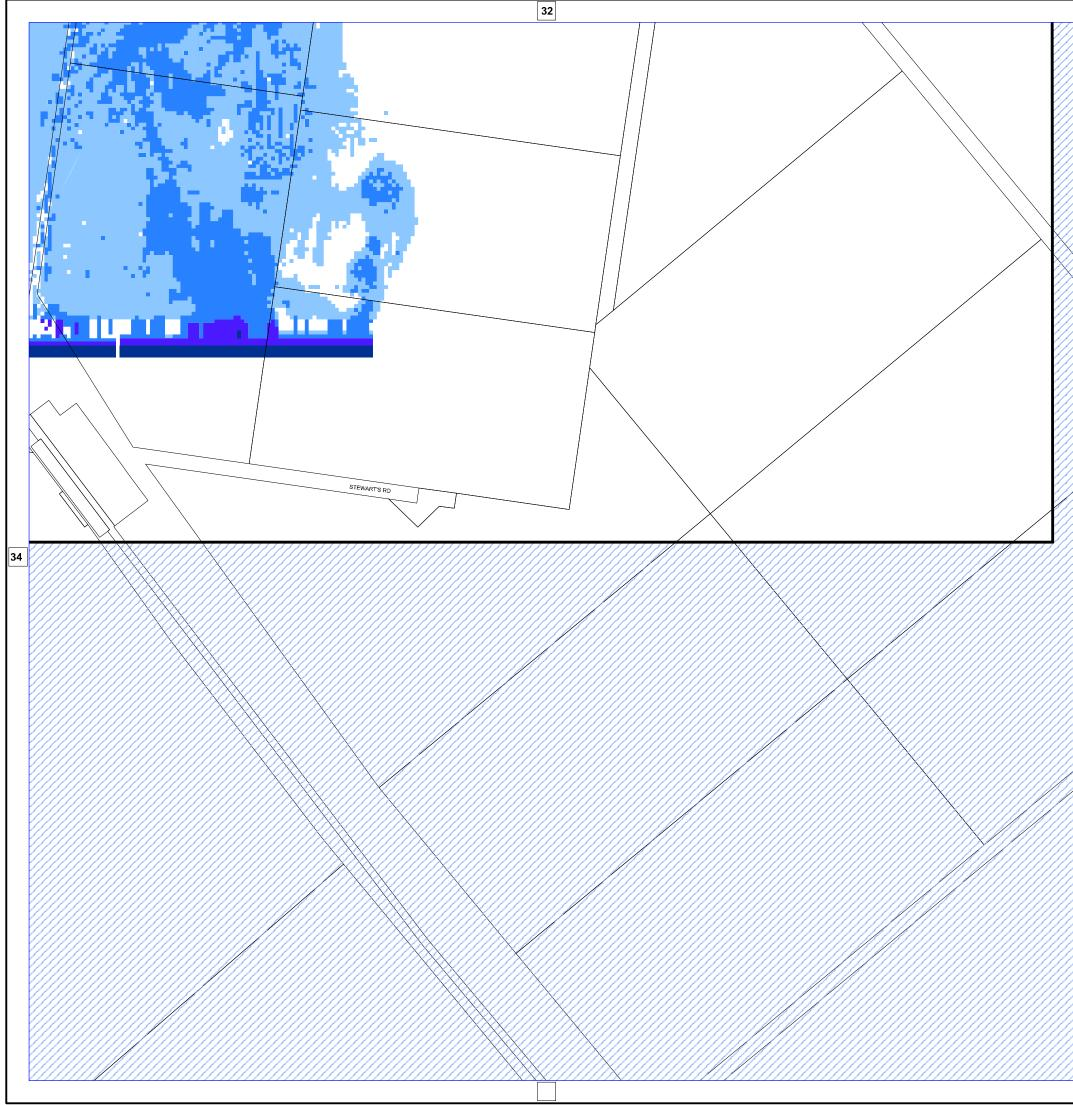
DISCLAIMER: Users of the information recorded in this document (the Information) accept all responsibility and risk associated with the use of the Information and should seek professional advice in relation to dealings with property.

Despite Department of Natural Resources and Mines (DNRM)'s best efforts, DNRM makes no representations or warranties in relation to the Information, and, to the extent permitted by law, exclude or limit all warranties relating to correctness, accuracy, reliability, completeness or currency and all liability for any direct, indirect and consequential costs, losses, damages and expenses incurred in any way (including but not limited to that arising from negligence) in connection with any use of our reliance on the Information.

Copyright Western Downs Regional Council 2019







Western Downs **Regional Council**

Planning Scheme

Flood Hazard Overlay Map (OM-004)

| Leg | er | ۱d |
|-----|----|----|
| | | |

Low Flood Hazard Area (1% AEP) Medium Flood Hazard Area (1% AEP) High Flood Hazard Area (1% AEP) Extreme Flood Hazard Area (1% AEP)



Hazard Extents

Potential Flood Hazard Areas

Cadastre

Council Boundary

AEP = Annual Exceedance Probability

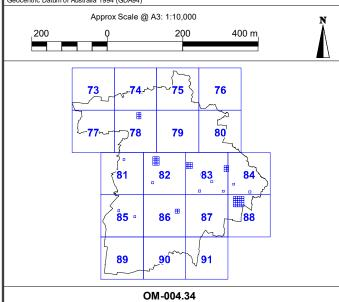
Western Downs Regional Council (C) The State of Queensland

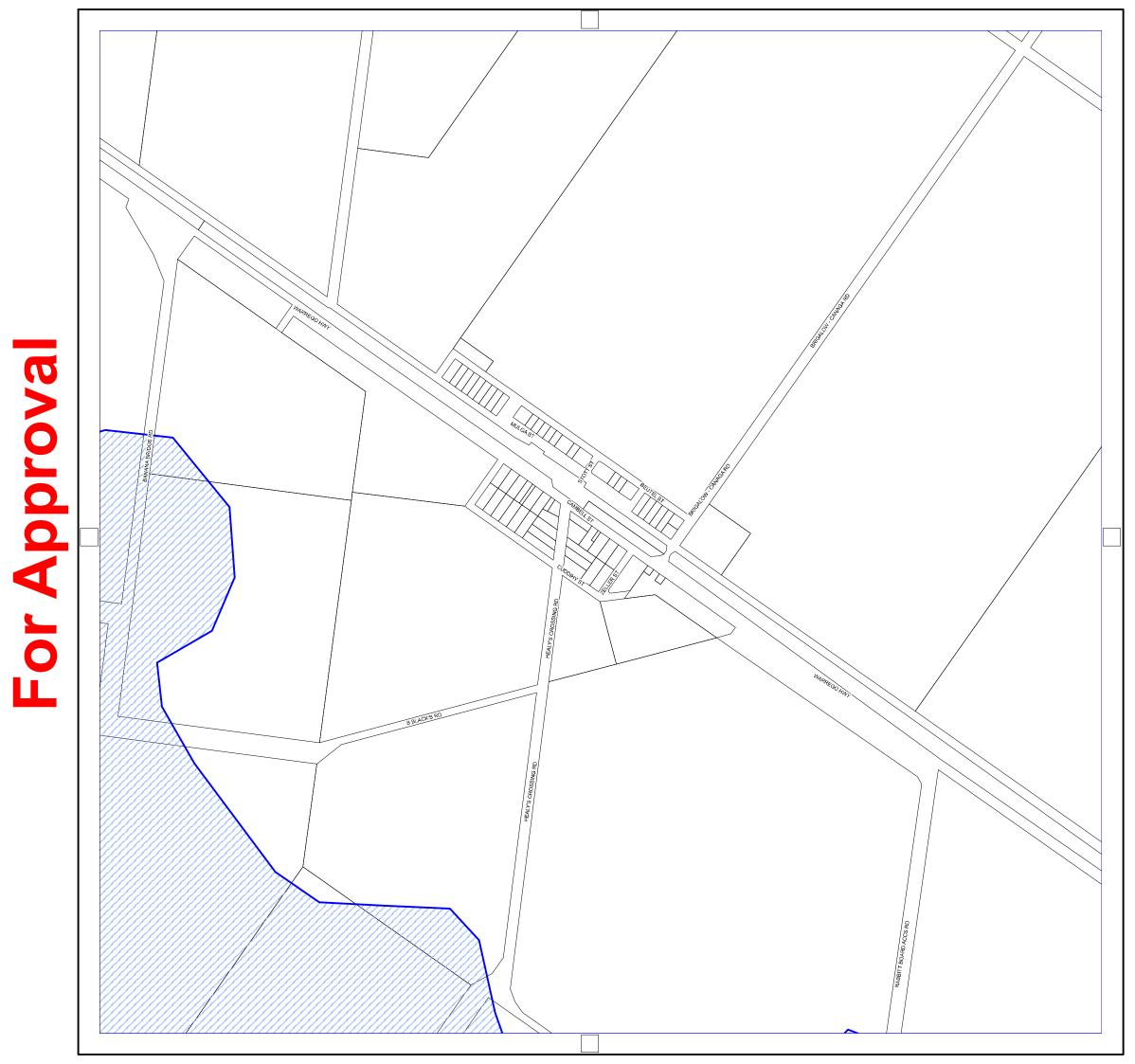
Department of Natural Resources and Mines (DNRM) [2019]

DISCLAIMER: Users of the information recorded in this document (the Information) accept all responsibility and risk associated with the use of the Information and should seek professional advice in relation to dealings with property.

Despite Department of Natural Resources and Mines (DNRM)'s best efforts, DNRM makes no representations or warranties in relation to the Information, and, to the extent permitted by law, exclude or limit all warranties relating to correctness, accuracy, reliability, completeness or currency and all liability for any direct, indirect and consequential costs, losses, damages and expenses incurred in any way (including but not limited to that arising from negligence) in connection with any use of our reliance on the Information.

Copyright Western Downs Regional Council 2019





Western Downs **Regional Council**

Planning Scheme

Flood Hazard Overlay Map (OM-004)

| Leg | er | ۱d |
|-----|----|----|
| | | |


Low Flood Hazard Area (1% AEP) Medium Flood Hazard Area (1% AEP) High Flood Hazard Area (1% AEP) Extreme Flood Hazard Area (1% AEP) Hazard Extents



Potential Flood Hazard Areas

Cadastre

Council Boundary



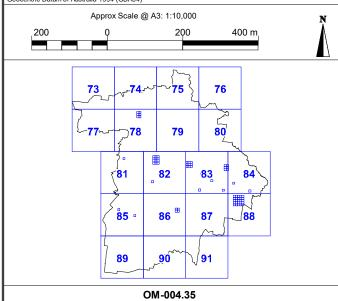
Western Downs Regional Council (C) The State of Queensland

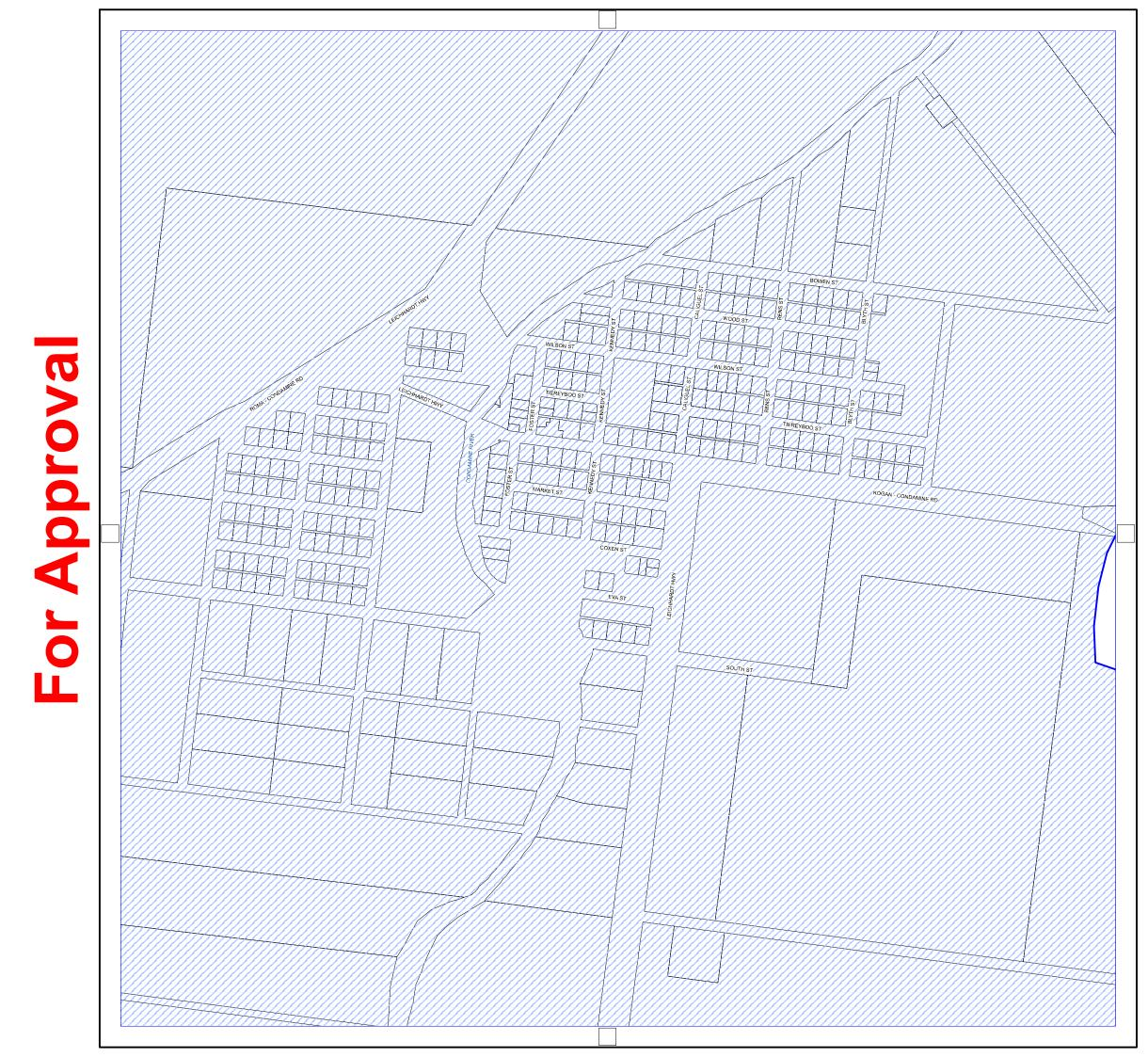
Department of Natural Resources and Mines (DNRM) [2019]

DISCLAIMER: Users of the information recorded in this document (the Information) accept all responsibility and risk associated with the use of the Information and should seek professional advice in relation to dealings with property.

Despite Department of Natural Resources and Mines (DNRM)'s best efforts, DNRM makes no representations or warranties in relation to the Information, and, to the extent permitted by law, exclude or limit all warranties relating to correctness, accuracy, reliability, completeness or currency and all liability for any direct, indirect and consequential costs, losses, damages and expenses incurred in any way (including but not limited to that arising from negligence) in connection with any use of our reliance on the Information.

Copyright Western Downs Regional Council 2019





Western Downs **Regional Council**

Planning Scheme

Flood Hazard Overlay Map (OM-004)

| Leg | er | ۱d |
|-----|----|----|
| | | |

Low Flood Hazard Area (1% AEP) Medium Flood Hazard Area (1% AEP) High Flood Hazard Area (1% AEP) Extreme Flood Hazard Area (1% AEP)



Hazard Extents

Potential Flood Hazard Areas

Cadastre

Council Boundary

AEP = Annual Exceedance Probability

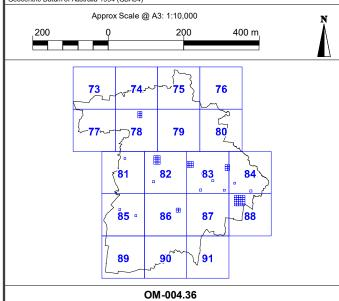
Western Downs Regional Council (C) The State of Queensland

Department of Natural Resources and Mines (DNRM) [2019]

DISCLAIMER: Users of the information recorded in this document (the Information) accept all responsibility and risk associated with the use of the Information and should seek professional advice in relation to dealings with property.

Despite Department of Natural Resources and Mines (DNRM)'s best efforts, DNRM makes no representations or warranties in relation to the Information, and, to the extent permitted by law, exclude or limit all warranties relating to correctness, accuracy, reliability, completeness or currency and all liability for any direct, indirect and consequential costs, losses, damages and expenses incurred in any way (including but not limited to that arising from negligence) in connection with any use of our reliance on the Information.

Copyright Western Downs Regional Council 2019





Western Downs **Regional Council**

Planning Scheme

Flood Hazard Overlay Map (OM-004)

| Leg | er | ۱d |
|-----|----|----|
| | | |

Low Flood Hazard Area (1% AEP) Medium Flood Hazard Area (1% AEP) High Flood Hazard Area (1% AEP) Extreme Flood Hazard Area (1% AEP)




Hazard Extents

Potential Flood Hazard Areas

Cadastre

Council Boundary



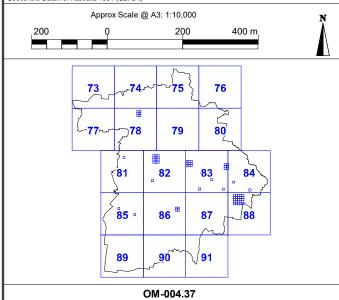
Western Downs Regional Council (C) The State of Queensland

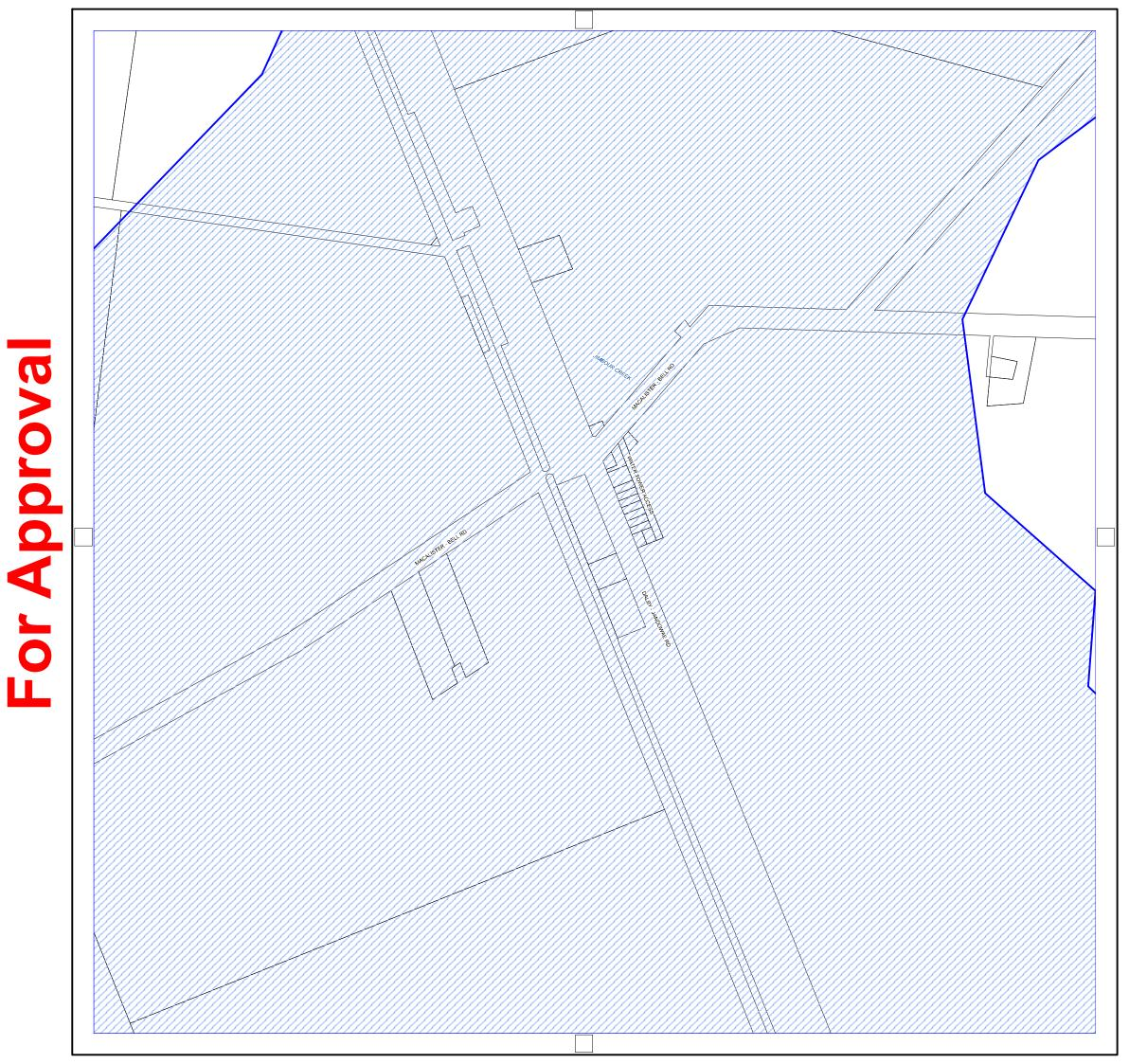
Department of Natural Resources and Mines (DNRM) [2019]

DISCLAIMER: Users of the information recorded in this document (the Information) accept all responsibility and risk associated with the use of the Information and should seek professional advice in relation to dealings with property.

Despite Department of Natural Resources and Mines (DNRM)'s best efforts, DNRM makes no representations or warranties in relation to the Information, and, to the extent permitted by law, exclude or limit all warranties relating to correctness, accuracy, reliability, completeness or currency and all liability for any direct, indirect and consequential costs, losses, damages and expenses incurred in any way (including but not limited to that arising from negligence) in connection with any use of our reliance on the Information.

Copyright Western Downs Regional Council 2019





Western Downs **Regional Council**

Planning Scheme

Flood Hazard Overlay Map (OM-004)

| Leg | er | ۱d |
|-----|----|----|
| | | |

Low Flood Hazard Area (1% AEP) Medium Flood Hazard Area (1% AEP) High Flood Hazard Area (1% AEP) Extreme Flood Hazard Area (1% AEP)



Hazard Extents

Potential Flood Hazard Areas

Cadastre

Council Boundary

AEP = Annual Exceedance Probability

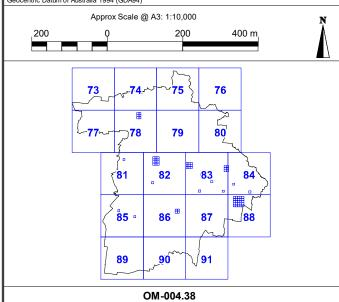
Western Downs Regional Council (C) The State of Queensland

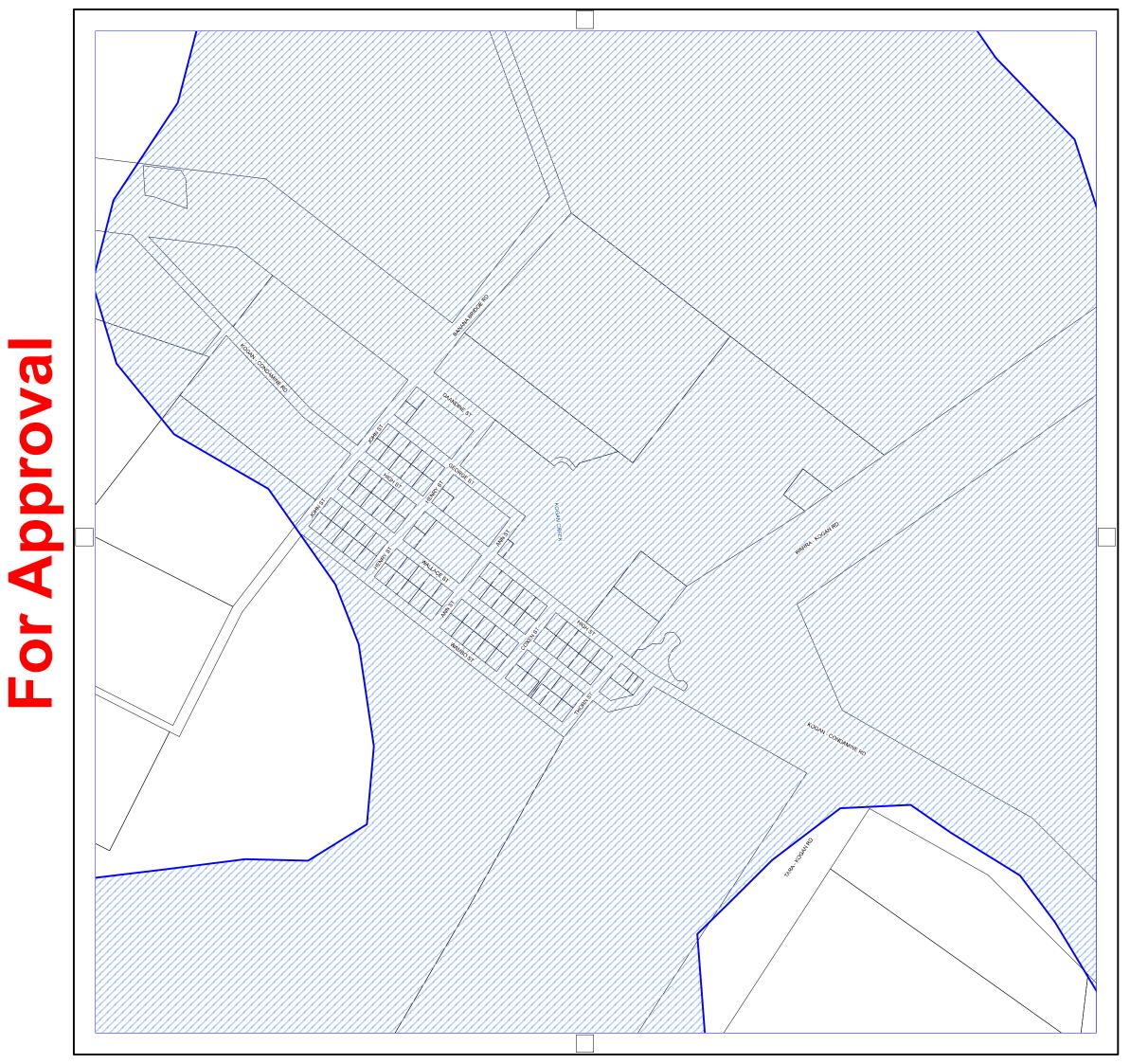
Department of Natural Resources and Mines (DNRM) [2019]

DISCLAIMER: Users of the information recorded in this document (the Information) accept all responsibility and risk associated with the use of the Information and should seek professional advice in relation to dealings with property.

Despite Department of Natural Resources and Mines (DNRM)'s best efforts, DNRM makes no representations or warranties in relation to the Information, and, to the extent permitted by law, exclude or limit all warranties relating to correctness, accuracy, reliability, completeness or currency and all liability for any direct, indirect and consequential costs, losses, damages and expenses incurred in any way (including but not limited to that arising from negligence) in connection with any use of our reliance on the Information.

Copyright Western Downs Regional Council 2019





Western Downs **Regional Council**

Planning Scheme

Flood Hazard Overlay Map (OM-004)

| Leg | er | ۱d |
|-----|----|----|
| | | |

Low Flood Hazard Area (1% AEP) Medium Flood Hazard Area (1% AEP) High Flood Hazard Area (1% AEP) Extreme Flood Hazard Area (1% AEP) Hazard Extents



Potential Flood Hazard Areas

Cadastre

Council Boundary

AEP = Annual Exceedance Probability

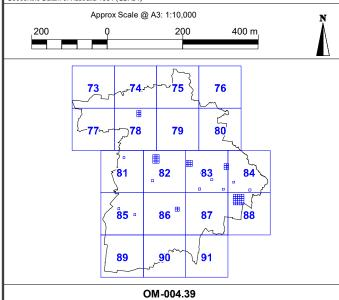
Western Downs Regional Council (C) The State of Queensland

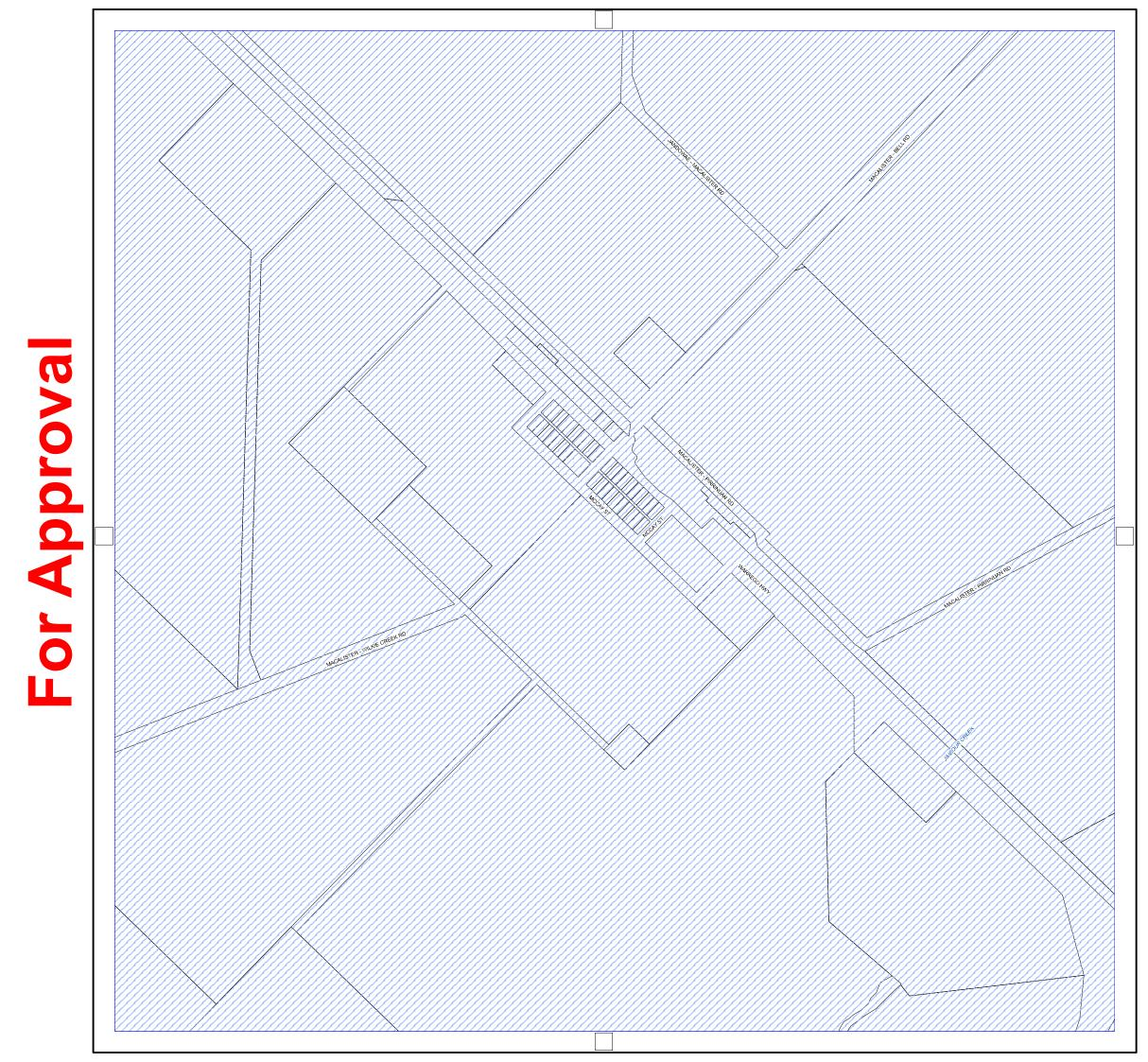
Department of Natural Resources and Mines (DNRM) [2019]

DISCLAIMER: Users of the information recorded in this document (the Information) accept all responsibility and risk associated with the use of the Information and should seek professional advice in relation to dealings with property.

Despite Department of Natural Resources and Mines (DNRM)'s best efforts, DNRM makes no representations or warranties in relation to the Information, and, to the extent permitted by law, exclude or limit all warranties relating to correctness, accuracy, reliability, completeness or currency and all liability for any direct, indirect and consequential costs, losses, damages and expenses incurred in any way (including but not limited to that arising from negligence) in connection with any use of our reliance on the Information.

Copyright Western Downs Regional Council 2019





Western Downs **Regional Council**

Planning Scheme

Flood Hazard Overlay Map (OM-004)

| Le | g | e | ľ | 10 | |
|----|---|---|---|----|--|
| | | | | | |

Low Flood Hazard Area (1% AEP) Medium Flood Hazard Area (1% AEP) High Flood Hazard Area (1% AEP) Extreme Flood Hazard Area (1% AEP)



Hazard Extents

Potential Flood Hazard Areas

Cadastre

Council Boundary

AEP = Annual Exceedance Probability

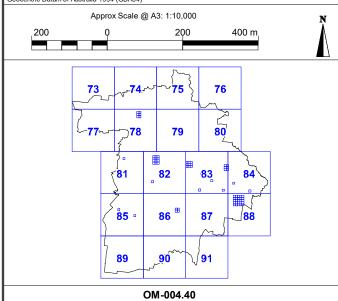
Western Downs Regional Council (C) The State of Queensland

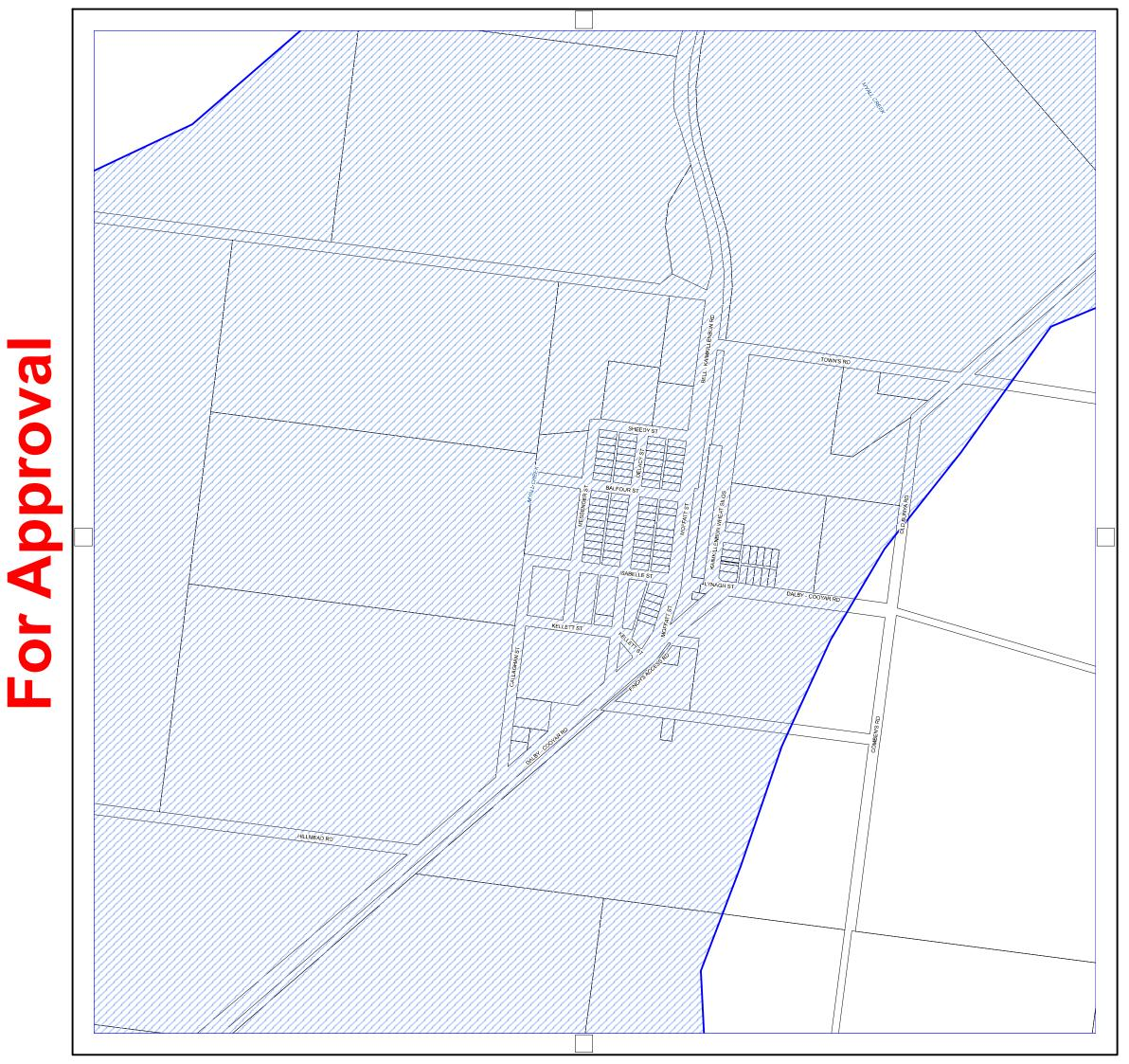
Department of Natural Resources and Mines (DNRM) [2019]

DISCLAIMER: Users of the information recorded in this document (the Information) accept all responsibility and risk associated with the use of the Information and should seek professional advice in relation to dealings with property.

Despite Department of Natural Resources and Mines (DNRM)'s best efforts, DNRM makes no representations or warranties in relation to the Information, and, to the extent permitted by law, exclude or limit all warranties relating to correctness, accuracy, reliability, completeness or currency and all liability for any direct, indirect and consequential costs, losses, damages and expenses incurred in any way (including but not limited to that arising from negligence) in connection with any use of our reliance on the Information.

Copyright Western Downs Regional Council 2019





Western Downs **Regional Council**

Planning Scheme

Flood Hazard Overlay Map (OM-004)

| Leg | e | 10 |
|-----|---|----|
| | | |

Low Flood Hazard Area (1% AEP) Medium Flood Hazard Area (1% AEP) High Flood Hazard Area (1% AEP) Extreme Flood Hazard Area (1% AEP)




Hazard Extents

Potential Flood Hazard Areas

Cadastre

Council Boundary



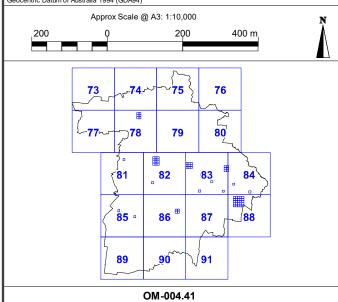
Western Downs Regional Council (C) The State of Queensland

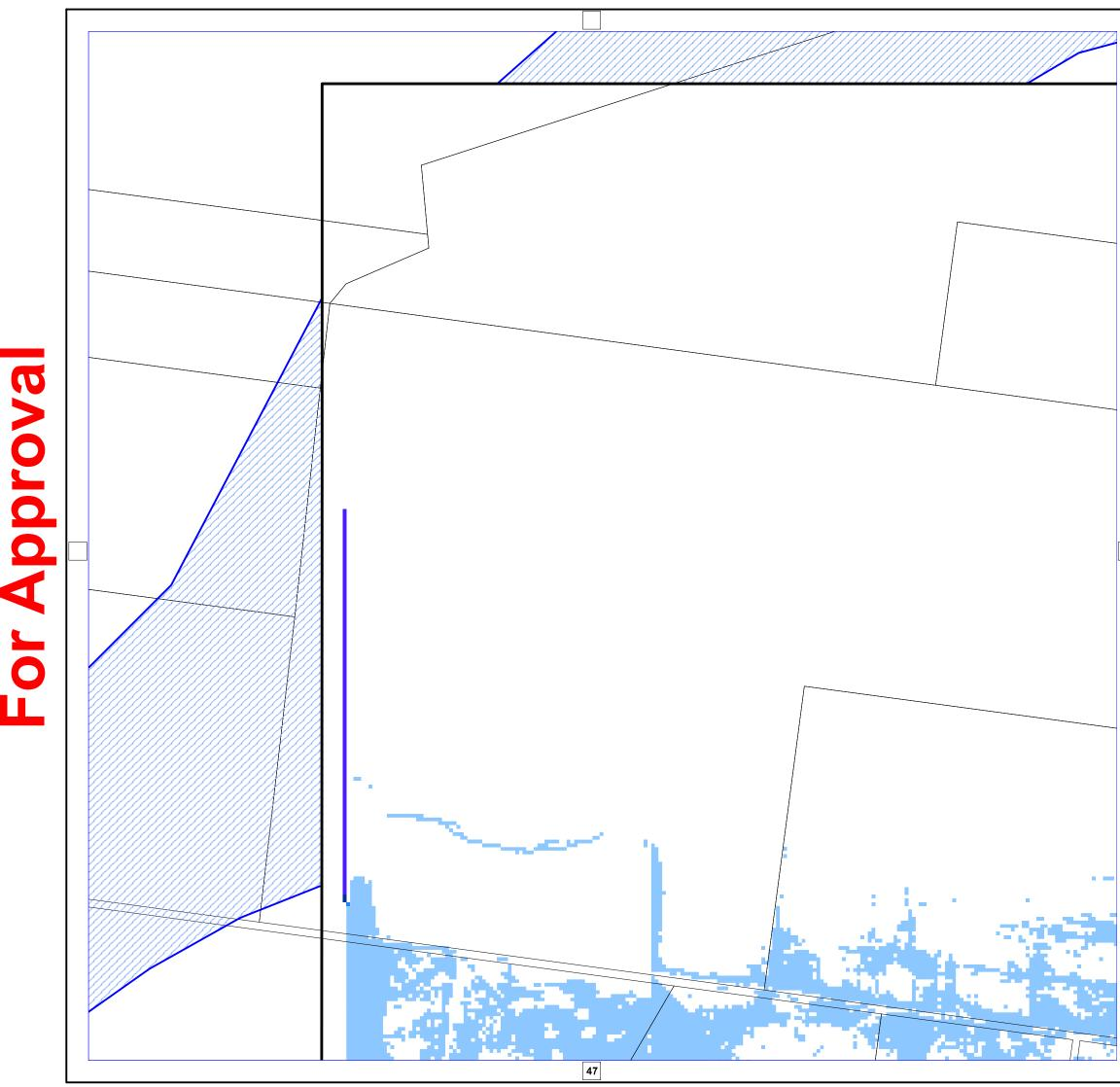
Department of Natural Resources and Mines (DNRM) [2019]

DISCLAIMER: Users of the information recorded in this document (the Information) accept all responsibility and risk associated with the use of the Information and should seek professional advice in relation to dealings with property.

Despite Department of Natural Resources and Mines (DNRM)'s best efforts, DNRM makes no representations or warranties in relation to the Information, and, to the extent permitted by law, exclude or limit all warranties relating to correctness, accuracy, reliability, completeness or currency and all liability for any direct, indirect and consequential costs, losses, damages and expenses incurred in any way (including but not limited to that arising from negligence) in connection with any use of our reliance on the Information.

Copyright Western Downs Regional Council 2019





Western Downs **Regional Council**

Planning Scheme

Flood Hazard Overlay Map (OM-004)



Low Flood Hazard Area (1% AEP) Medium Flood Hazard Area (1% AEP) High Flood Hazard Area (1% AEP) Extreme Flood Hazard Area (1% AEP) Hazard Extents



Potential Flood Hazard Areas

Cadastre

Council Boundary



AEP = Annual Exceedance Probability

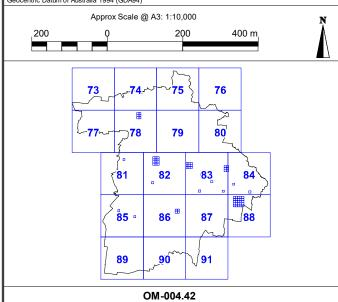
Western Downs Regional Council (C) The State of Queensland

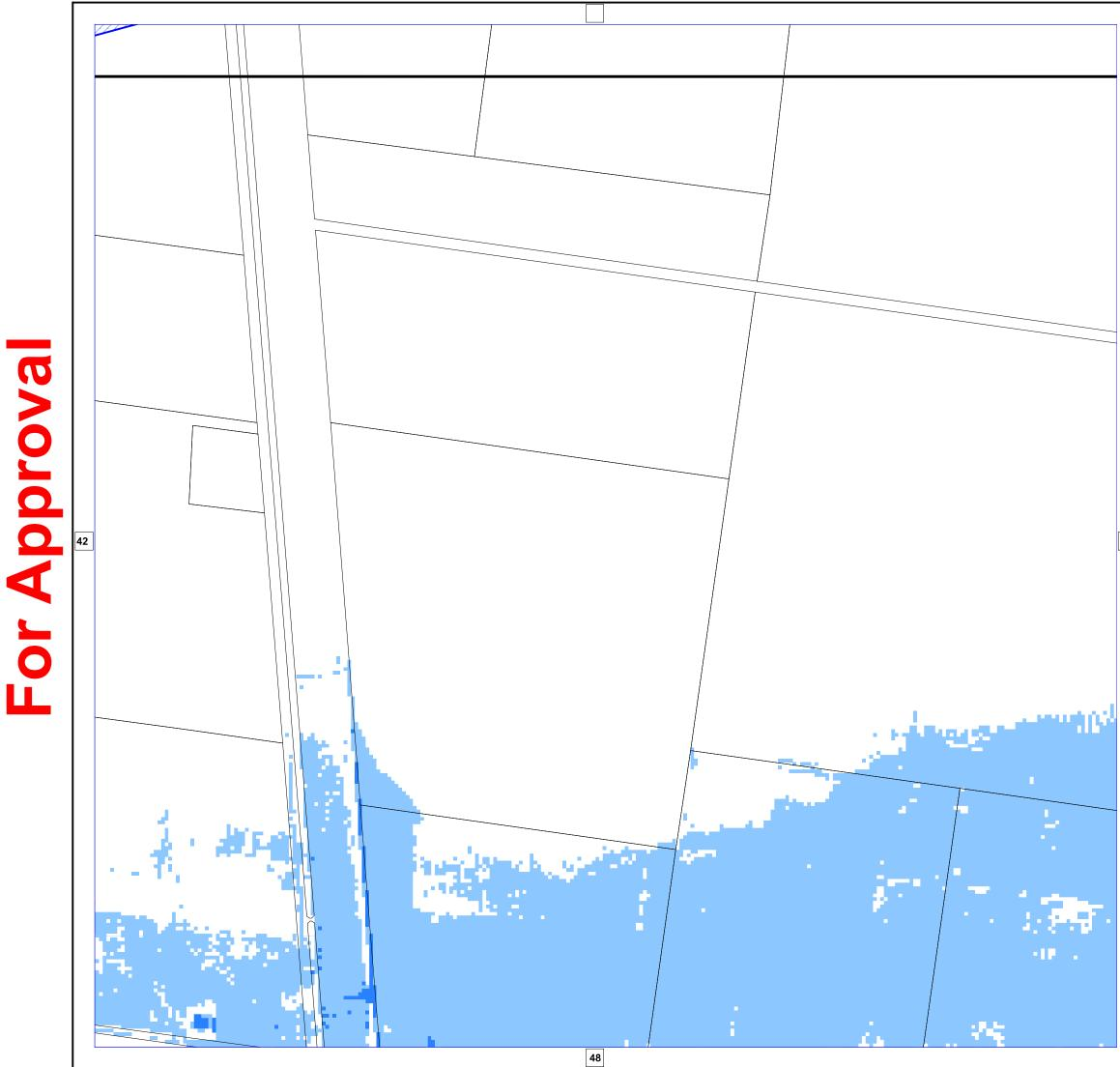
Department of Natural Resources and Mines (DNRM) [2019]

DISCLAIMER: Users of the information recorded in this document (the Information) accept all responsibility and risk associated with the use of the Information and should seek professional advice in relation to dealings with property.

Despite Department of Natural Resources and Mines (DNRM)'s best efforts, DNRM makes no representations or warranties in relation to the Information, and, to the extent permitted by law, exclude or limit all warranties relating to correctness, accuracy, reliability, completeness or currency and all liability for any direct, indirect and consequential costs, losses, damages and expenses incurred in any way (including but not limited to that arising from negligence) in connection with any use of our reliance on the Information.

Copyright Western Downs Regional Council 2019





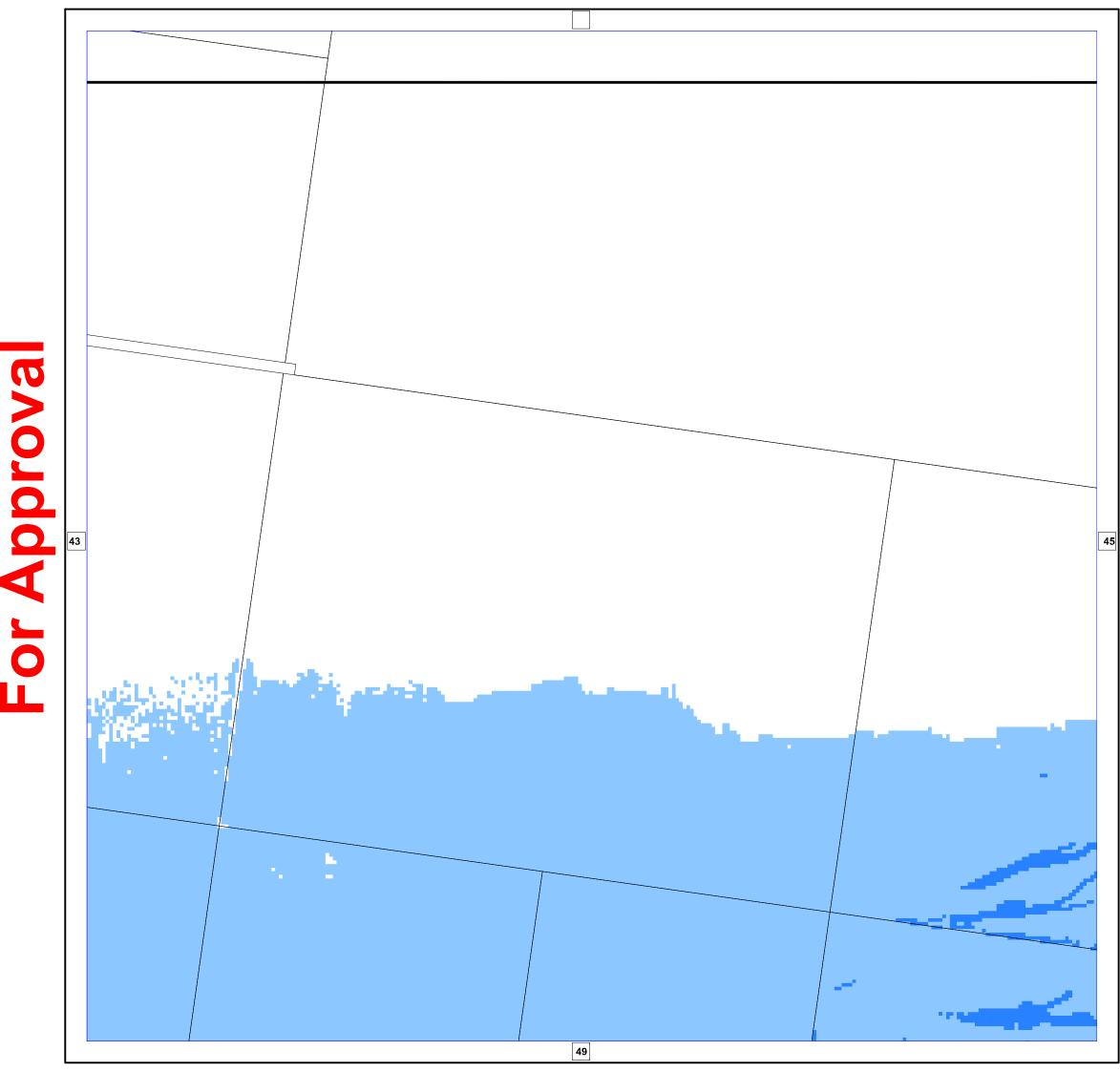
WESTERN DOWNS REGIONAL

Western Downs **Regional Council**

Planning Scheme

Flood Hazard Overlay Map (OM-004)

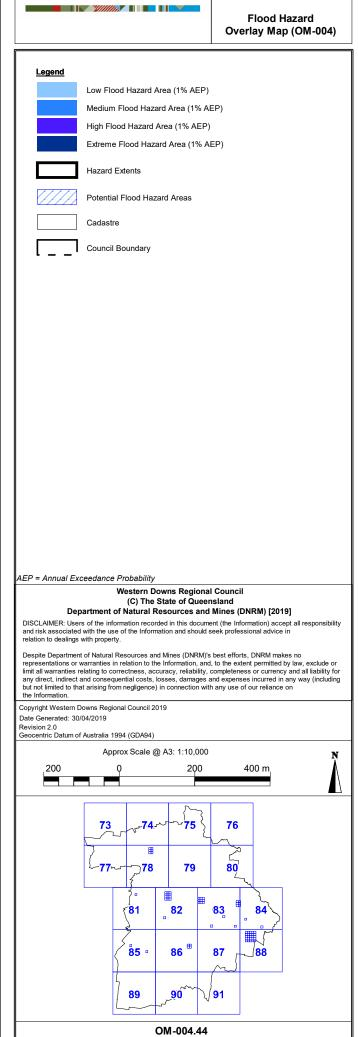
Legend Low Flood Hazard Area (1% AEP) Medium Flood Hazard Area (1% AEP) High Flood Hazard Area (1% AEP) Extreme Flood Hazard Area (1% AEP) Hazard Extents Potential Flood Hazard Areas Cadastre Council Boundary AEP = Annual Exceedance Probability Western Downs Regional Council (C) The State of Queensland Department of Natural Resources and Mines (DNRM) [2019] DISCLAIMER: Users of the information recorded in this document (the Information) accept all responsibility and risk associated with the use of the Information and should seek professional advice in relation to dealings with property. Despite Department of Natural Resources and Mines (DNRM)'s best efforts, DNRM makes no representations or warranties in relation to the Information, and, to the extent permitted by law, exclude or limit all warranties relating to correctness, accuracy, reliability, completeness or currency and all liability for any direct, indirect and consequential costs, losses, damages and expenses incurred in any way (including but not limited to that arising from negligence) in connection with any use of our reliance on the Information. Copyright Western Downs Regional Council 2019 Date Generated: 30/04/2019 Revision 2.0 Geocentric Datum of Australia 1994 (GDA94) Approx Scale @ A3: 1:10,000 200 400 m 200 0 73 **7**5 76 80 79 78 -77 ⊞ **82** 83 81ع 86 85 • 87 90 89 ****/91

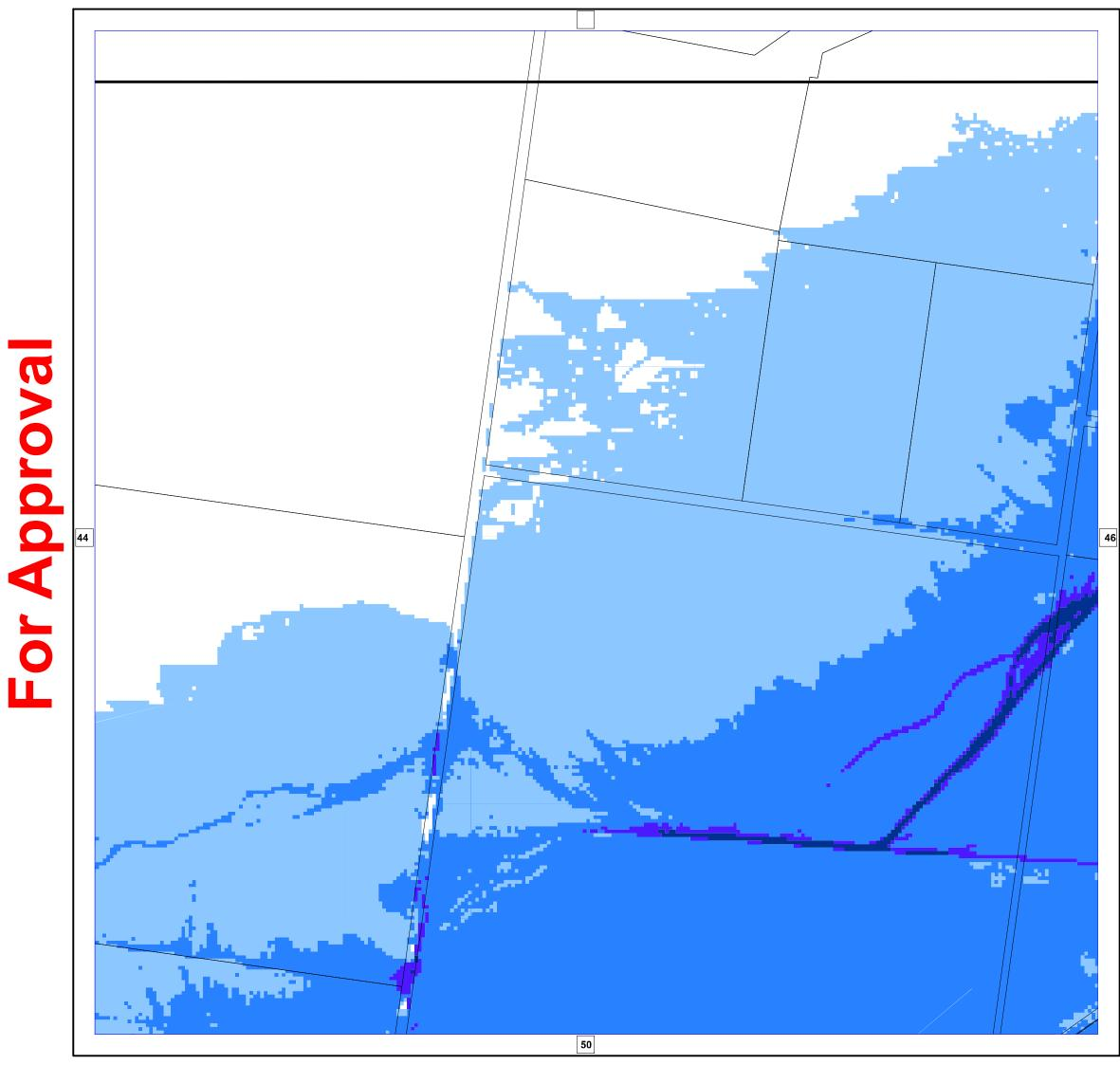


Western Downs **Regional Council**

Planning Scheme

Flood Hazard



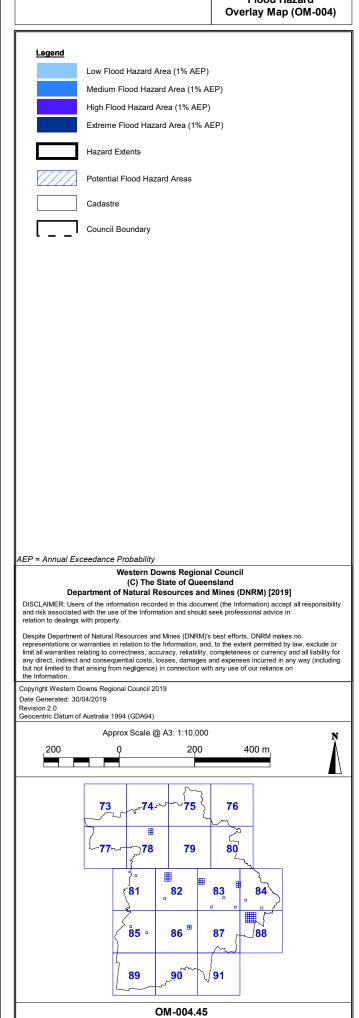




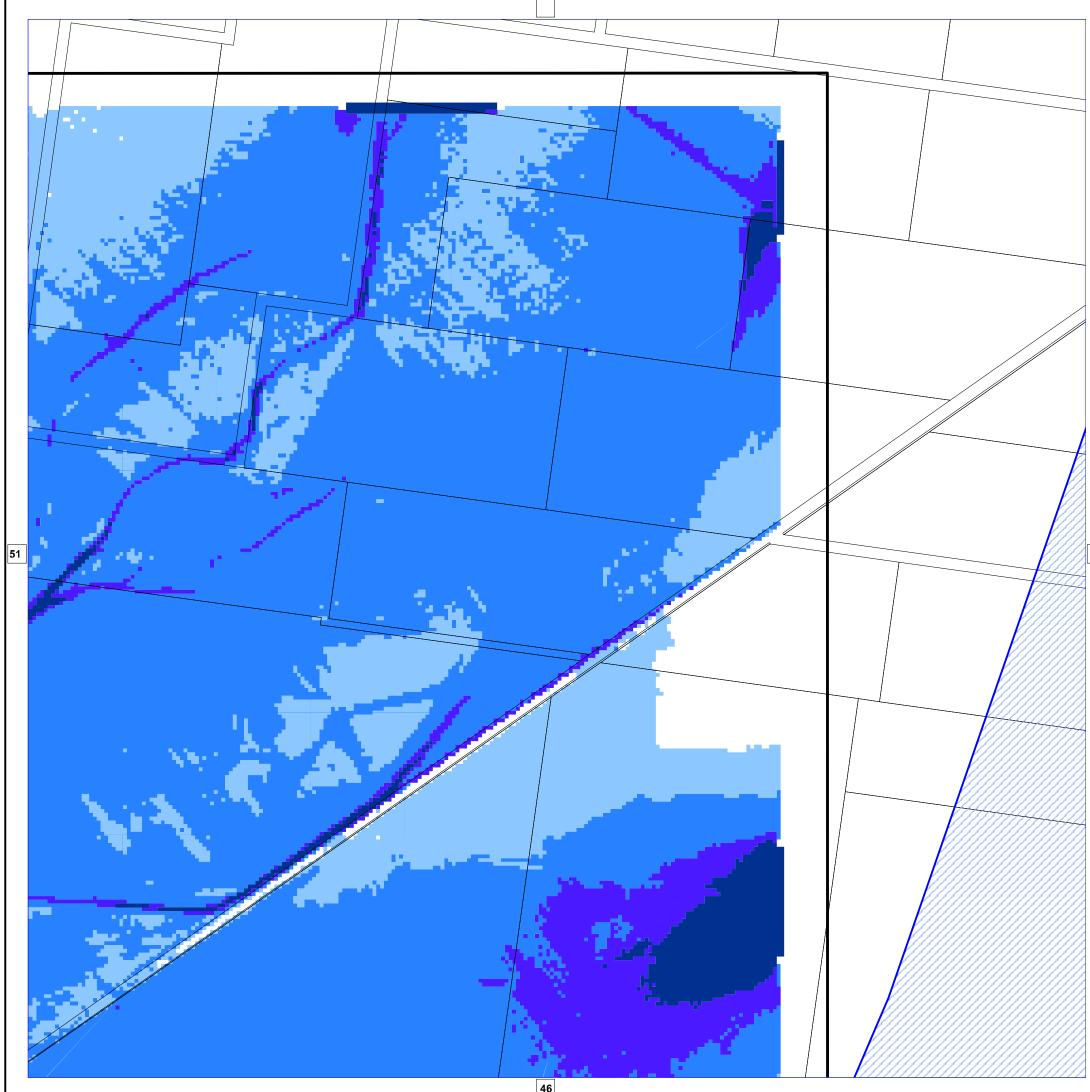
Western Downs **Regional Council**

Planning Scheme

Flood Hazard Overlay Map (OM-004)







Western Downs **Regional Council**

Planning Scheme

Flood Hazard Overlay Map (OM-004)

| Leg | er | ۱d |
|-----|----|----|
| | | |

Low Flood Hazard Area (1% AEP) Medium Flood Hazard Area (1% AEP) High Flood Hazard Area (1% AEP) Extreme Flood Hazard Area (1% AEP)



Hazard Extents

Potential Flood Hazard Areas

Cadastre

Council Boundary

AEP = Annual Exceedance Probability

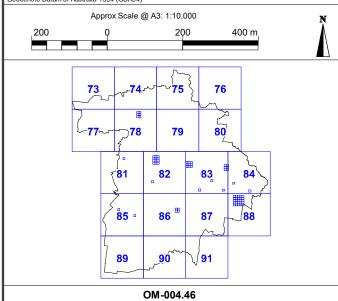
Western Downs Regional Council (C) The State of Queensland

Department of Natural Resources and Mines (DNRM) [2019]

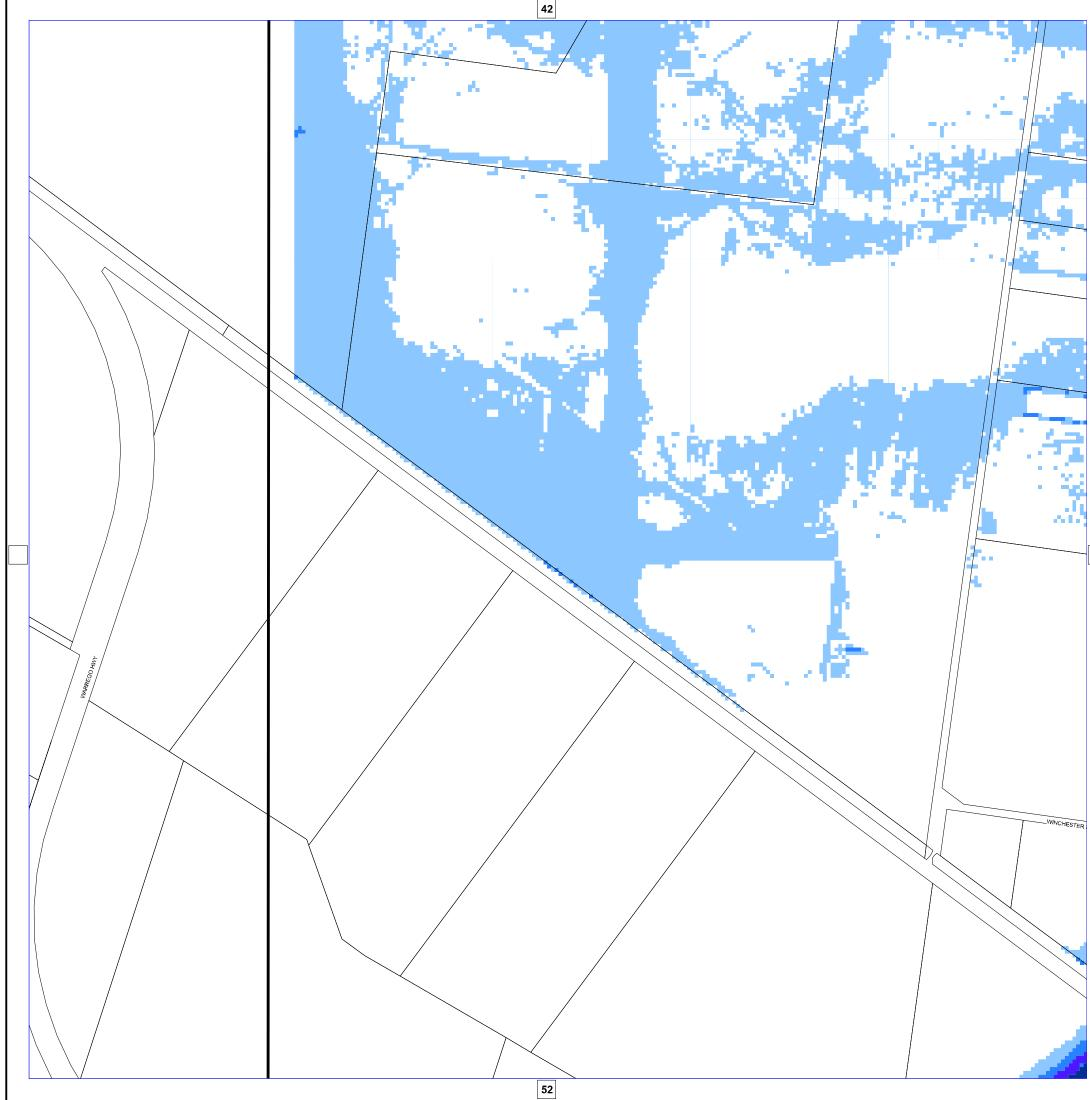
DISCLAIMER: Users of the information recorded in this document (the Information) accept all responsibility and risk associated with the use of the Information and should seek professional advice in relation to dealings with property.

Despite Department of Natural Resources and Mines (DNRM)'s best efforts, DNRM makes no representations or warranties in relation to the Information, and, to the extent permitted by law, exclude or limit all warranties relating to correctness, accuracy, reliability, completeness or currency and all liability for any direct, indirect and consequential costs, losses, damages and expenses incurred in any way (including but not limited to that arising from negligence) in connection with any use of our reliance on the Information.

Copyright Western Downs Regional Council 2019



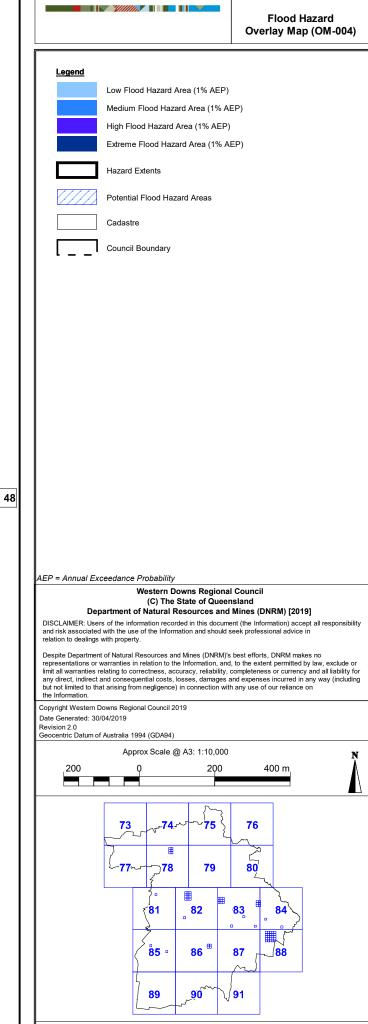




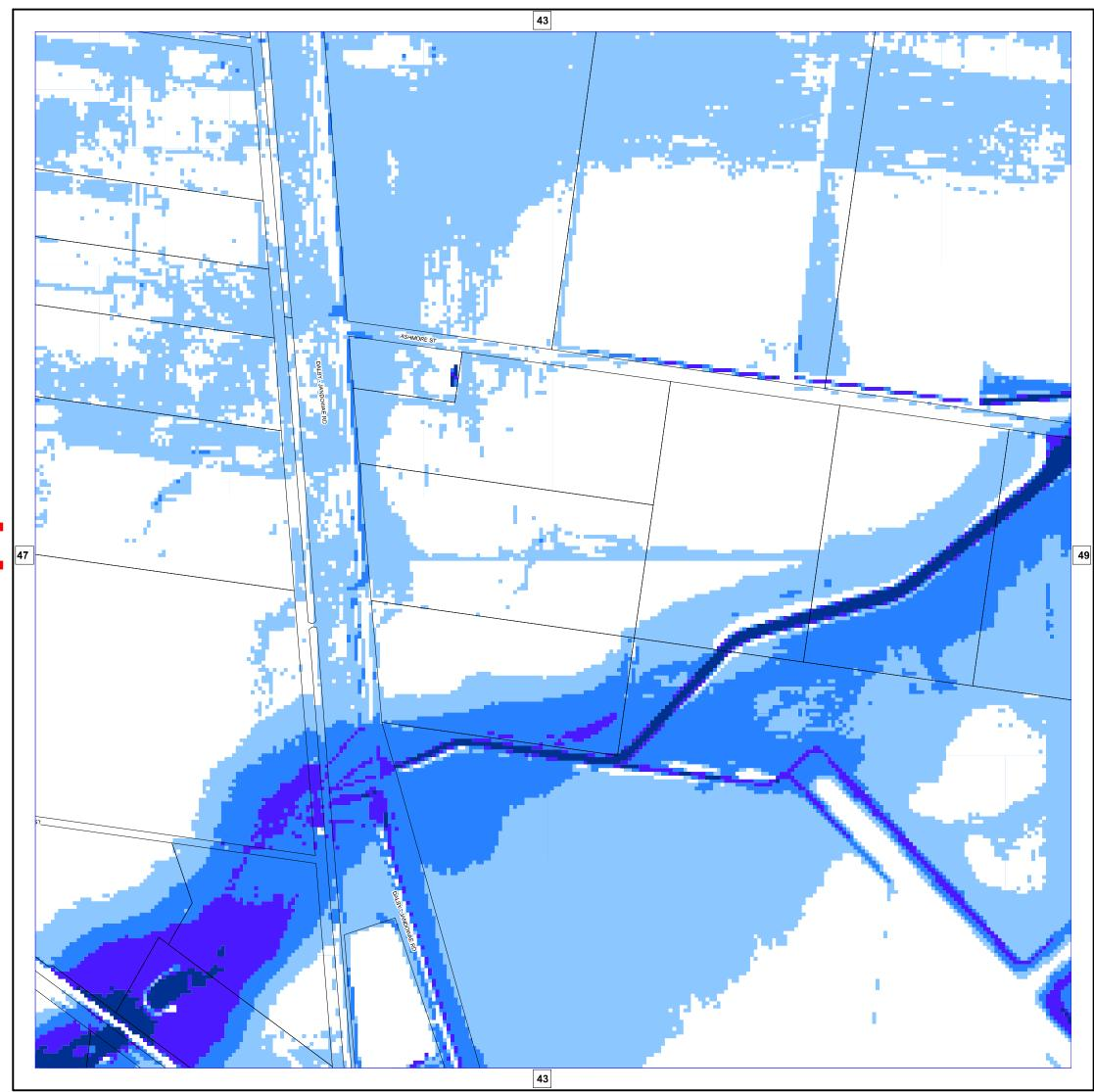
WESTERN DOWNS REGIONAL COUNCIL

Western Downs Regional Council

Planning Scheme



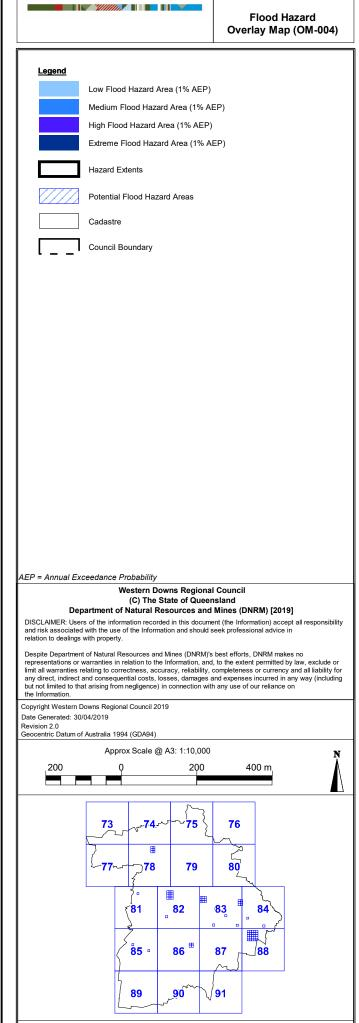
For Approva



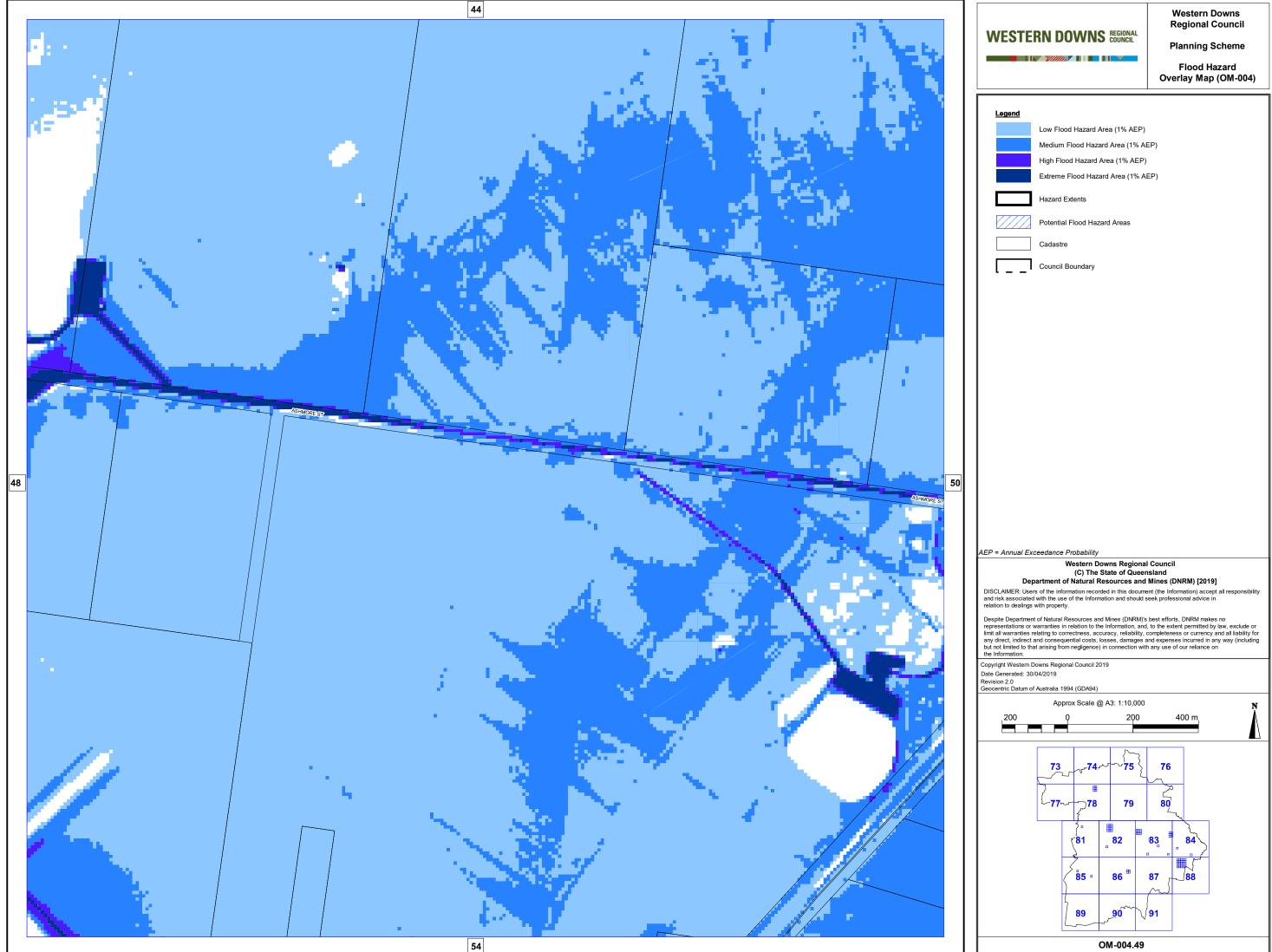


Western Downs Regional Council

Planning Scheme

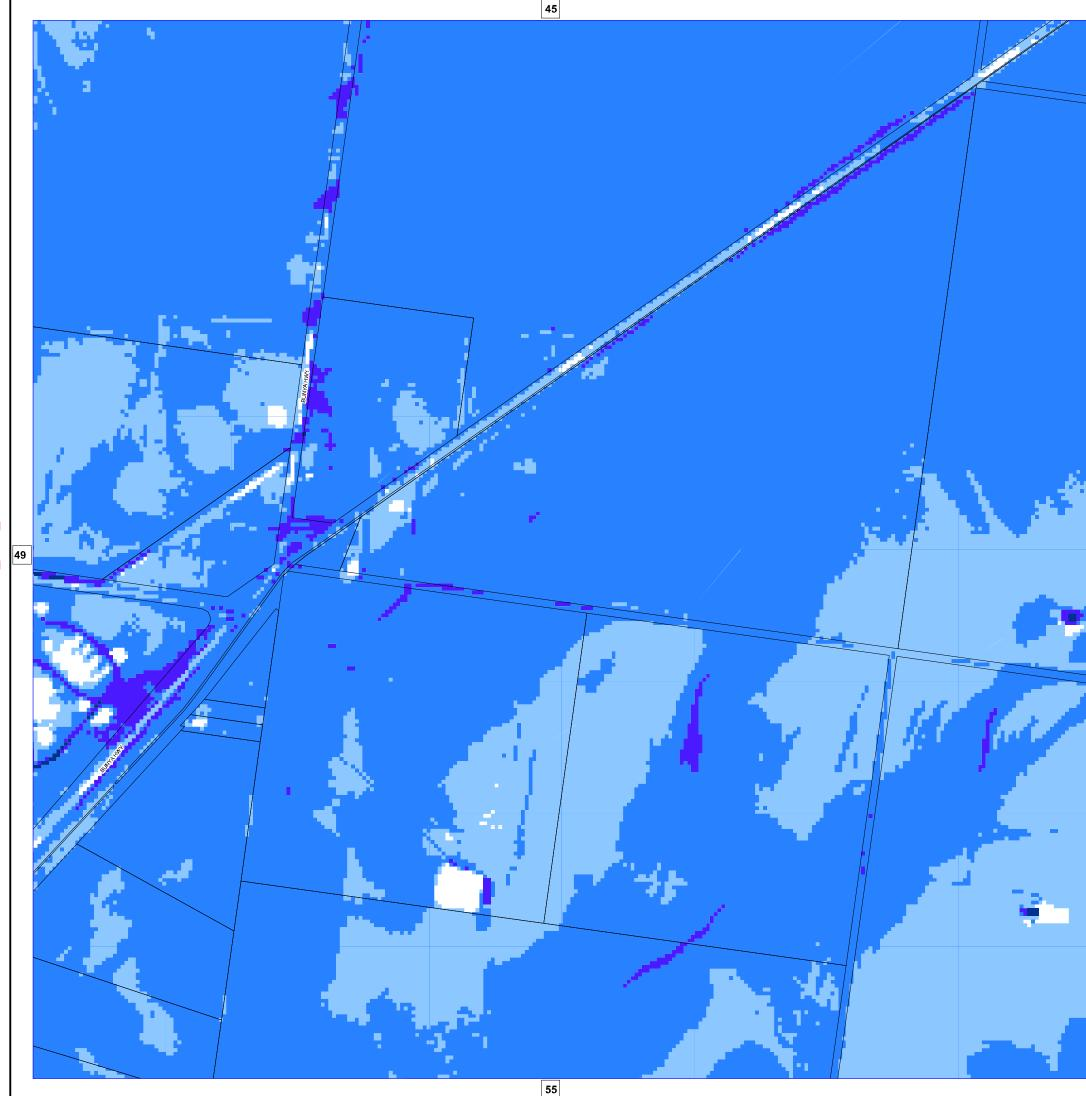


For Approva





or Approva



WESTERN DOWNS REGIONAL

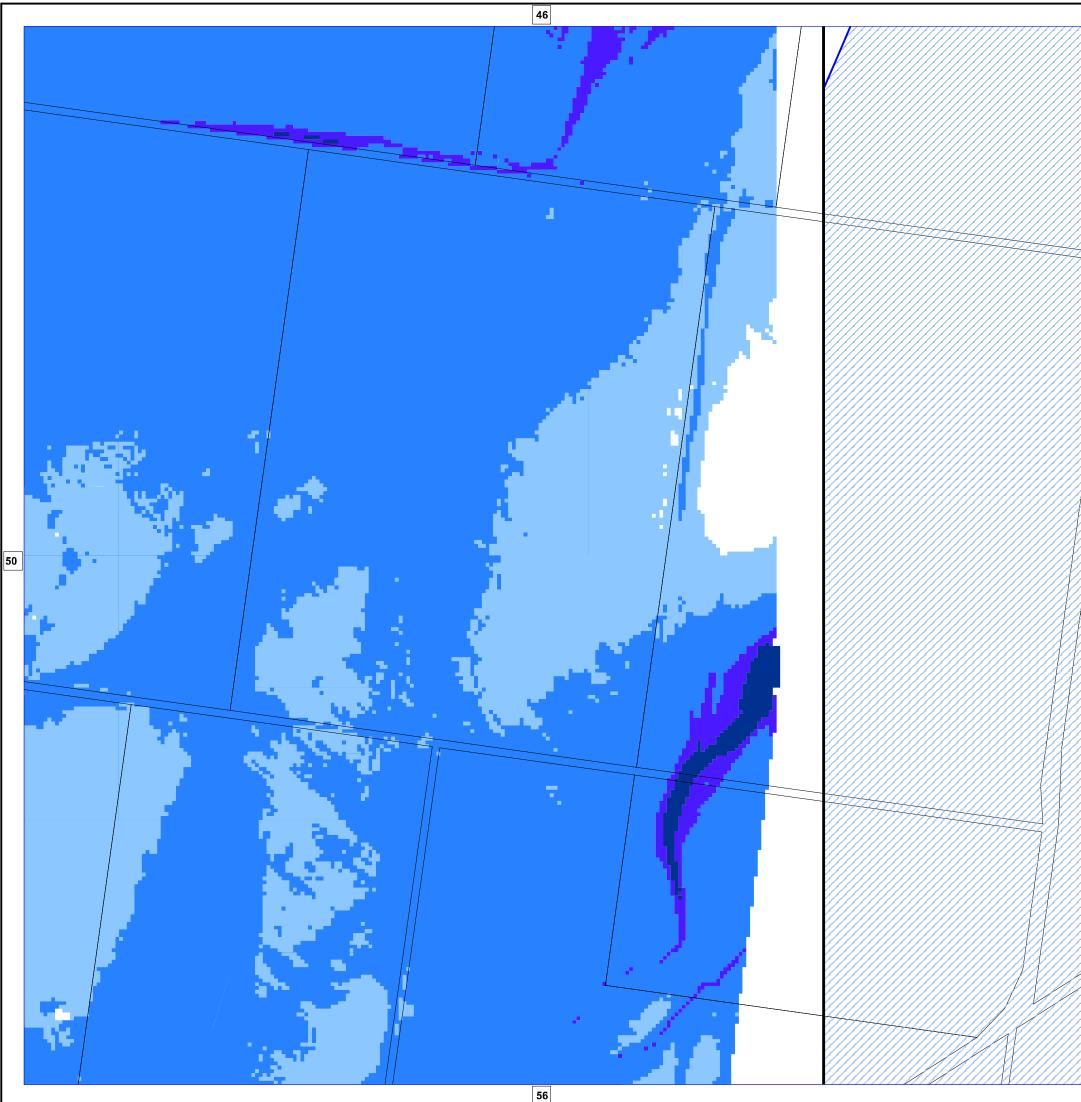
Western Downs **Regional Council**

Planning Scheme

Flood Hazard Overlay Map (OM-004)

Legend Low Flood Hazard Area (1% AEP) Medium Flood Hazard Area (1% AEP) High Flood Hazard Area (1% AEP) Extreme Flood Hazard Area (1% AEP) Hazard Extents Potential Flood Hazard Areas Cadastre Council Boundary AEP = Annual Exceedance Probability Western Downs Regional Council (C) The State of Queensland Department of Natural Resources and Mines (DNRM) [2019] DISCLAIMER: Users of the information recorded in this document (the Information) accept all responsibility and risk associated with the use of the Information and should seek professional advice in relation to dealings with property. Despite Department of Natural Resources and Mines (DNRM)'s best efforts, DNRM makes no representations or warranties in relation to the Information, and, to the extent permitted by law, exclude or limit all warranties relating to correctness, accuracy, reliability, completeness or currency and all liability for any direct, indirect and consequential costs, losses, damages and expenses incurred in any way (including but not limited to that arising from negligence) in connection with any use of our reliance on the Information. Copyright Western Downs Regional Council 2019 Date Generated: 30/04/2019 Revision 2.0 Geocentric Datum of Australia 1994 (GDA94) Approx Scale @ A3: 1:10,000 200 400 m 200 73 76 80 79 78 ⊞ **82** 81 83 86 85 • 87 90 89 **91**





Western Downs **Regional Council**

Planning Scheme

Flood Hazard Overlay Map (OM-004)

| Leg | er | ۱d |
|-----|----|----|
| | | |

Low Flood Hazard Area (1% AEP) Medium Flood Hazard Area (1% AEP) High Flood Hazard Area (1% AEP) Extreme Flood Hazard Area (1% AEP)




Hazard Extents

Potential Flood Hazard Areas

Cadastre

Council Boundary



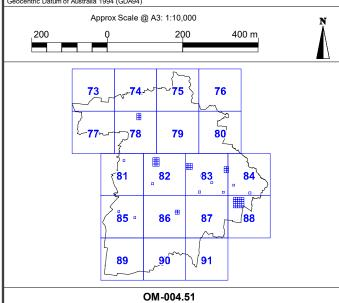
Western Downs Regional Council (C) The State of Queensland

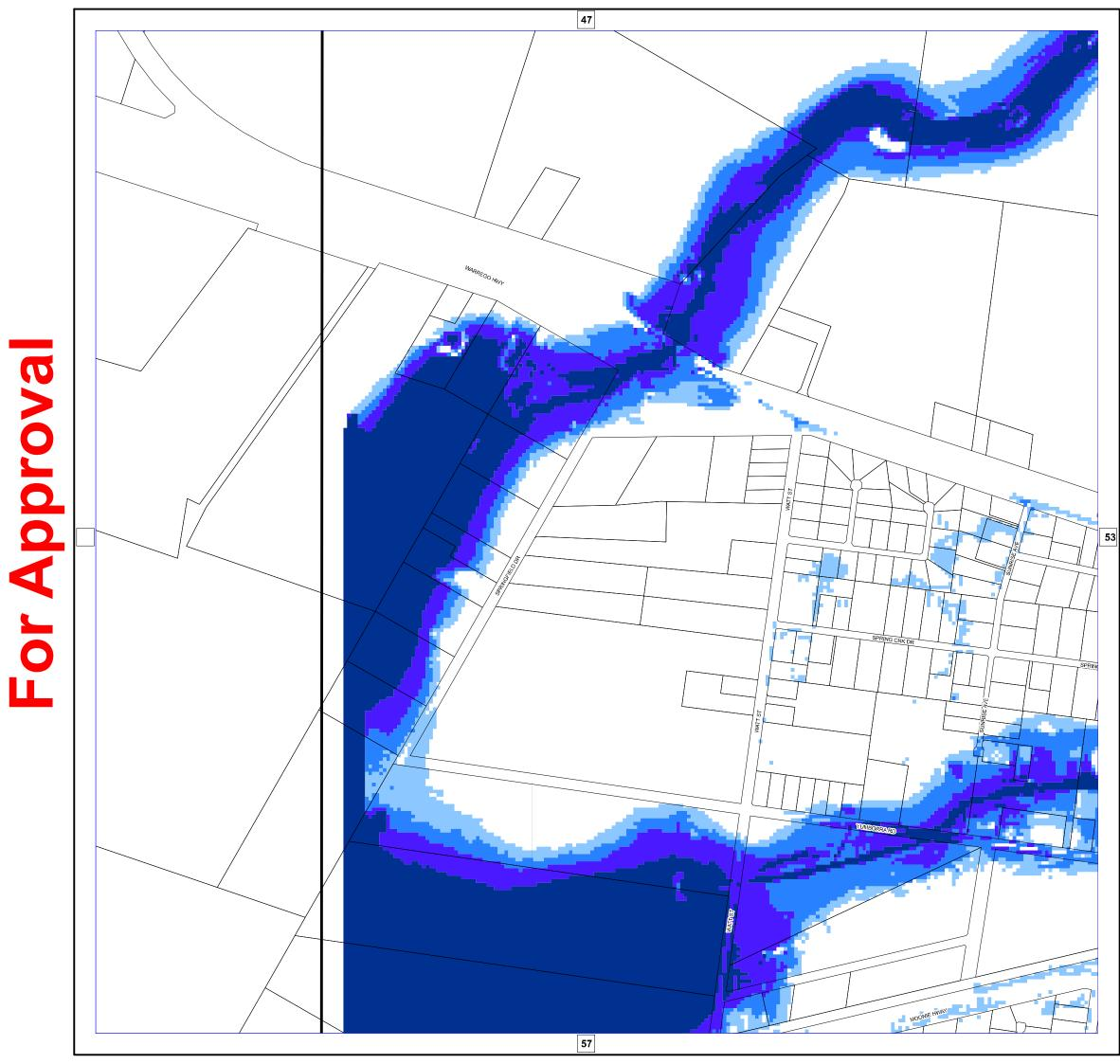
Department of Natural Resources and Mines (DNRM) [2019]

DISCLAIMER: Users of the information recorded in this document (the Information) accept all responsibility and risk associated with the use of the Information and should seek professional advice in relation to dealings with property.

Despite Department of Natural Resources and Mines (DNRM)'s best efforts, DNRM makes no representations or warranties in relation to the Information, and, to the extent permitted by law, exclude or limit all warranties relating to correctness, accuracy, reliability, completeness or currency and all liability for any direct, indirect and consequential costs, losses, damages and expenses incurred in any way (including but not limited to that arising from negligence) in connection with any use of our reliance on the Information.

Copyright Western Downs Regional Council 2019





Western Downs Regional Council

| VVENIE | RN DOWNS REGIONAL | Regional Council |
|--|---|---|
| | | Planning Scheme |
| | | Flood Hazard Overlay Map (OM-004) |
| Legend | | |
| | Low Flood Hazard Area (1% AEP) | |
| | Medium Flood Hazard Area (1% A | EP) |
| | High Flood Hazard Area (1% AEP) |) |
| | Extreme Flood Hazard Area (1% A | EP) |
| | Hazard Extents | |
| | Potential Flood Hazard Areas | |
| | Cadastre | |
| | Council Boundary | |
| | | |
| | | |
| | | |
| | | |
| | | |
| | | |
| | | |
| | | |
| | | |
| | | |
| | | |
| | | |
| | | |
| | | |
| | | |
| | | |
| | | |
| | | |
| | | |
| AEP = Annual Ex | ceedance Probability Western Downs Regiona | I Council |
| | Western Downs Regiona (C) The State of Queer | nsland |
| Dep DISCLAIMER: User | Western Downs Regiona (C) The State of Queen partment of Natural Resources and s of the information recorded in this docum | nsland I Mines (DNRM) [2019] ent (the Information) accept all responsibi |
| Dep DISCLAIMER: User | Western Downs Regiona (C) The State of Queen partment of Natural Resources and s of the information recorded in this docum with the use of the Information and should | nsland I Mines (DNRM) [2019] ent (the Information) accept all responsibi |
| Dep DISCLAIMER: User and risk associated relation to dealings Despite Departmen | Western Downs Regiona (C) The State of Queen partment of Natural Resources and s of the information recorded in this docum with the use of the Information and should with property. t of Natural Resources and Mines (DNRM)s | nsland Mines (DNRM) [2019] ent (the Information) accept all responsibi seek professional advice in s best efforts, DNRM makes no |
| Dep DISCLAIMER: User and risk associated relation to dealings Despite Departmen representations or v limit all warranties n | Western Downs Regiona (C) The State of Queen partment of Natural Resources and s of the information recorded in this docum with the use of the Information and should : with property. t of Natural Resources and Mines (DNRM)'s warranties in relation to the Information, and eating to correctness, accuracy, reliability, | Instand Mines (DNRM) [2019] ent (the information) accept all responsibil seek professional advice in best efforts, DNRM makes no t, to the extent permitted by law, exclude (completeness or currency and all liability |
| DISCLAIMER: User and risk associated relation to dealings Despite Departmen representations or v limit all warranties r any direct, indirect but not limited to the | Western Downs Regiona (C) The State of Queer partment of Natural Resources and s of the information recorded in this docum with the use of the Information and should s with property. t of Natural Resources and Mines (DNRM)'s warranties in relation to the Information, and | Instand Mines (DNRM) [2019] ent (the Information) accept all responsible seek professional advice in s best efforts, DNRM makes no f, to the extent permitted by law, exclude to completeness or currency and all ilability and expenses incurred in any way (includ |
| Dep DISCLAIMER: User and risk associated relation to dealings Despite Departmen representations or v limit all warranties n any direct, indirect to but not limited to tha the Information. | Western Downs Regiona (C) The State of Queen partment of Natural Resources and s of the information recorded in this docum with the use of the Information and should with property. t of Natural Resources and Mines (DNRM)'s warranties in relation to the Information, and elating to correctness, accuracy, reliability, and consequential costs, losses, damages a | Insland Mines (DNRM) [2019] ent (the Information) accept all responsible seek professional advice in s best efforts, DNRM makes no t, to the extent permitted by law, exclude of completeness or currency and all ilability and expenses incurred in any way (includ) |
| Dep DISCLAIMER: User and risk associated relation to dealings Despite Departmen representations or v limit all warranties n any direct, indirect t but not limited to the the Information. Copyright Western E Date Generated: 300 | Western Downs Regiona (C) The State of Queen partment of Natural Resources and s of the information recorded in this docum with the use of the Information and should is with property. t of Natural Resources and Mines (DNRM)'s warranties in relation to the Information, and leating to correctness, accuracy, reliability, and consequential costs, losses, damages is at arising from negligence) in connection wit bowns Regional Council 2019 | Insland Mines (DNRM) [2019] ent (the Information) accept all responsible seek professional advice in s best efforts, DNRM makes no t, to the extent permitted by law, exclude of completeness or currency and all ilability and expenses incurred in any way (includ) |
| Dep DISCLAIMER: User and risk associated relation to dealings Despite Departmen irmit all warranties n any direct, indirect i but not limited to the the Information. Copyright Western E Date Generated: 30, Revision 2.0 | Western Downs Regiona (C) The State of Queen partment of Natural Resources and s of the information recorded in this docum with the use of the Information and should is with property. t of Natural Resources and Mines (DNRM)'s warranties in relation to the Information, and leating to correctness, accuracy, reliability, and consequential costs, losses, damages is at arising from negligence) in connection wit bowns Regional Council 2019 | Insland Mines (DNRM) [2019] ent (the Information) accept all responsible seek professional advice in s best efforts, DNRM makes no t, to the extent permitted by law, exclude of completeness or currency and all ilability and expenses incurred in any way (includ) |
| Dep DISCLAIMER: User and risk associated relation to dealings Despite Departmen representations or v limit all warranties n any direct, indirect a but not limited to the the Information. Copyright Western E Date Generated: 30, Revision 2.0 | Western Downs Regiona (C) The State of Queen partment of Natural Resources and s of the information recorded in this docum with the use of the Information and should i with property. t of Natural Resources and Mines (DNRM)'s warranties in relation to the Information, and lating to correctness, accuracy, reliability, and consequential costs, losses, damages is at arising from negligence) in connection wit powns Regional Council 2019 (04/2019 | Instand Mines (DNRM) [2019] ent (the Information) accept all responsibils seek professional advice in s best efforts, DNRM makes no t, to the extent permitted by law, exclude c completeness or currency and all liability and expenses incurred in any way (includid h any use of our reliance on |
| Dep DISCLAIMER: User and risk associated relation to dealings Despite Departmen representations or v limit all warranties n any direct, indirect a but not limited to the the Information. Copyright Western E Date Generated: 30, Revision 2.0 | Western Downs Regiona (C) The State of Queen partment of Natural Resources and s of the information recorded in this docum with the use of the Information and should i with property. t of Natural Resources and Mines (DNRM)'s warranties in relation to the Information, and elating to correctness, accuracy, reliability, and consequential costs, Iosses, damages i at arising from negligence) in connection wit bowns Regional Council 2019 (04/2019 Australia 1994 (GDA94) | Instand Mines (DNRM) [2019] ent (the Information) accept all responsibilis seek professional advice in s best efforts, DNRM makes no t, to the extent permitted by law, exclude c completeness or currency and all liability f and expenses incurred in any way (includit |
| Dep DISCLAIMER: User and risk associated relation to dealings Despite Departmen representations or v limit all warranties r any direct, indirect but not limited to tha the Information. Copyright Western D Date Generated: 30, Revision 2.0 Seocentric Datum of | Western Downs Regiona (C) The State of Queen bartment of Natural Resources and s of the information recorded in this docum with the use of the Information and should s with property. t of Natural Resources and Mines (DNRM)'s warranties in relation to the Information, and elating to correctness, accuracy, reliability, and consequential costs, losses, damages : at arising from negligence) in connection wit towns Regional Council 2019 (04/2019 Australia 1994 (GDA94) Approx Scale @ A3: 1:10,000 | Instand Mines (DNRM) [2019] ent (the Information) accept all responsibils seek professional advice in a best efforts, DNRM makes no i, to the extent permitted by law, exclude c completeness or currency and all liability and expenses incurred in any way (includid h any use of our reliance on |
| Dep DISCLAIMER: User and risk associated relation to dealings Despite Departmen representations or v limit all warranties r any direct, indirect but not limited to tha the Information. Copyright Western D Date Generated: 30, Revision 2.0 Seocentric Datum of | Western Downs Regiona (C) The State of Queen bartment of Natural Resources and s of the information recorded in this docum with the use of the Information and should s with property. t of Natural Resources and Mines (DNRM)'s warranties in relation to the Information, and elating to correctness, accuracy, reliability, and consequential costs, losses, damages : at arising from negligence) in connection wit towns Regional Council 2019 (04/2019 Australia 1994 (GDA94) Approx Scale @ A3: 1:10,000 | Instand Mines (DNRM) [2019] ent (the Information) accept all responsibils seek professional advice in a best efforts, DNRM makes no i, to the extent permitted by law, exclude c completeness or currency and all liability and expenses incurred in any way (includid h any use of our reliance on |
| Dep DISCLAIMER: User and risk associated relation to dealings Despite Departmen representations or v limit all warranties r any direct, indirect but not limited to tha the Information. Copyright Western D Date Generated: 30, Revision 2.0 Seocentric Datum of | Western Downs Regiona (C) The State of Queen partment of Natural Resources and s of the information recorded in this docum with the use of the Information and should s with property. t of Natural Resources and Mines (DNRM)'s warranties in relation to the Information, and leating to correctness, accuracy, reliability, and consequential costs, losses, damages i at arising from negligence) in connection with bowns Regional Council 2019 (04/2019 Approx Scale @ A3: 1:10,000 0 200 | Instand Mines (DNRM) [2019] ent (the Information) accept all responsibiliseek professional advice in s best efforts, DNRM makes no i, to the extent permitted by law, exclude c completeness or currency and all liability and expenses incurred in any way (includi h any use of our reliance on |
| Dep DISCLAIMER: User and risk associated relation to dealings Despite Departme representations or v limit all warranties r any direct, indirect but not limited to that the Information. Sopyright Western D Jate Generated: 30, Revision 2.0 Seocentric Datum of | Western Downs Regiona (C) The State of Queer partment of Natural Resources and s of the information recorded in this docum with the use of the Information and should i with property. t of Natural Resources and Mines (DNRM)'s warranties in relation to the Information, and elating to correctness, accuracy, reliability, and consequential costs, losses, damages i at arising from negligence) in connection wit towns Regional Council 2019 (04/2019 Approx Scale @ A3: 1:10,000 0 200 | Instand Mines (DNRM) [2019] ent (the Information) accept all responsible seek professional advice in a best efforts, DNRM makes no 1, to the extent permitted by law, exclude of completeness or currency and all liability and expenses incurred in any way (includ h any use of our reliance on 400 m |
| Dep DISCLAIMER: User and risk associated relation to dealings Despite Departme representations or v limit all warranties r any direct, indirect but not limited to that the Information. Sopyright Western D Jate Generated: 30, Revision 2.0 Seocentric Datum of | Western Downs Regiona (C) The State of Queen partment of Natural Resources and s of the information recorded in this docum with the use of the Information and should s with property. t of Natural Resources and Mines (DNRM)'s warranties in relation to the Information, and leating to correctness, accuracy, reliability, and consequential costs, losses, damages i at arising from negligence) in connection with bowns Regional Council 2019 (04/2019 Approx Scale @ A3: 1:10,000 0 200 | Instand Mines (DNRM) [2019] ent (the Information) accept all responsible seek professional advice in a best efforts, DNRM makes no 1, to the extent permitted by law, exclude of completeness or currency and all liability and expenses incurred in any way (includi h any use of our reliance on 400 m |

OM-004.52

86

90

H 82

83

87

\/91

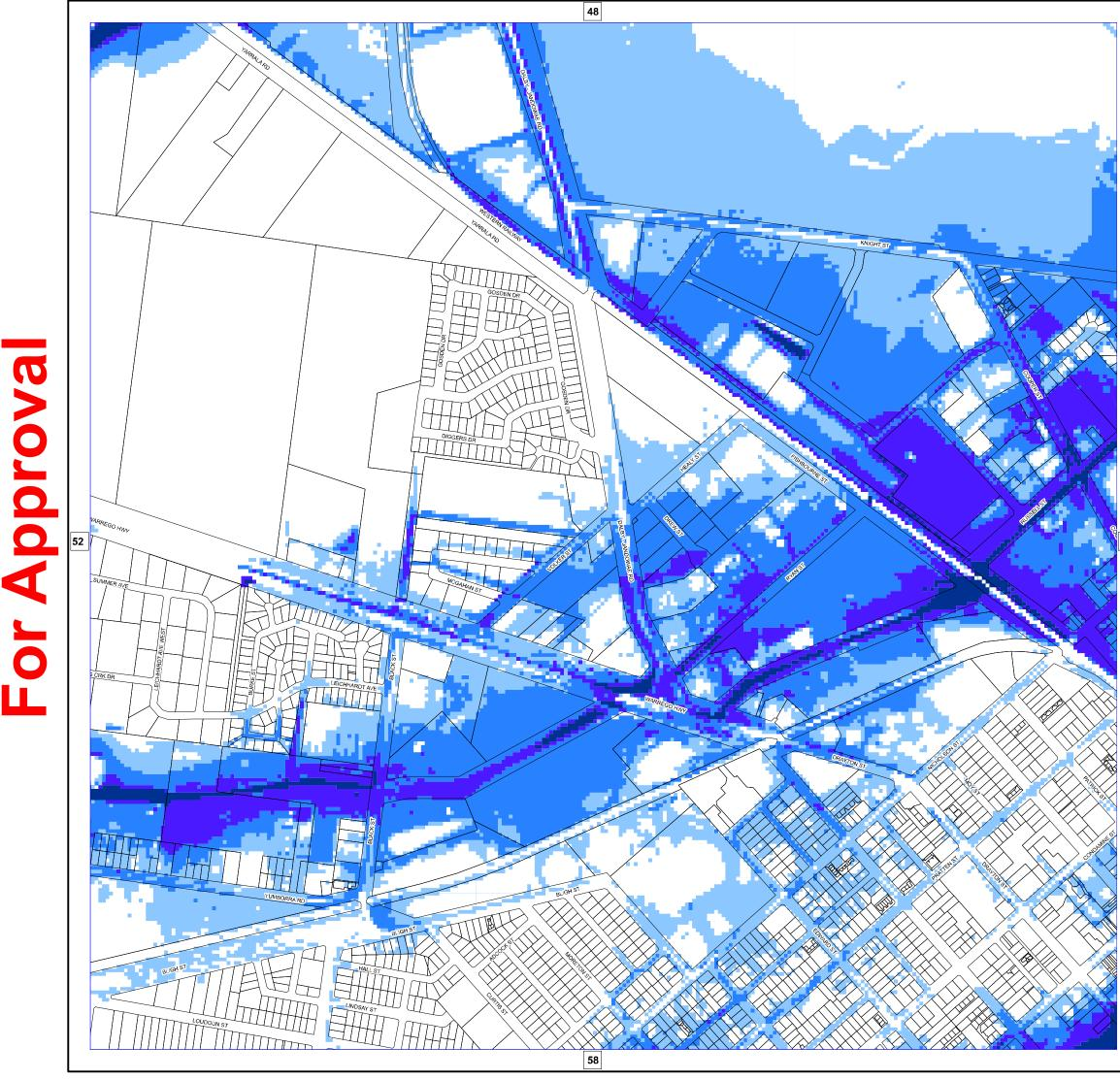
84

188

81

85 ·

89



Western Downs **Regional Council**

Planning Scheme

Flood Hazard Overlay Map (OM-004)



Low Flood Hazard Area (1% AEP) Medium Flood Hazard Area (1% AEP) High Flood Hazard Area (1% AEP) Extreme Flood Hazard Area (1% AEP)



Hazard Extents

Potential Flood Hazard Areas

Cadastre

Council Boundary



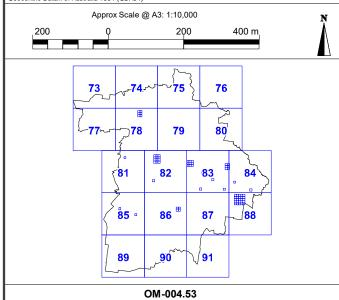
AEP = Annual Exceedance Probability

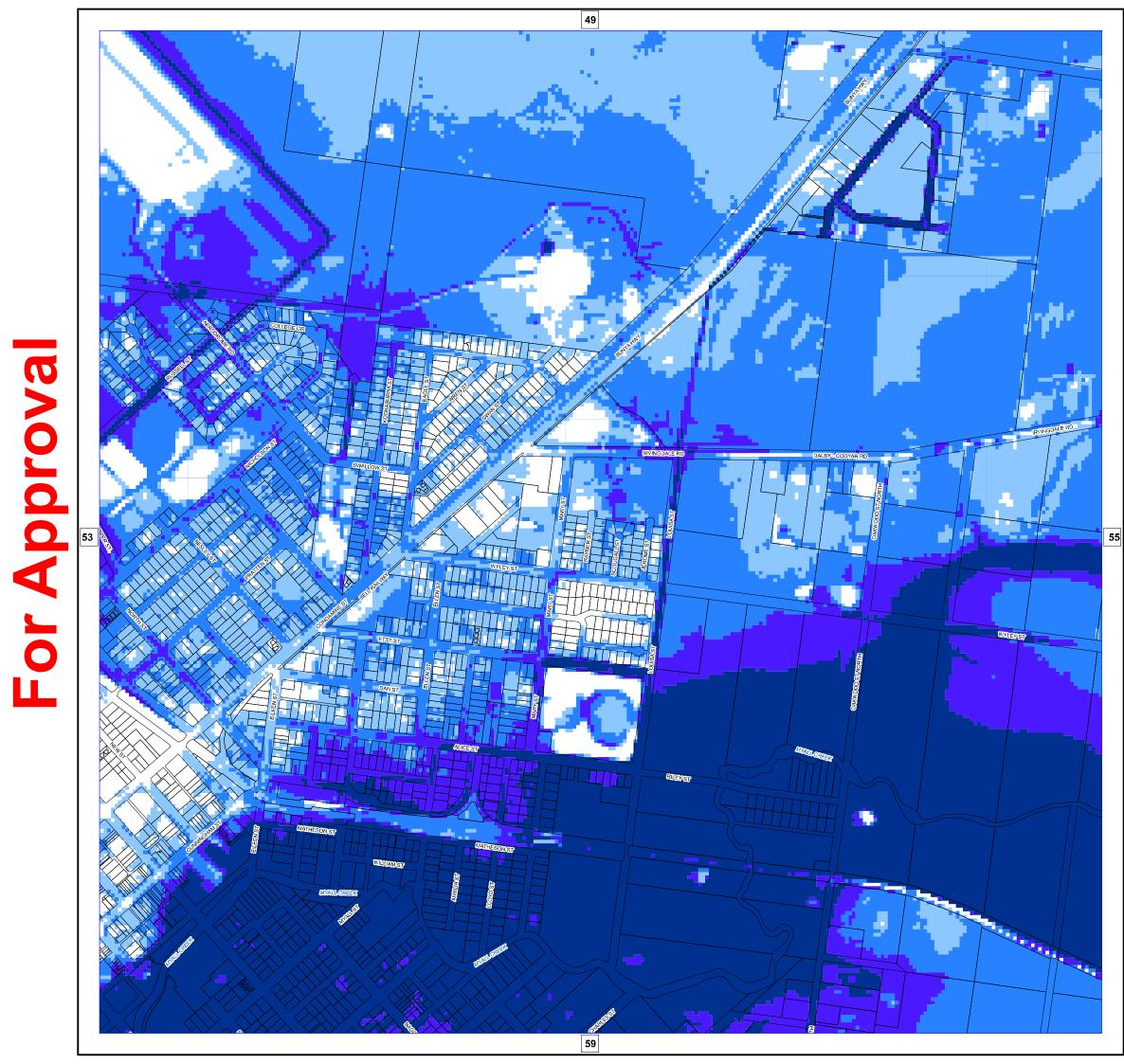
Western Downs Regional Council (C) The State of Queensland Department of Natural Resources and Mines (DNRM) [2019]

DISCLAIMER: Users of the information recorded in this document (the Information) accept all responsibility and risk associated with the use of the Information and should seek professional advice in relation to dealings with property.

Despite Department of Natural Resources and Mines (DNRM)'s best efforts, DNRM makes no representations or warranties in relation to the Information, and, to the extent permitted by law, exclude or limit all warranties relating to correctness, accuracy, reliability, completeness or currency and all liability for any direct, indirect and consequential costs, losses, damages and expenses incurred in any way (including but not limited to that arising from negligence) in connection with any use of our reliance on the Information.

Copyright Western Downs Regional Council 2019

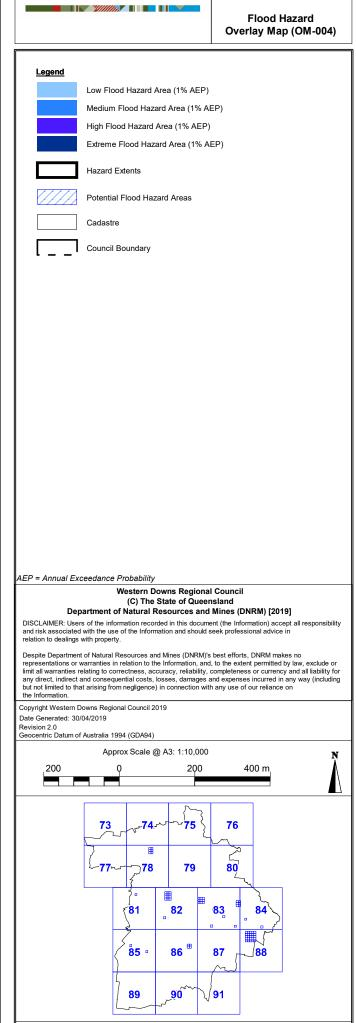




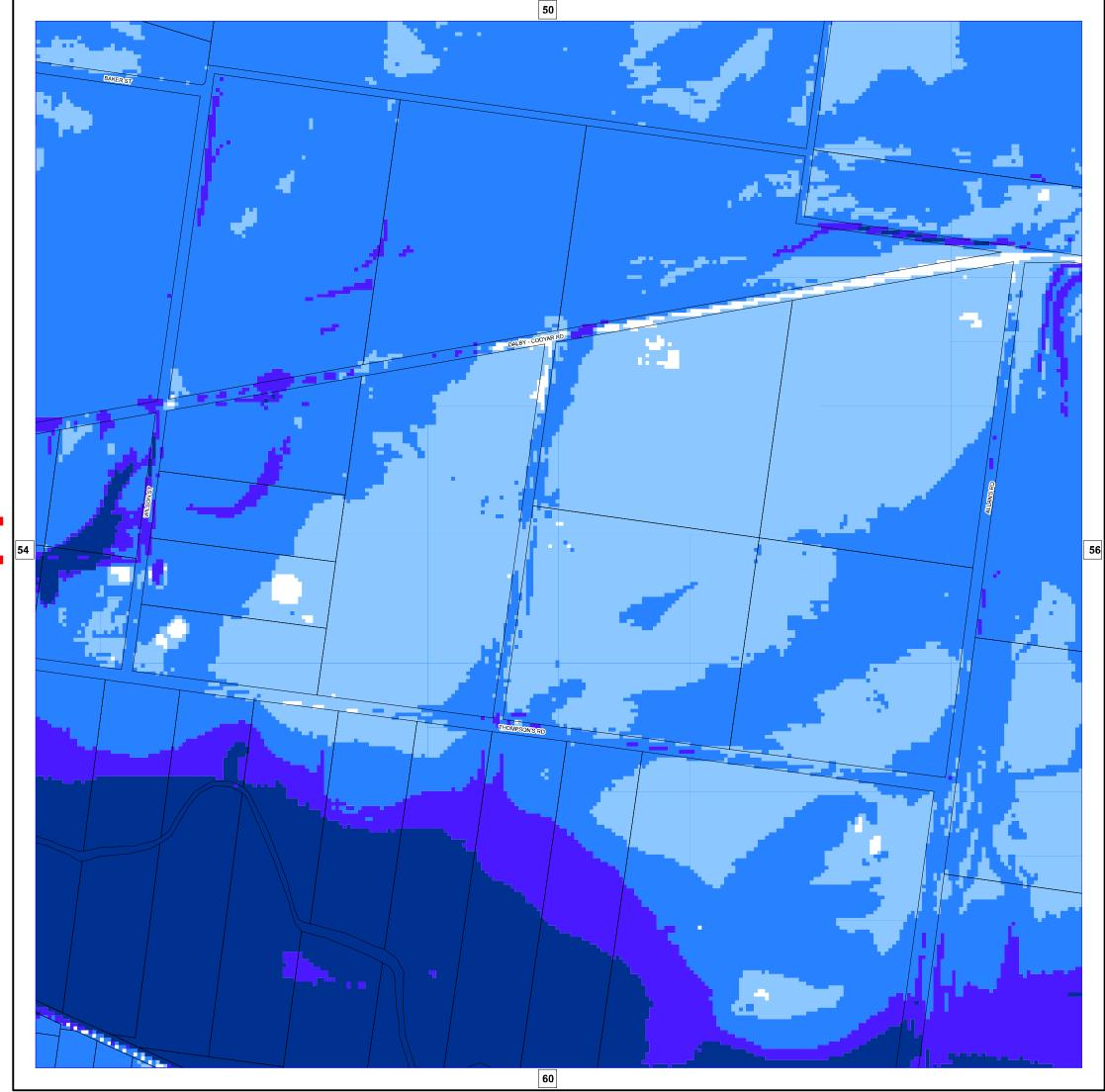
WESTERN DOWNS REGIONAL COUNCIL

Western Downs Regional Council

Planning Scheme



- Approva Б LĽ

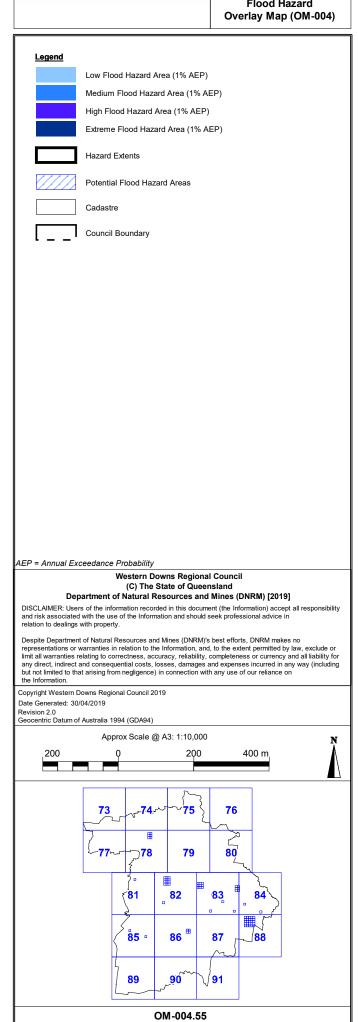


WESTERN DOWNS REGIONAL

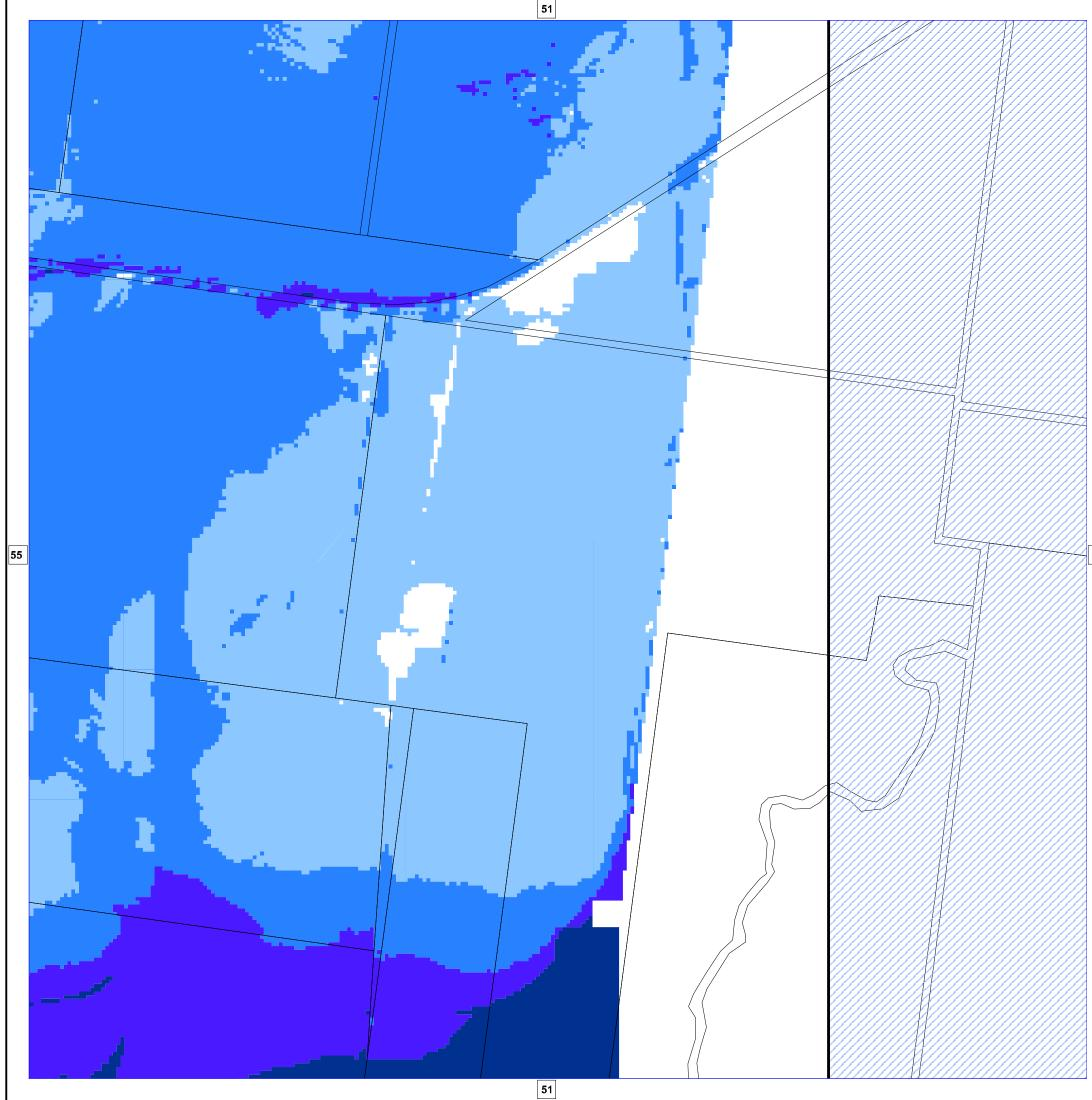
Western Downs **Regional Council**

Planning Scheme

Flood Hazard Overlay Map (OM-004)







Western Downs **Regional Council**

Planning Scheme

Flood Hazard Overlay Map (OM-004)

| Leg | er | ۱d |
|-----|----|----|
| | | |

Low Flood Hazard Area (1% AEP) Medium Flood Hazard Area (1% AEP) High Flood Hazard Area (1% AEP) Extreme Flood Hazard Area (1% AEP)



Hazard Extents

Potential Flood Hazard Areas

Cadastre

Council Boundary

AEP = Annual Exceedance Probability

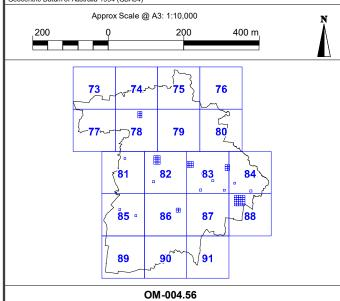
Western Downs Regional Council (C) The State of Queensland

Department of Natural Resources and Mines (DNRM) [2019]

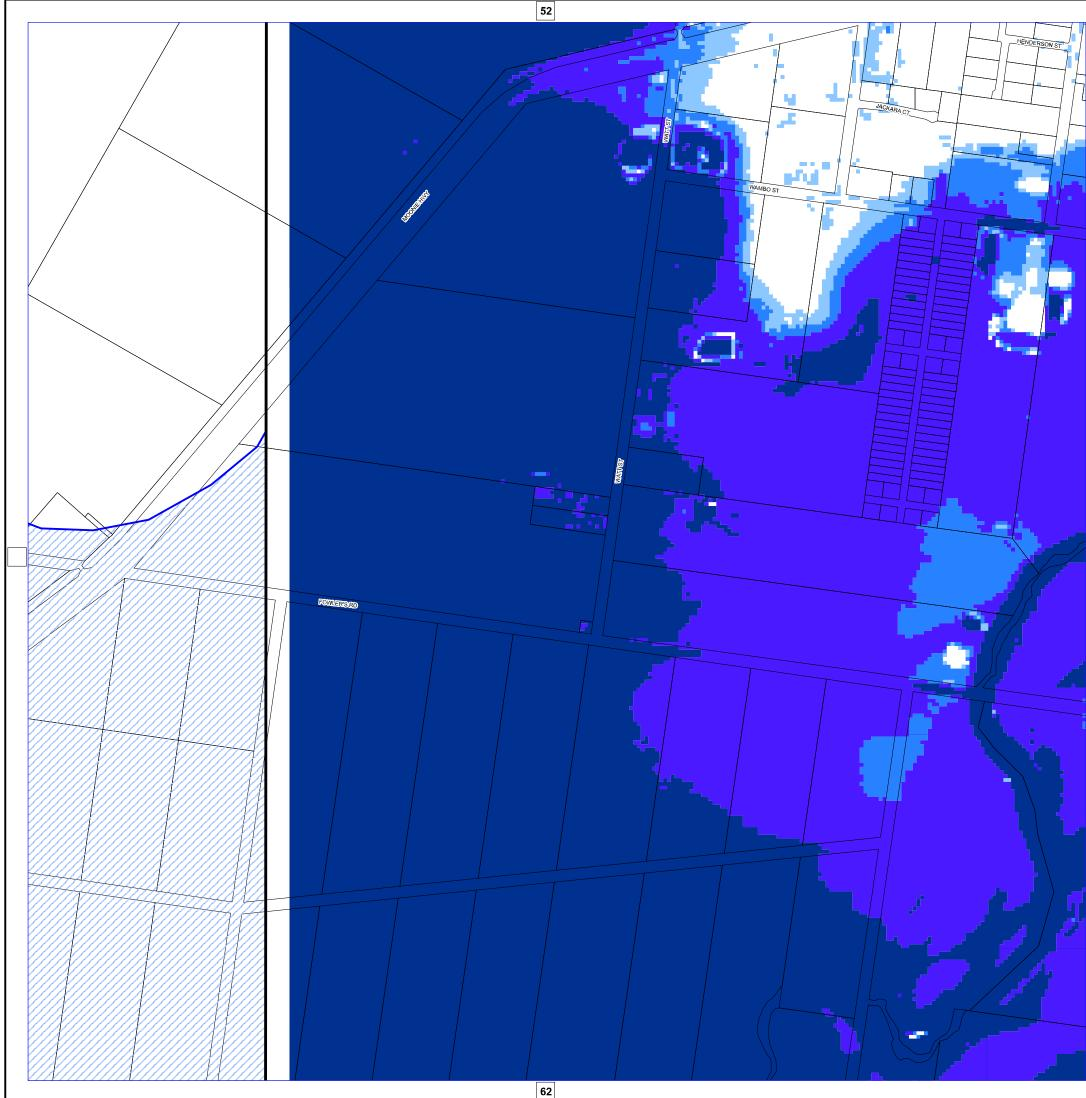
DISCLAIMER: Users of the information recorded in this document (the Information) accept all responsibility and risk associated with the use of the Information and should seek professional advice in relation to dealings with property.

Despite Department of Natural Resources and Mines (DNRM)'s best efforts, DNRM makes no representations or warranties in relation to the Information, and, to the extent permitted by law, exclude or limit all warranties relating to correctness, accuracy, reliability, completeness or currency and all liability for any direct, indirect and consequential costs, losses, damages and expenses incurred in any way (including but not limited to that arising from negligence) in connection with any use of our reliance on the Information.

Copyright Western Downs Regional Council 2019







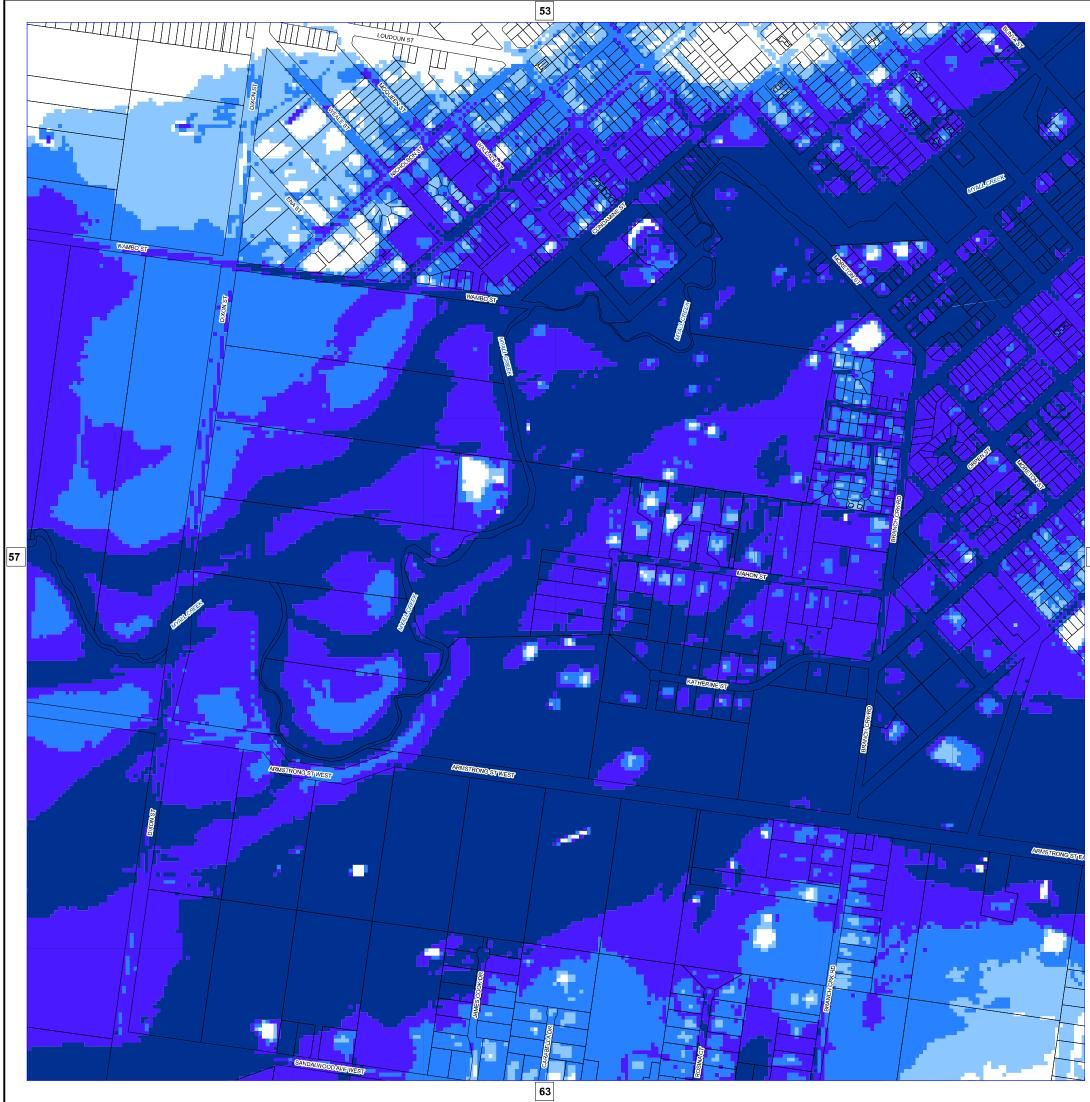


Western Downs Regional Council

Planning Scheme

Flood Hazard Overlay Map (OM-004) Legend Low Flood Hazard Area (1% AEP) Medium Flood Hazard Area (1% AEP) High Flood Hazard Area (1% AEP) Extreme Flood Hazard Area (1% AEP) Hazard Extents Potential Flood Hazard Areas Cadastre Council Boundary 58 AEP = Annual Exceedance Probability Western Downs Regional Council (C) The State of Queensland Department of Natural Resources and Mines (DNRM) [2019] DISCLAIMER: Users of the information recorded in this document (the Information) accept all responsibility and risk associated with the use of the Information and should seek professional advice in relation to dealings with property. Despite Department of Natural Resources and Mines (DNRM)'s best efforts, DNRM makes no representations or warranties in relation to the Information, and, to the extent permitted by law, exclude or limit all warranties relating to correctness, accuracy, reliability, completeness or currency and all liability for any direct, indirect and consequential costs, losses, damages and expenses incurred in any way (including but not limited to that arising from negligence) in connection with any use of our reliance on the Information. Copyright Western Downs Regional Council 2019 Date Generated: 30/04/2019 Revision 2.0 Geocentric Datum of Australia 1994 (GDA94) Approx Scale @ A3: 1:10,000 200 400 m 200 0 73 ʻ**7**5 76 80 79 78 -77-⊞ **82** 83 **18** 84 86 85 • 87 188 90 89 ****/91





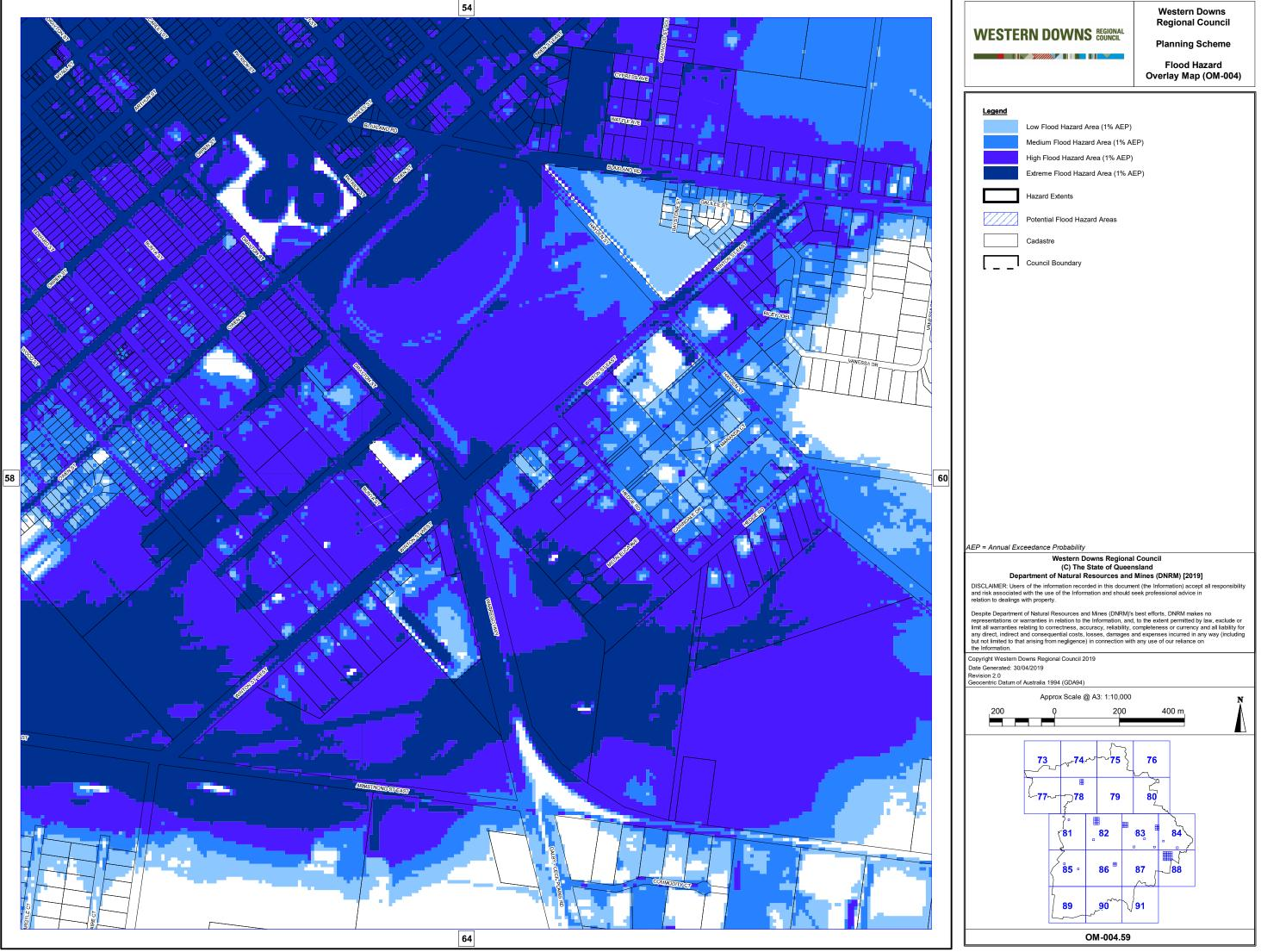


Western Downs Regional Council

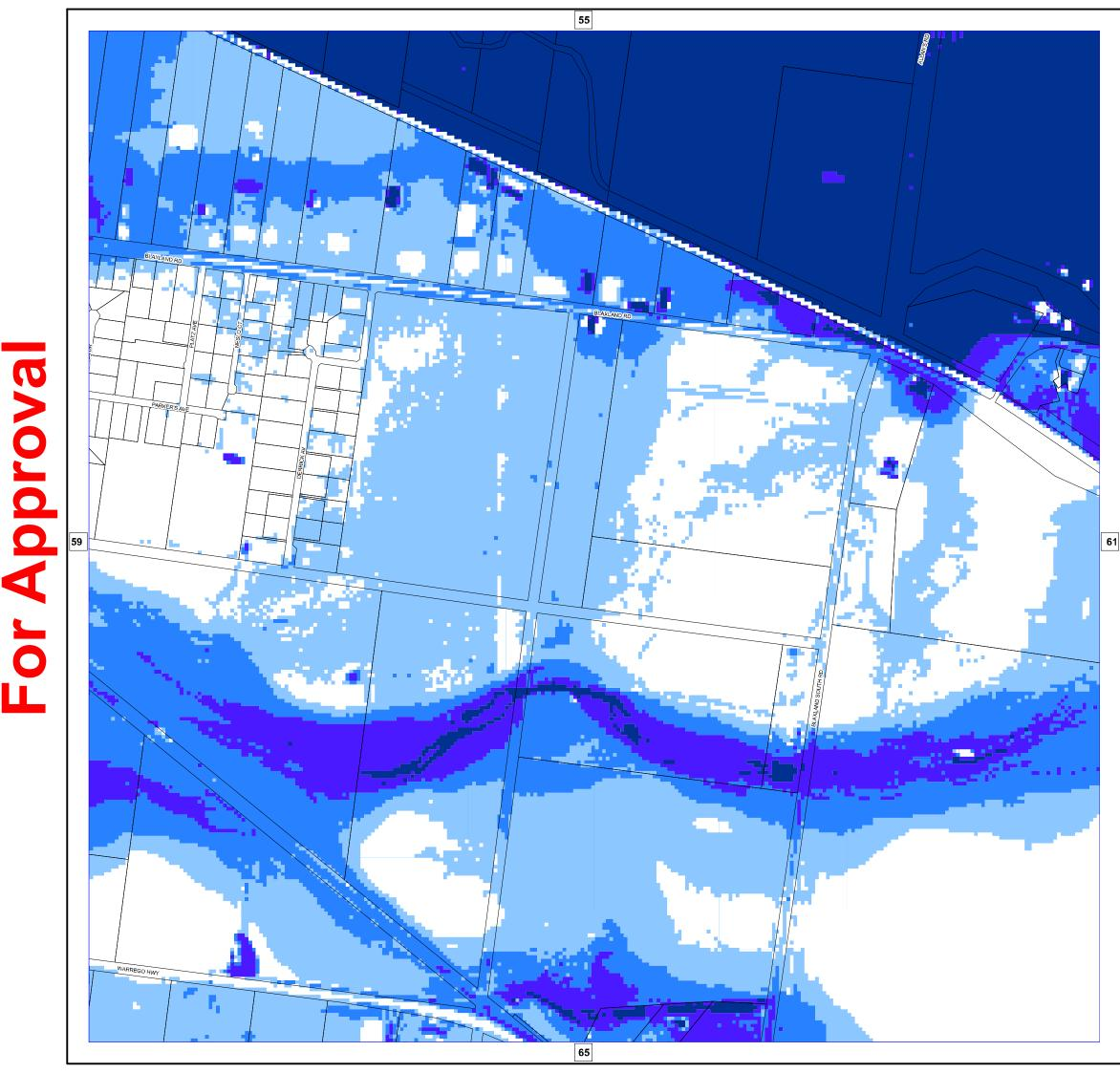
Planning Scheme

Flood Hazard Overlay Map (OM-004) Legend Low Flood Hazard Area (1% AEP) Medium Flood Hazard Area (1% AEP) High Flood Hazard Area (1% AEP) Extreme Flood Hazard Area (1% AEP) Hazard Extents Potential Flood Hazard Areas Cadastre Council Boundary AEP = Annual Exceedance Probability Western Downs Regional Council (C) The State of Queensland Department of Natural Resources and Mines (DNRM) [2019] DISCLAIMER: Users of the information recorded in this document (the Information) accept all responsibility and risk associated with the use of the Information and should seek professional advice in relation to dealings with property. Despite Department of Natural Resources and Mines (DNRM)'s best efforts, DNRM makes no representations or warranties in relation to the Information, and, to the extent permitted by law, exclude or limit all warranties relating to correctness, accuracy, reliability, completeness or currency and all liability for any direct, indirect and consequential costs, losses, damages and expenses incurred in any way (including but not limited to that arising from negligence) in connection with any use of our reliance on the Information. Copyright Western Downs Regional Council 2019 Date Generated: 30/04/2019 Revision 2.0 Geocentric Datum of Australia 1994 (GDA94) Approx Scale @ A3: 1:10,000 200 400 m 200 73 76 80 79 78 ⊞ **82** 83 81 86 85 • 87 89 90 **91**

For Approva

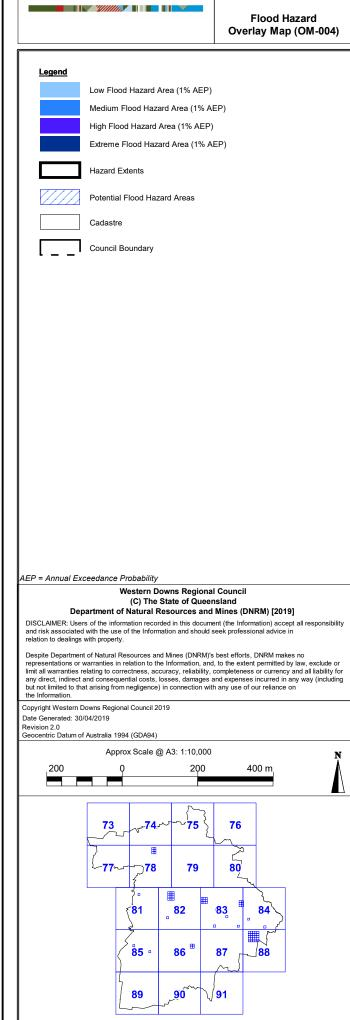




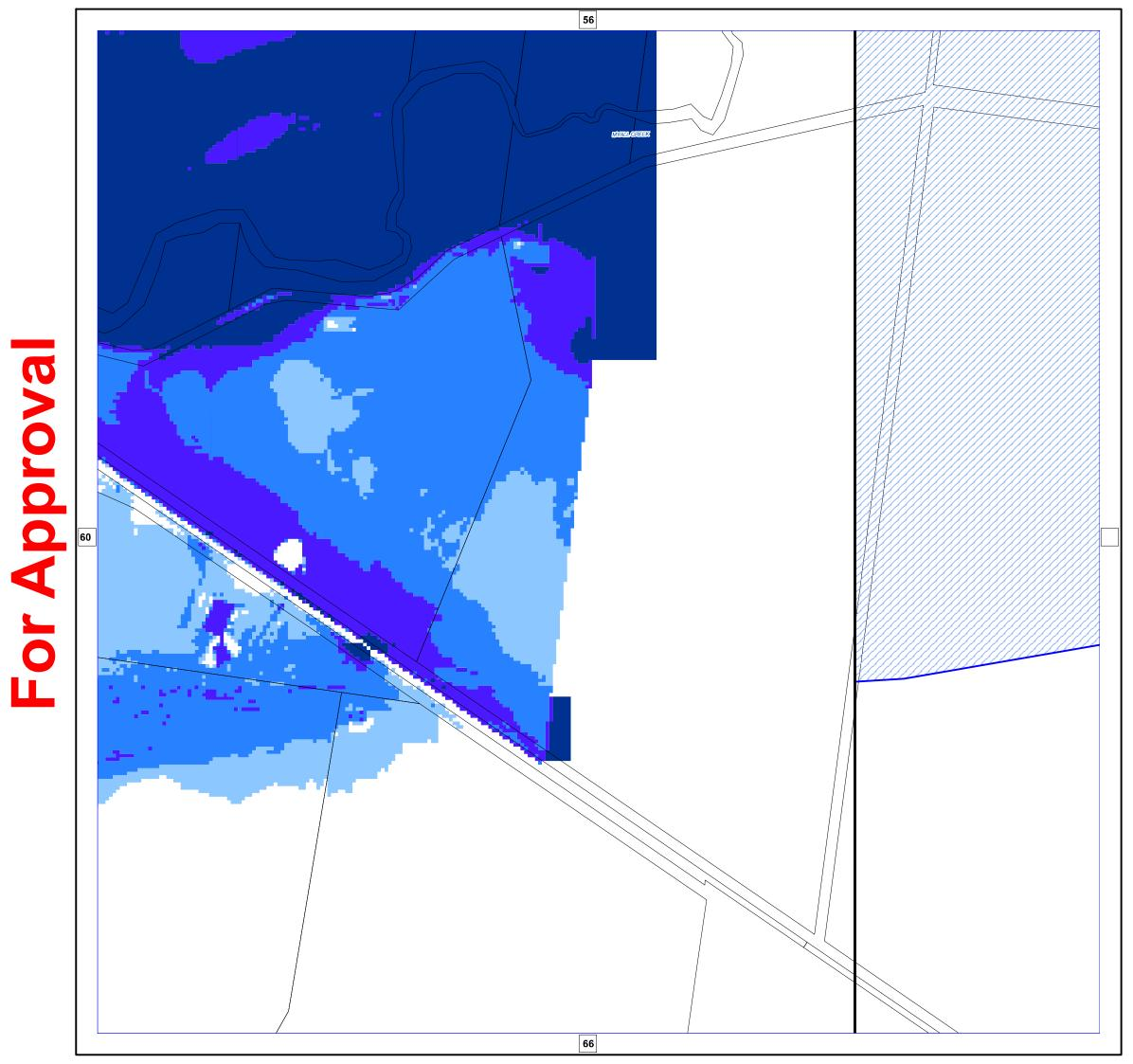


Western Downs **Regional Council**

Planning Scheme



OM-004.60



Western Downs **Regional Council**

Planning Scheme

Flood Hazard Overlay Map (OM-004)

| Leg | e | 10 |
|-----|---|----|
| | | |

Low Flood Hazard Area (1% AEP) Medium Flood Hazard Area (1% AEP) High Flood Hazard Area (1% AEP) Extreme Flood Hazard Area (1% AEP)




Hazard Extents

Potential Flood Hazard Areas

Cadastre

Council Boundary



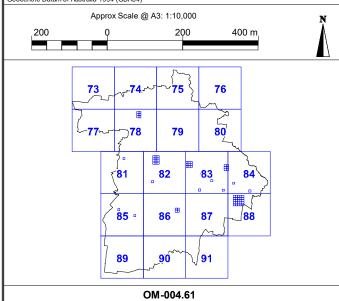
Western Downs Regional Council (C) The State of Queensland

Department of Natural Resources and Mines (DNRM) [2019]

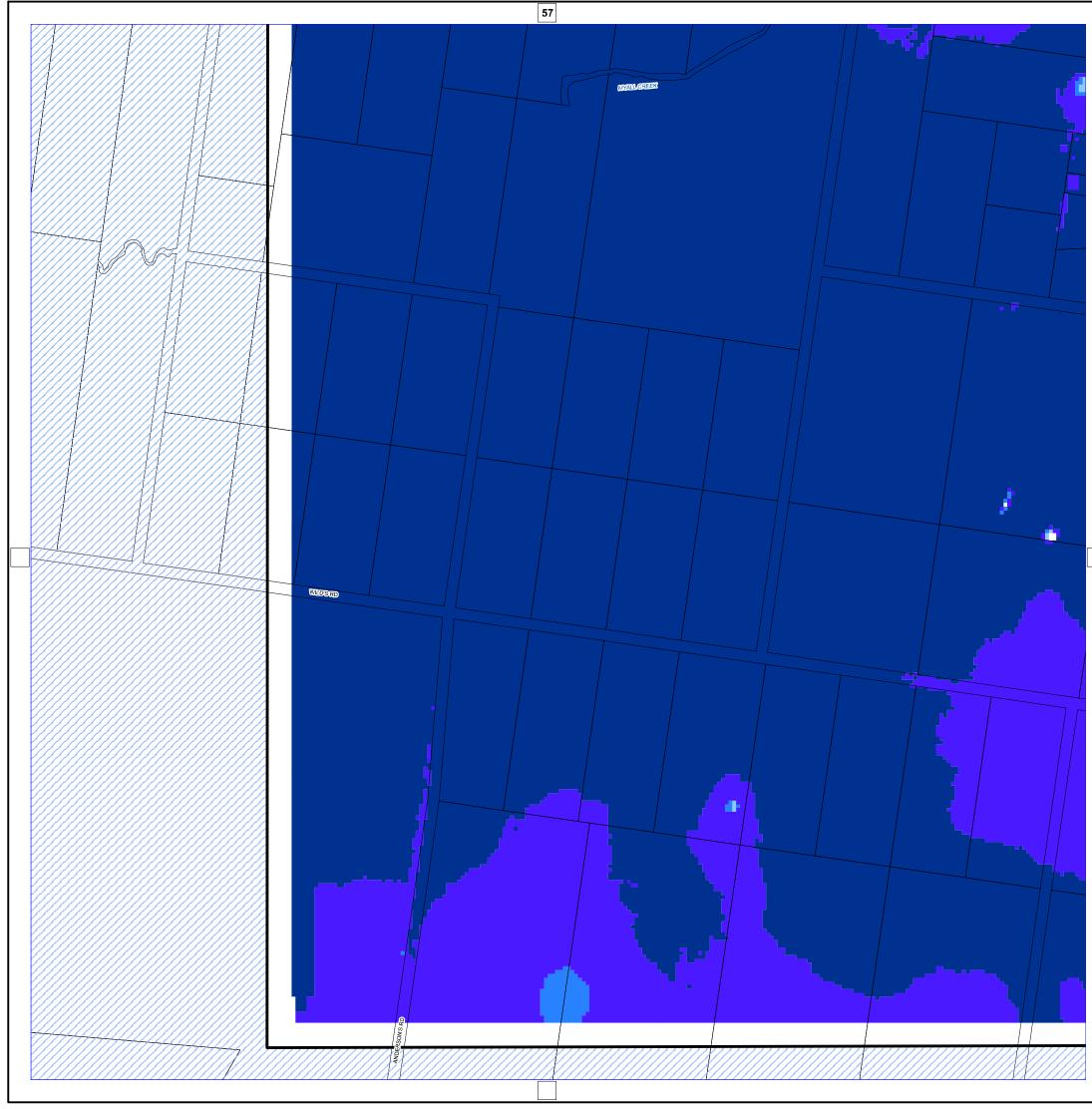
DISCLAIMER: Users of the information recorded in this document (the Information) accept all responsibility and risk associated with the use of the Information and should seek professional advice in relation to dealings with property.

Despite Department of Natural Resources and Mines (DNRM)'s best efforts, DNRM makes no representations or warranties in relation to the Information, and, to the extent permitted by law, exclude or limit all warranties relating to correctness, accuracy, reliability, completeness or currency and all liability for any direct, indirect and consequential costs, losses, damages and expenses incurred in any way (including but not limited to that arising from negligence) in connection with any use of our reliance on the Information.

Copyright Western Downs Regional Council 2019



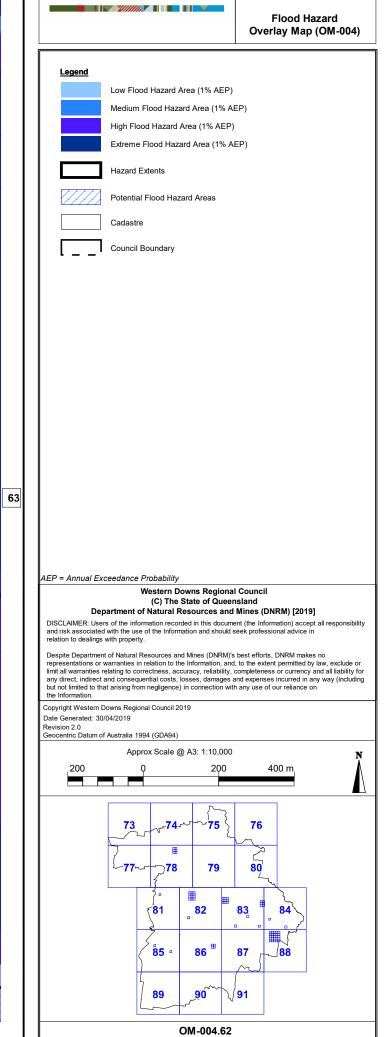
For Approva



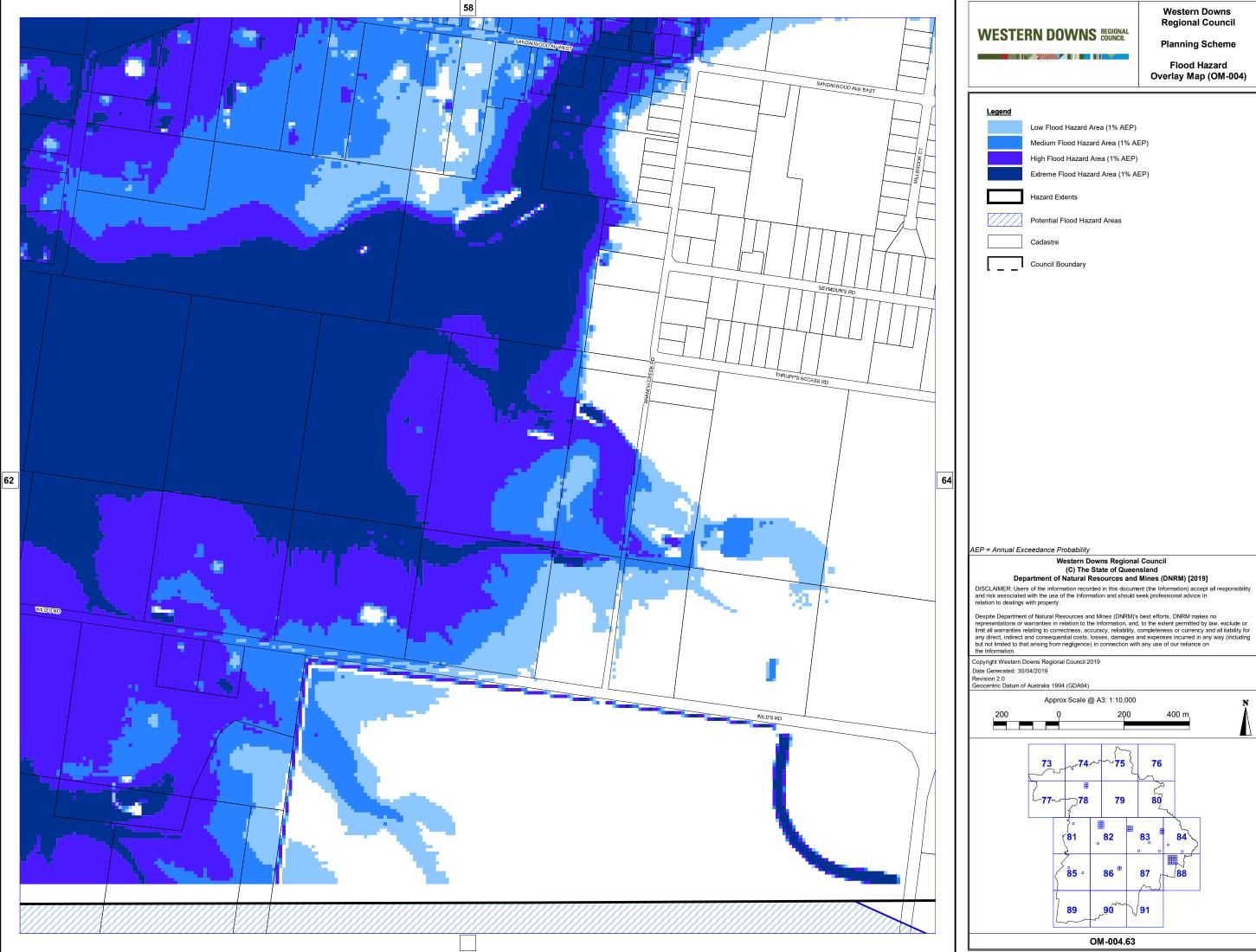
WESTERN DOWNS REGIONAL COUNCIL

Western Downs Regional Council

Planning Scheme



Pordada 62



Western Downs **Regional Council**

Planning Scheme

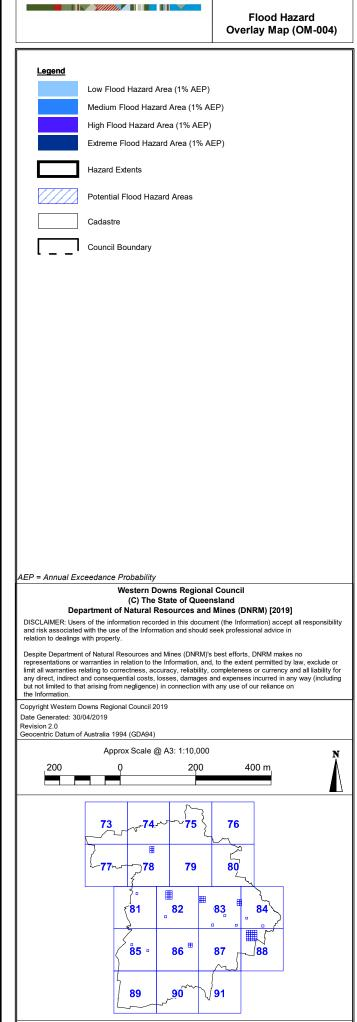
Flood Hazard Overlay Map (OM-004)



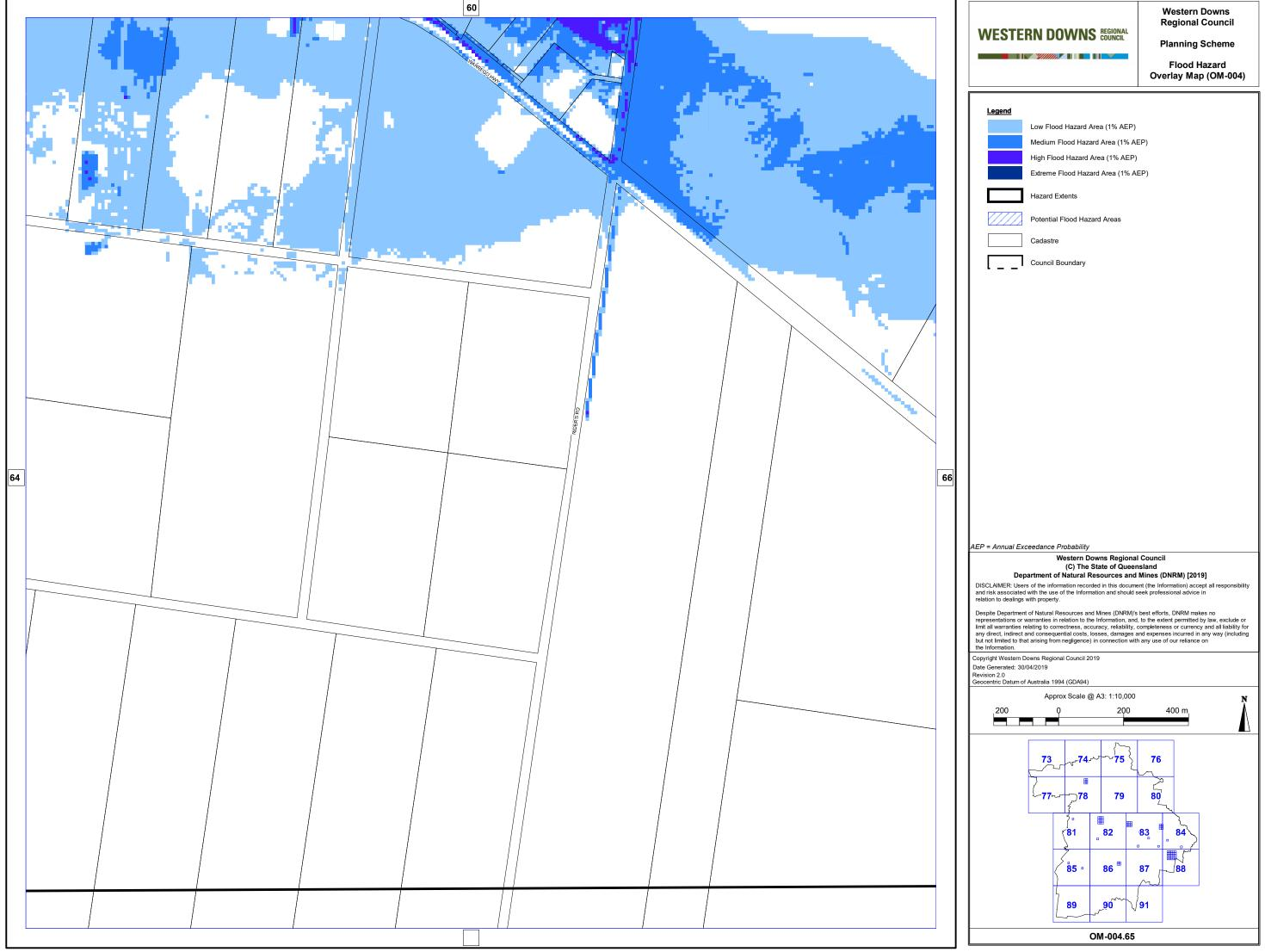
WESTERN DOWNS REGIONAL COUNCIL

Western Downs Regional Council

Planning Scheme

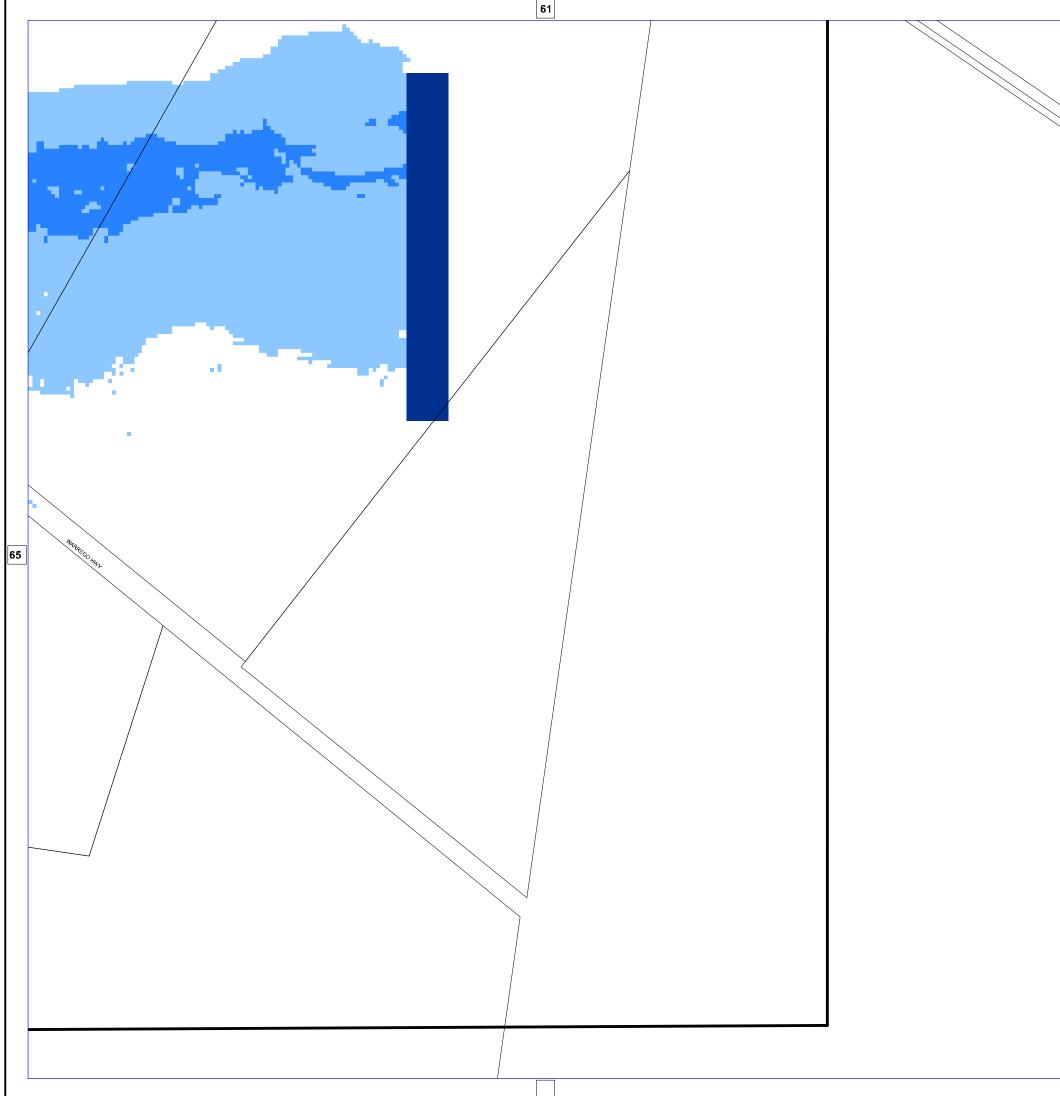


Approva δ





Approva 65



WESTERN DOWNS REGIONAL

Western Downs **Regional Council**

Planning Scheme

Flood Hazard Overlay Map (OM-004)

| Leg | er | ۱d |
|-----|----|----|
| | | |

Low Flood Hazard Area (1% AEP) Medium Flood Hazard Area (1% AEP) High Flood Hazard Area (1% AEP) Extreme Flood Hazard Area (1% AEP)




Hazard Extents

Potential Flood Hazard Areas

Cadastre

Council Boundary



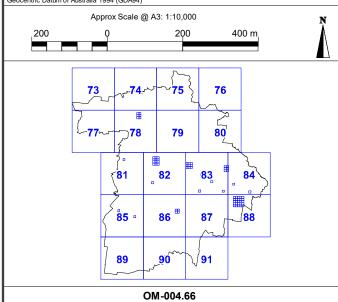
Western Downs Regional Council (C) The State of Queensland

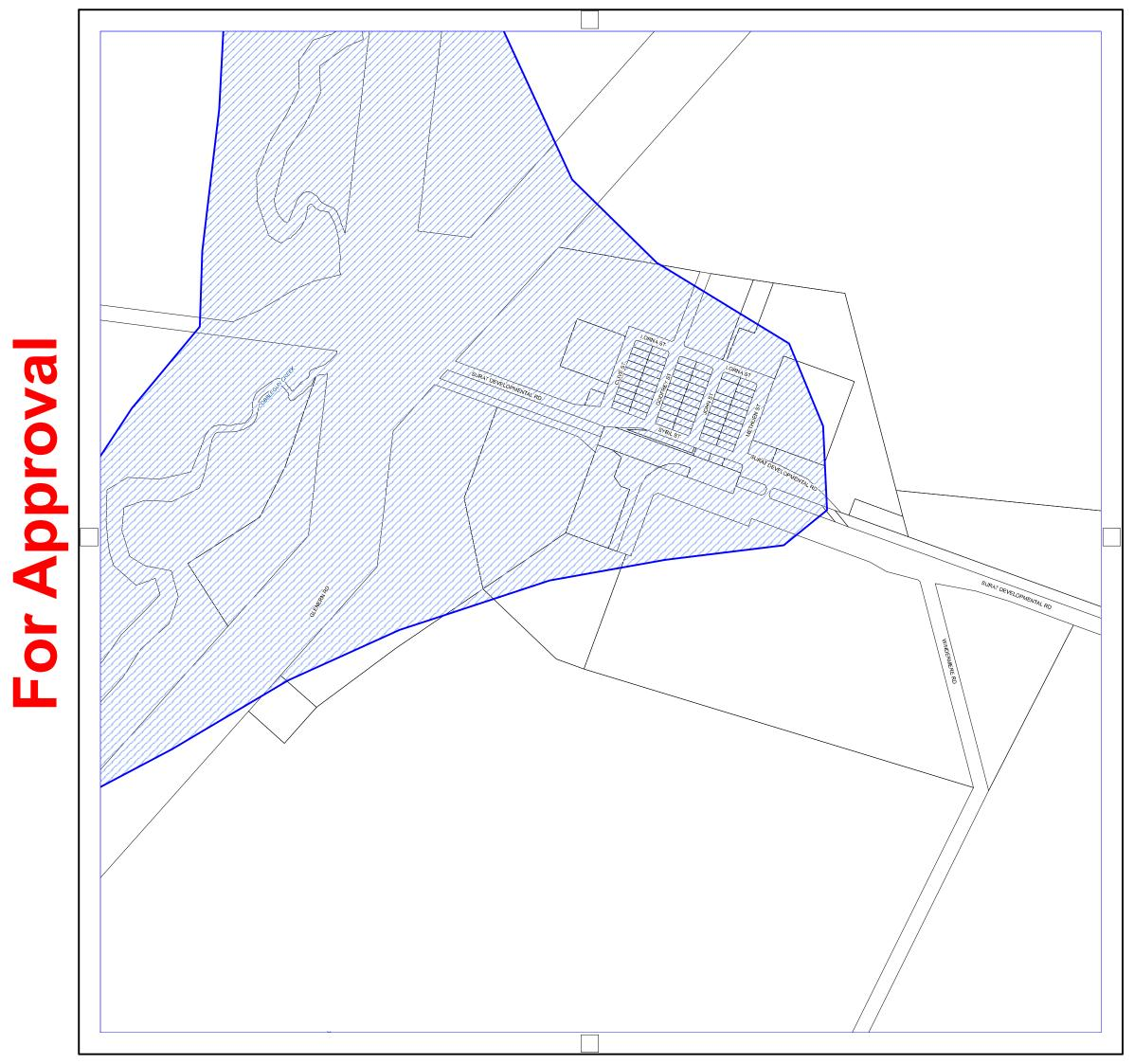
Department of Natural Resources and Mines (DNRM) [2019]

DISCLAIMER: Users of the information recorded in this document (the Information) accept all responsibility and risk associated with the use of the Information and should seek professional advice in relation to dealings with property.

Despite Department of Natural Resources and Mines (DNRM)'s best efforts, DNRM makes no representations or warranties in relation to the Information, and, to the extent permitted by law, exclude or limit all warranties relating to correctness, accuracy, reliability, completeness or currency and all liability for any direct, indirect and consequential costs, losses, damages and expenses incurred in any way (including but not limited to that arising from negligence) in connection with any use of our reliance on the Information.

Copyright Western Downs Regional Council 2019





Western Downs **Regional Council**

Planning Scheme

Flood Hazard Overlay Map (OM-004)

| Le | ge | nd |
|----|----|----|
| | | |

Low Flood Hazard Area (1% AEP) Medium Flood Hazard Area (1% AEP) High Flood Hazard Area (1% AEP) Extreme Flood Hazard Area (1% AEP)




Hazard Extents

Potential Flood Hazard Areas

Cadastre

Council Boundary



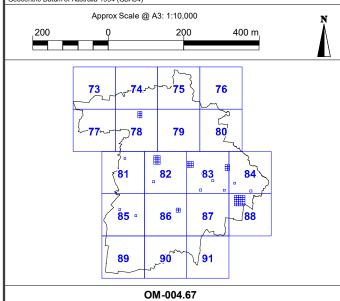
Western Downs Regional Council (C) The State of Queensland

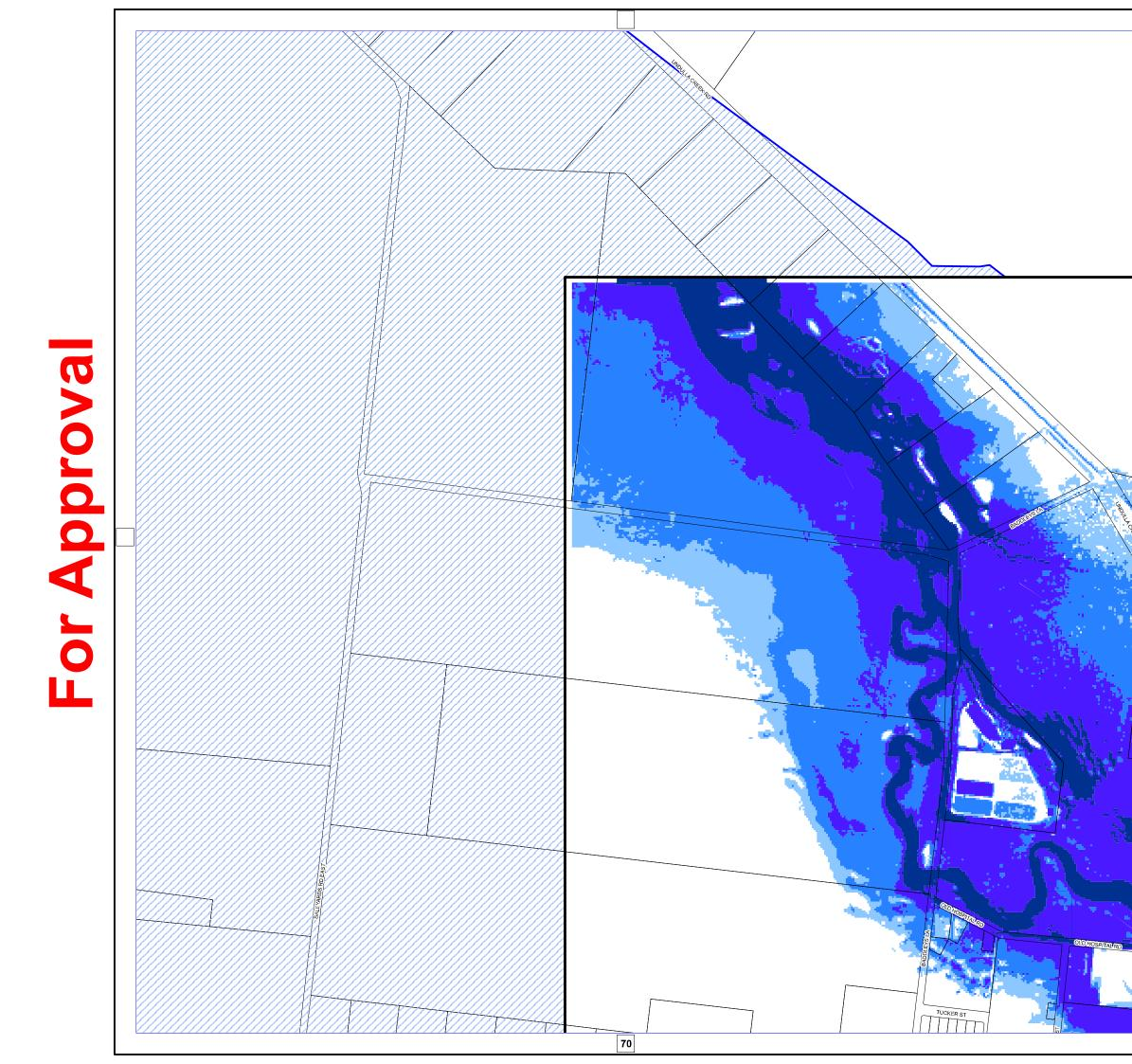
Department of Natural Resources and Mines (DNRM) [2019]

DISCLAIMER: Users of the information recorded in this document (the Information) accept all responsibility and risk associated with the use of the Information and should seek professional advice in relation to dealings with property.

Despite Department of Natural Resources and Mines (DNRM)'s best efforts, DNRM makes no representations or warranties in relation to the Information, and, to the extent permitted by law, exclude or limit all warranties relating to correctness, accuracy, reliability, completeness or currency and all if lability for any direct, indirect and consequential costs, losses, damages and expenses incurred in any way (including but not limited to that arising from negligence) in connection with any use of our reliance on the Information.

Copyright Western Downs Regional Council 2019





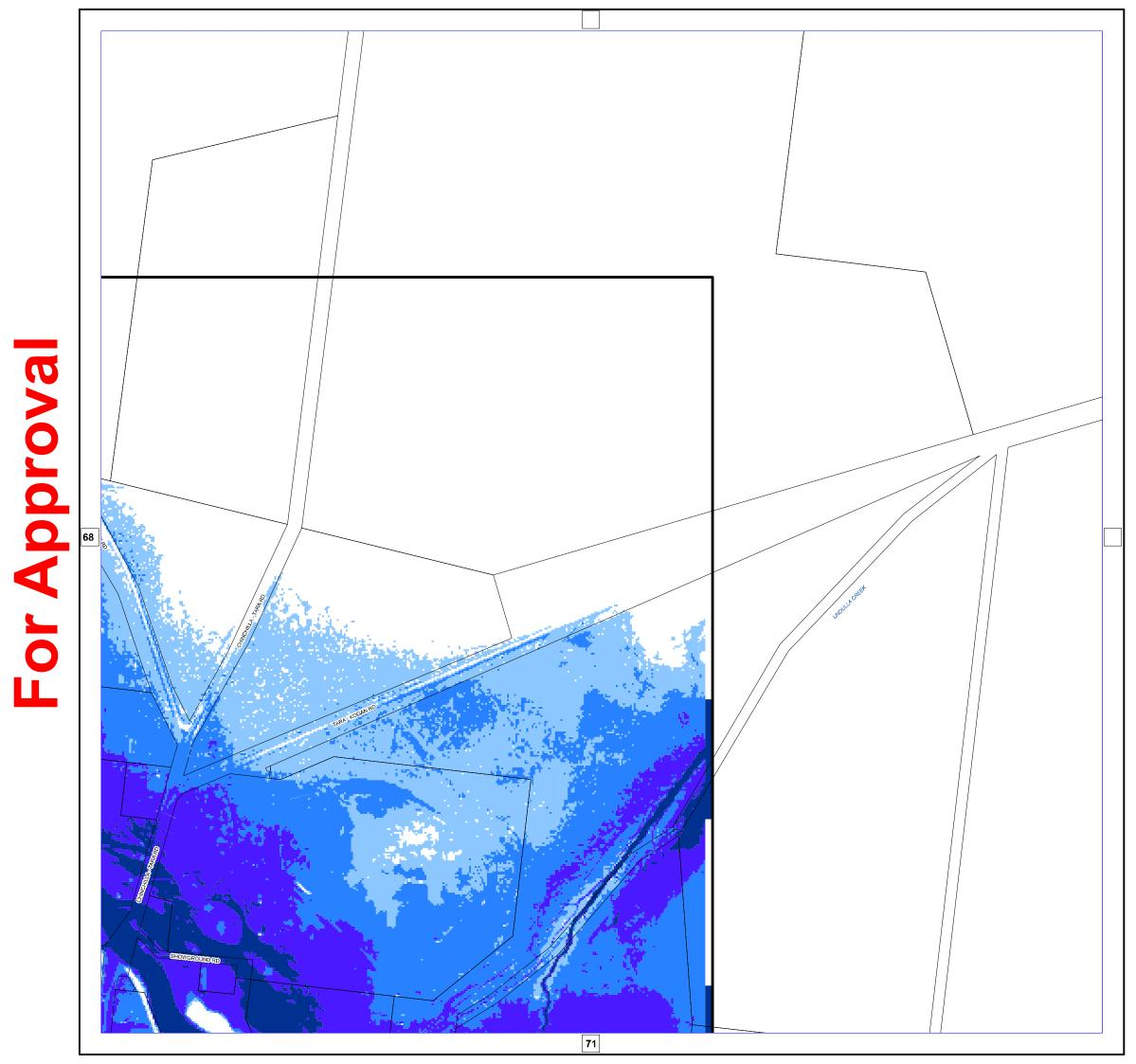


Western Downs Regional Council

Planning Scheme

Flood Hazard Overlay Map (OM-004) Legend Low Flood Hazard Area (1% AEP) Medium Flood Hazard Area (1% AEP) High Flood Hazard Area (1% AEP) Extreme Flood Hazard Area (1% AEP) Hazard Extents Potential Flood Hazard Areas Cadastre Council Boundary AEP = Annual Exceedance Probability Western Downs Regional Council (C) The State of Queensland Department of Natural Resources and Mines (DNRM) [2019] DISCLAIMER: Users of the information recorded in this document (the Information) accept all responsibility and risk associated with the use of the Information and should seek professional advice in relation to dealings with property. Despite Department of Natural Resources and Mines (DNRM)'s best efforts, DNRM makes no representations or warranties in relation to the Information, and, to the extent permitted by law, exclude or limit all warranties relating to correctness, accuracy, reliability, completeness or currency and all flability for any direct, indirect and consequential costs, losses, damages and expenses incurred in any way (including but not limited to that arising from negligence) in connection with any use of our reliance on the Information. Copyright Western Downs Regional Council 2019 Date Generated: 30/04/2019 Revision 2.0 Geocentric Datum of Australia 1994 (GDA94) Approx Scale @ A3: 1:10,000 400 m 200 200 0 73 76 79 80 78 -77 ⊞ **82** 83 81 86 85 • 87 90 89 **91**

69



Western Downs **Regional Council**

Planning Scheme

Flood Hazard Overlay Map (OM-004)

| Leg | er | ۱d |
|-----|----|----|
| | | |

Low Flood Hazard Area (1% AEP) Medium Flood Hazard Area (1% AEP) High Flood Hazard Area (1% AEP) Extreme Flood Hazard Area (1% AEP) Hazard Extents



Potential Flood Hazard Areas

Cadastre

Council Boundary



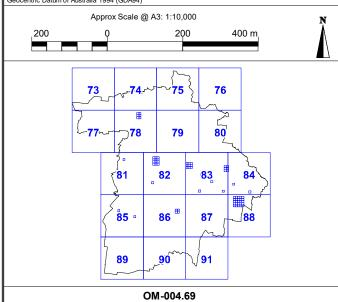
Western Downs Regional Council (C) The State of Queensland

Department of Natural Resources and Mines (DNRM) [2019]

DISCLAIMER: Users of the information recorded in this document (the Information) accept all responsibility and risk associated with the use of the Information and should seek professional advice in relation to dealings with property.

Despite Department of Natural Resources and Mines (DNRM)'s best efforts, DNRM makes no representations or warranties in relation to the Information, and, to the extent permitted by law, exclude or limit all warranties relating to correctness, accuracy, reliability, completeness or currency and all liability for any direct, indirect and consequential costs, losses, damages and expenses incurred in any way (including but not limited to that arising from negligence) in connection with any use of our reliance on the Information.

Copyright Western Downs Regional Council 2019





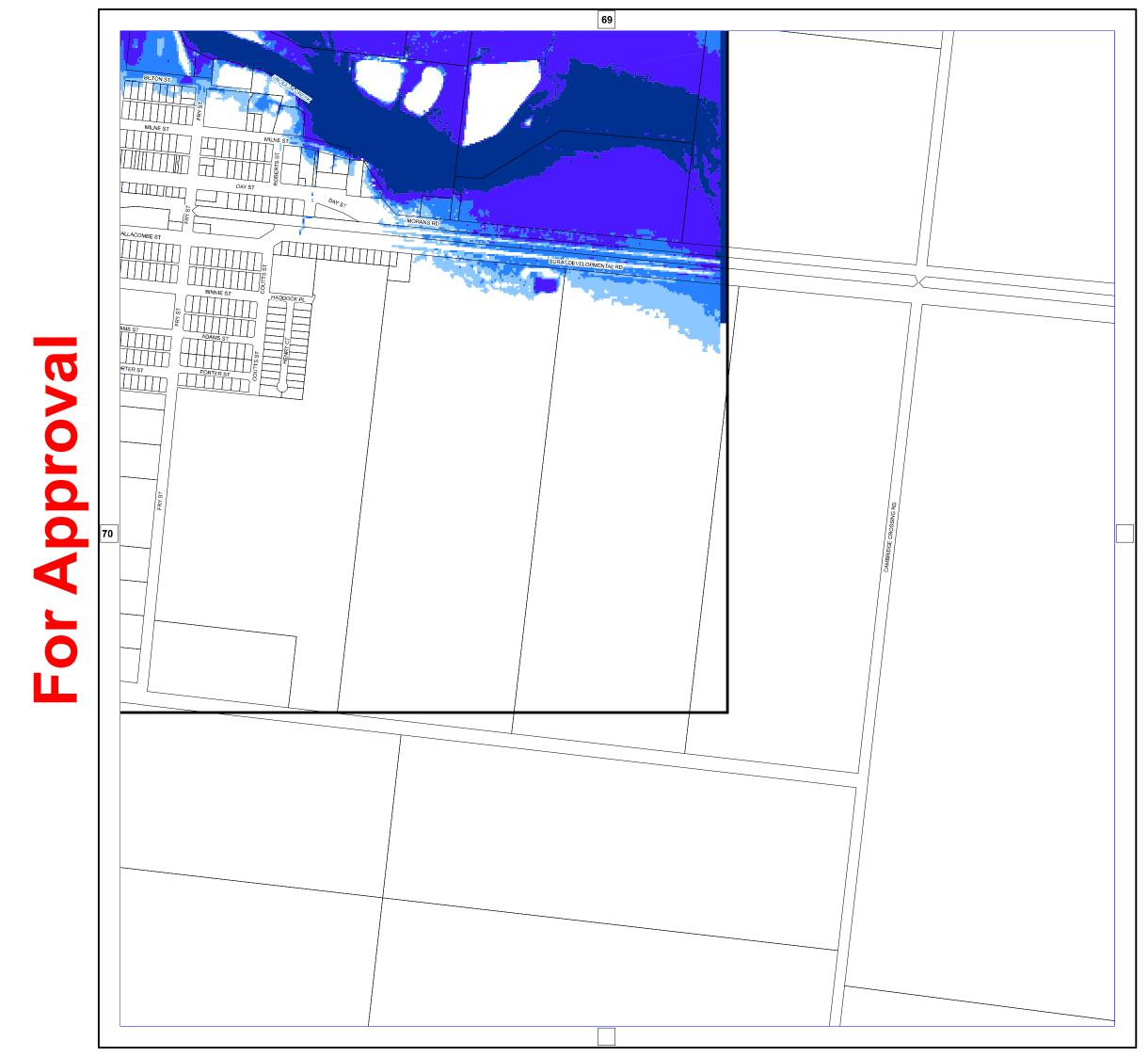
WESTERN DOWNS REGIONAL COUNCIL

Western Downs Regional Council

Planning Scheme

| | | | Overlay N | l Hazard Iap (OM-00 |
|--|--|--|--|--|
| Legend | | | | |
| | Low Flood Hazard Ar | ea (1% AEP) | | |
| | Medium Flood Hazard | d Area (1% Al | EP) | |
| | High Flood Hazard Ar | rea (1% AEP) | | |
| | Extreme Flood Hazar | d Area (1% Al | EP) | |
| | Hazard Extents | | | |
| | Potential Flood Hazar | d Areas | | |
| | Cadastre | | | |
| | Council Boundary | | | |
| | | | | |
| | | | | |
| | | | | |
| | | | | |
| | | | | |
| | | | | |
| | | | | |
| | | | | |
| | | | | |
| | | | | |
| | | | | |
| | | | | |
| | | | | |
| | | | | |
| | | | | |
| | | | | |
| | | | | |
| | | | | |
| | | | | |
| | | | | |
| AEP = Annual Exc | seedance Probability | wns Perional | Council | |
| | Western Dov (C) The S | wns Regional | sland | |
| Dep | Western Dov (C) The Si artment of Natural Re | tate of Queen sources and | sland Mines (DNRM) [2 | |
| Dep DISCLAIMER: User: and risk associated | Western Dov (C) The So artment of Natural Re s of the information recorde with the use of the Informat | tate of Queen sources and d in this docume | sland Mines (DNRM) [2 nt (the Information) a | accept all respons |
| Dep DISCLAIMER: User and risk associated relation to dealings v | Western Dov (C) The S artment of Natural Re s of the information recorde with the use of the Informat with property. | tate of Queen sources and ed in this docume tion and should s | sland Mines (DNRM) [2 nt (the Information) a eek professional adv | accept all respons ice in |
| Dep DISCLAIMER: User and risk associated relation to dealings v Despite Department representations or v | Western Dov (C) The Si artment of Natural Re s of the information recorde with the use of the Informat with property. of Natural Resources and varranties in relation to the | tate of Queen sources and d in this docume tion and should s Mines (DNRM)'s Information, and | sland Mines (DNRM) [2 nt (the Information) a eek professional adv best efforts, DNRM I to the extent permitt | accept all respons ice in makes no red by law, exclud |
| Dep DISCLAIMER: Usen and risk associated relation to dealings v Despite Department representations or v limit all warranties re any direct, indirect a | Western Dov (C) The Si artment of Natural Re s of the information recorde with the use of the Informat with the use of the Informat with property. of Natural Resources and varranties in relation to the elating to correctness, accu and consequential costs, los | tate of Queen sources and d in this docume ion and should s Mines (DNRM)'s Information, and racy, reliability, o sses, damages a | sland Mines (DNRM) [2 nt (the Information) a eek professional adv best efforts, DNRM to the extent permitt completeness or current of expenses incurrent | accept all respons ice in makes no ted by law, exclud ency and all liabili d in any way (incl |
| Dep DISCLAIMER: Usen and risk associated relation to dealings v Despite Department representations or v limit all warranties re any direct, indirect a but not limited to tha the Information. | Western Dov (C) The Si artment of Natural Re s of the information recorde with the use of the Informat with property. of Natural Resources and varranties in relation to the lating to correctness, accu and consequential costs, los t arising from negligence) in | tate of Queen sources and d in this docume tion and should s Mines (DNRM)'s Information, and racy, reliability, o sses, damages a n connection with | sland Mines (DNRM) [2 nt (the Information) a eek professional adv best efforts, DNRM to the extent permitt completeness or current of expenses incurrent | accept all respons ice in makes no ted by law, exclud ency and all liabili d in any way (incl |
| Dep DISCLAIMER: Usen and risk associated relation to dealings v Despite Department representations or v limit all warranties re any direct, indirect a but not limited to tha the Information. | Western Dov (C) The Si artment of Natural Re s of the information recorde with the use of the Informat with property. of Natural Resources and varranties in relation to the lating to correctness, accu and consequential costs, los t arising from negligence) in owns Regional Council 201 | tate of Queen sources and d in this docume tion and should s Mines (DNRM)'s Information, and racy, reliability, o sses, damages a n connection with | sland Mines (DNRM) [2 nt (the Information) a eek professional adv best efforts, DNRM to the extent permitt completeness or current of expenses incurrent | accept all respons ice in makes no ted by law, exclud ency and all liabili d in any way (incl |
| Dep DISCLAIMER: Usen and risk associated relation to dealings v Despite Department imit all warranties re any direct, indirect a but not limited to tha the Information. Copyright Western D Date Generated: 30/ Revision 2.0 | Western Dov (C) The Si artment of Natural Re s of the information recorde with the use of the Informat with property. of Natural Resources and varranties in relation to the lating to correctness, accu and consequential costs, los t arising from negligence) in owns Regional Council 201 | tate of Queen sources and d in this docume tion and should s Mines (DNRM)'s Information, and racy, reliability, o sses, damages a n connection with | sland Mines (DNRM) [2 nt (the Information) a eek professional adv best efforts, DNRM to the extent permitt completeness or current of expenses incurrent | accept all respons ice in makes no ted by law, exclud ency and all liabili d in any way (incl |
| Dep DISCLAIMER: Usen and risk associated relation to dealings v Despite Department imit all warranties re any direct, indirect a but not limited to tha the Information. Copyright Western D Date Generated: 30/ Revision 2.0 | Western Dov (C) The Si artment of Natural Re s of the information recorde with the use of the Informal with property. of Natural Resources and varranties in relation to the lating to correctness, accu and consequential costs, los t arising from negligence) in owns Regional Council 201 04/2019 | tate of Queen sources and id in this docume ion and should s Wines (DNRW)'s Information, and racy, reliability, of sess, damages a connection with 9 | sland Mines (DNRM) [2 nt (the Information) a eek professional adv best efforts, DNRM to the extent permitt completeness or current of expenses incurrent | accept all respons ice in makes no ted by law, exclud ency and all liabili d in any way (incl |
| Dep DISCLAIMER: Usen and risk associated relation to dealings v Despite Department imit all warranties re any direct, indirect a but not limited to tha the Information. Copyright Western D Date Generated: 30/ Revision 2.0 | Western Dov (C) The Si artment of Natural Re s of the information recorde with the use of the Informat with property. of Natural Resources and varranties in relation to the slating to correctness, accu and consequential costs, los t arising from negligence) in owns Regional Council 201 04/2019 Australia 1994 (GDA94) | tate of Queen sources and id in this docume ion and should s Wines (DNRW)'s Information, and racy, reliability, of sess, damages a connection with 9 | sland Mines (DNRM) [2 nt (the Information) a eek professional adv best efforts, DNRM to the extent permitt completeness or current of expenses incurrent | accept all respons ice in makes no ted by law, exclud ency and all liabili d in any way (incl |
| Dep DISCLAIMER: User and risk associated relation to dealings : Despite Department representations or v limit all warranties rr any direct, indirect a but not limited to tha the information. Copyright Western D Date Generated: 30/ Revision 2.0 Geocentric Datum of | Western Dov (C) The Si artment of Natural Re s of the information recorde with the use of the Informat with property. of Natural Resources and varranties in relation to the slating to correctness, accu and consequential costs, los t arising from negligence) in owns Regional Council 201 04/2019 Australia 1994 (GDA94) | tate of Queen sources and d in this docume ion and should s Mines (DNRM)'s Mines (DNRM)'s Mines (DNRM)'s Mines (DNRM)'s Mines (DNRM)'s ses, damages a connection with 9 A3: 1:10,000 | sland Mines (DNRM) [2 nt (the Information) e eek professional adv best efforts, DNRM i to the extent permit ompleteness or curr nd expenses incurrer any use of our reliar | accept all respons ice in makes no ted by law, exclud ency and all liabili d in any way (incl |
| Dep DISCLAIMER: User and risk associated relation to dealings : Despite Department representations or v limit all warranties rr any direct, indirect a but not limited to tha the information. Copyright Western D Date Generated: 30/ Revision 2.0 Geocentric Datum of | Western Dov (C) The Si artment of Natural Re s of the information recorde with the use of the Informat with property. of Natural Resources and varranties in relation to the slating to correctness, accu and consequential costs, los t arising from negligence) in owns Regional Council 201 04/2019 Australia 1994 (GDA94) | tate of Queen sources and d in this docume ion and should s Mines (DNRM)'s Mines (DNRM)'s Mines (DNRM)'s Mines (DNRM)'s Mines (DNRM)'s ses, damages a connection with 9 A3: 1:10,000 | sland Mines (DNRM) [2 nt (the Information) e eek professional adv best efforts, DNRM i to the extent permit ompleteness or curr nd expenses incurrer any use of our reliar | accept all respons ice in makes no ted by law, exclud ency and all liabili d in any way (incl |
| Dep DISCLAIMER: User and risk associated relation to dealings : Despite Department representations or v limit all warranties rr any direct, indirect a but not limited to tha the information. Copyright Western D Date Generated: 30/ Revision 2.0 Geocentric Datum of | Western Dov (C) The Si artment of Natural Re s of the information recorde with the use of the Informat with property. of Natural Resources and varranties in relation to the slating to correctness, accu and consequential costs, los t arising from negligence) in owns Regional Council 201 04/2019 Australia 1994 (GDA94) | tate of Queen sources and d in this docume ion and should s Mines (DNRM)'s Mines (DNRM)'s Mines (DNRM)'s Mines (DNRM)'s Mines (DNRM)'s ses, damages a connection with 9 A3: 1:10,000 | sland Mines (DNRM) [2 nt (the Information) e eek professional adv best efforts, DNRM i to the extent permit ompleteness or curr nd expenses incurrer any use of our reliar | accept all respons ice in makes no ted by law, exclud ency and all liabili d in any way (incl |
| Dep DISCLAIMER: User and risk associated relation to dealings : Despite Department representations or v limit all warranties rr any direct, indirect a but not limited to tha the information. Copyright Western D Date Generated: 30/ Revision 2.0 Geocentric Datum of | Western Dov (C) The Si artment of Natural Re s of the information recorde with the use of the Informat with property. of Natural Resources and varranties in relation to the slating to correctness, accu and consequential costs, los t arising from negligence) in owns Regional Council 201 04/2019 Australia 1994 (GDA94) | tate of Queen sources and d in this docume ion and should s Mines (DNRM)'s Mines (DNRM)'s Mines (DNRM)'s Mines (DNRM)'s Mines (DNRM)'s ses, damages a connection with 9 A3: 1:10,000 | sland Mines (DNRM) [2 nt (the Information) e eek professional adv best efforts, DNRM i to the extent permit ompleteness or curr nd expenses incurrer any use of our reliar | accept all respons ice in makes no ted by law, exclud ency and all liabili d in any way (incl |
| Dep DISCLAIMER: User and risk associated relation to dealings : Despite Department representations or v limit all warranties rr any direct, indirect a but not limited to tha the information. Copyright Western D Date Generated: 30/ Revision 2.0 Geocentric Datum of | Western Dov (C) The S artment of Natural Re s of the information recorde with the use of the Informat with property. of Natural Resources and varranties in relation to the lating to correctness, accu- ind consequential costs, los t arising from negligence) in owns Regional Council 201 04/2019 Australia 1994 (GDA94) Approx Scale @ 0 | tate of Queen sources and d in this docume ion and should s Mines (DNRM)'s Mines (DNRM)'s Mines (DNRM)'s Mines (DNRM)'s Mines (DNRM)'s ses, damages a connection with 9 A3: 1:10,000 | sland Mines (DNRM) [2 nt (the Information) e eek professional adv best efforts, DNRM i to the extent permitt ompleteness or curr nd expenses incurrer any use of our relian | accept all respons ice in makes no ted by law, exclud ency and all liabili d in any way (incl |
| Dep DISCLAIMER: User and risk associated relation to dealings : Despite Department representations or v limit all warranties rr any direct, indirect a but not limited to tha the information. Copyright Western D Date Generated: 30/ Revision 2.0 Geocentric Datum of | Western Dov (C) The Si artment of Natural Re s of the information recorde with the use of the Informativith property. of Natural Resources and varanties in relation to the ialating to correctness, accu at arising from negligence) in owns Regional Council 201 04/2019 Australia 1994 (GDA94) Approx Scale @ 0 73 v74.* | tate of Queen sources and d in this docume ion and should s Mines (DNRM)'s Information, and recy, reliability, c sses, damages a n connection with 9 A3: 1:10,000 200 75 | sland Mines (DNRM) [2 nt (the Information) e eek professional adv best efforts, DNRM to the extent permitt ompleteness or curr nd expenses incurrer any use of our reliar 400 m 76 | accept all respons ice in makes no ted by law, exclud ency and all liabili d in any way (incl |
| Dep DISCLAIMER: User and risk associated relation to dealings : Despite Department representations or v limit all warranties rr any direct, indirect a but not limited to tha the information. Copyright Western D Date Generated: 30/ Revision 2.0 Geocentric Datum of | Western Dov (C) The S artment of Natural Re s of the information recorde with the use of the Informat with property. of Natural Resources and varranties in relation to the lating to correctness, accu- ind consequential costs, los t arising from negligence) in owns Regional Council 201 04/2019 Australia 1994 (GDA94) Approx Scale @ 0 | tate of Queen sources and d in this docume ion and should s Mines (DNRM)'s Mines (DNRM)'s Mines (DNRM)'s Mines (DNRM)'s Mines (DNRM)'s ses, damages a connection with 9 A3: 1:10,000 | sland Mines (DNRM) [2 nt (the Information) e eek professional adv best efforts, DNRM i to the extent permitt ompleteness or curr nd expenses incurrer any use of our relian | accept all respons ice in makes no ted by law, exclud ency and all liabili d in any way (incl |
| Dep DISCLAIMER: User and risk associated relation to dealings : Despite Department representations or v limit all warranties rr any direct, indirect a but not limited to tha the information. Copyright Western D Date Generated: 30/ Revision 2.0 Geocentric Datum of | Western Dov (C) The Si artment of Natural Re s of the information recorde with the use of the Informativith property. of Natural Resources and varanties in relation to the lating to correctness, accu- ind consequential costs, los t arising from negligence) in owns Regional Council 201 04/2019 Australia 1994 (GDA94) Approx Scale @ 0 73 v74 v 1 77 v77 78 | tate of Queen sources and id in this docume ion and should s Mines (DNRM)'s Information, and racy, reliability, c sses, damages a is connection with 9 A3: 1:10,000 200 200 75 79 | sland Mines (DNRM) [2 nt (the Information) e eek professional adv best efforts, DNRM to the extent permitt ompleteness or curr nd expenses incurrer any use of our reliar 400 m 76 | accept all respons ice in makes no ted by law, exclud ency and all liabili d in any way (incl |
| Dep DISCLAIMER: User and risk associated relation to dealings : Despite Department representations or v limit all warranties rr any direct, indirect a but not limited to tha the information. Copyright Western D Date Generated: 30/ Revision 2.0 Geocentric Datum of | Western Dov (C) The Si artment of Natural Re s of the information records with the use of the Information with property. of Natural Resources and varranties in relation to the lating to correctness, accu- ind consequential costs, loc t arising from negligence) in owns Regional Council 201 04/2019 Australia 1994 (GDA94) Approx Scale @ 0 73 74.~ 78 81 | tate of Queen sources and id in this docume ion and should s Wines (DNRW)'s Wines (DNRW)'s sees, damages a is connection with 9 A3: 1:10,000 200 75 79 82 | sland Mines (DNRM) [2 nt (the Information) a eek professional adv best efforts, DNRM it to the extent permitti completeness or currer any use of our reliant 400 m 76 80 83 84 | accept all respons ice in makes no ted by law, exclud ency and all liabili d in any way (incl |
| Dep DISCLAIMER: User and risk associated relation to dealings : Despite Department representations or v limit all warranties rr any direct, indirect a but not limited to tha the information. Copyright Western D Date Generated: 30/ Revision 2.0 Geocentric Datum of | Western Dov (C) The Si artment of Natural Re s of the information records with the use of the Information with property. of Natural Resources and varranties in relation to the lating to correctness, accu- ind consequential costs, loc t arising from negligence) in owns Regional Council 201 04/2019 Australia 1994 (GDA94) Approx Scale @ 0 73 74.~ 78 81 | tate of Queen sources and d in this docume ion and should s Mines (DNRM)'s Information, and see, damages a n connection with 9 A3: 1:10,000 200 75 79 | sland Mines (DNRM) [2 rt (the Information) a leek professional adv best efforts. DNRM to the extent permitt completeness or current any use of our reliant 400 m 76 80 83 | accept all respons ice in makes no ted by law, exclud ency and all liabili d in any way (incl |
| Dep DISCLAIMER: User and risk associated relation to dealings : Despite Department representations or v limit all warranties rr any direct, indirect a but not limited to tha the information. Copyright Western D Date Generated: 30/ Revision 2.0 Geocentric Datum of | Western Dov (C) The Si artment of Natural Re s of the information recorde with the use of the Informal with property. of Natural Resources and varranties in relation to the lating to correctness, accu- ind consequential costs, los t arising from negligence) in owns Regional Council 201 04/2019 Australia 1994 (GDA94) Approx Scale @ 73 77 74.~ 78 81 81 | tate of Queen sources and d in this docume ion and should s Mines (DNRM)'s Information, and see, damages a n connection with 9 A3: 1:10,000 200 200 79 82 79 | sland Mines (DNRM) [2 rt (the Information) a eek professional adv best efforts, DNRM to the extent permitt to the extent permitt any use of our relian 400 m 76 80 83 84 | accept all respons ice in makes no ted by law, exclud ency and all liabili d in any way (incl |
| Dep DISCLAIMER: User and risk associated relation to dealings : Despite Department representations or v limit all warranties rr any direct, indirect a but not limited to tha the information. Copyright Western D Date Generated: 30/ Revision 2.0 Geocentric Datum of | Western Dov (C) The Si artment of Natural Re s of the information records with the use of the Information with property. of Natural Resources and varranties in relation to the lating to correctness, accu- ind consequential costs, loc t arising from negligence) in owns Regional Council 201 04/2019 Australia 1994 (GDA94) Approx Scale @ 0 73 74.~ 78 81 | tate of Queen sources and id in this docume ion and should s Mines (DNRM)'s Information, and racy, reliability, c sises, damages a is connection with 9 A3: 1:10,000 200 200 75 79 82 | sland Mines (DNRM) [2 rt (the Information) a eek professional adv best efforts. DNRM to the extent permit to the extent permit any use of our relian 400 m 76 80 83 | accept all respons ice in makes no ted by law, exclud ency and all liabili d in any way (incl |
| Dep DISCLAIMER: User and risk associated relation to dealings : Despite Department representations or v limit all warranties rr any direct, indirect a but not limited to tha the information. Copyright Western D Date Generated: 30/ Revision 2.0 Geocentric Datum of | Western Dov (C) The Si artment of Natural Re s of the information recorde with the use of the Informal with property. of Natural Resources and varranties in relation to the lating to correctness, accu- ind consequential costs, los t arising from negligence) in owns Regional Council 201 04/2019 Australia 1994 (GDA94) Approx Scale @ 73 77 74.~ 78 81 81 | tate of Queen sources and d in this docume ion and should s Mines (DNRM)'s Information, and see, damages a n connection with 9 A3: 1:10,000 200 200 79 82 79 | sland Mines (DNRM) [2 rt (the Information) a eek professional adv best efforts, DNRM to the extent permitt to the extent permitt any use of our relian 400 m 76 80 83 84 | accept all respons ice in makes no ted by law, exclud ency and all liabili d in any way (incl |

OM-004.70



Western Downs **Regional Council**

Planning Scheme

Flood Hazard Overlay Map (OM-004)

| Leg | er | ۱d |
|-----|----|----|
| | | |

Low Flood Hazard Area (1% AEP) Medium Flood Hazard Area (1% AEP) High Flood Hazard Area (1% AEP) Extreme Flood Hazard Area (1% AEP) Hazard Extents



Potential Flood Hazard Areas

Cadastre

Council Boundary



Western Downs Regional Council (C) The State of Queensland

Department of Natural Resources and Mines (DNRM) [2019]

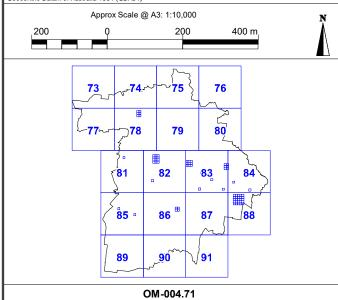
DISCLAIMER: Users of the information recorded in this document (the Information) accept all responsibility and risk associated with the use of the Information and should seek professional advice in relation to dealings with property.

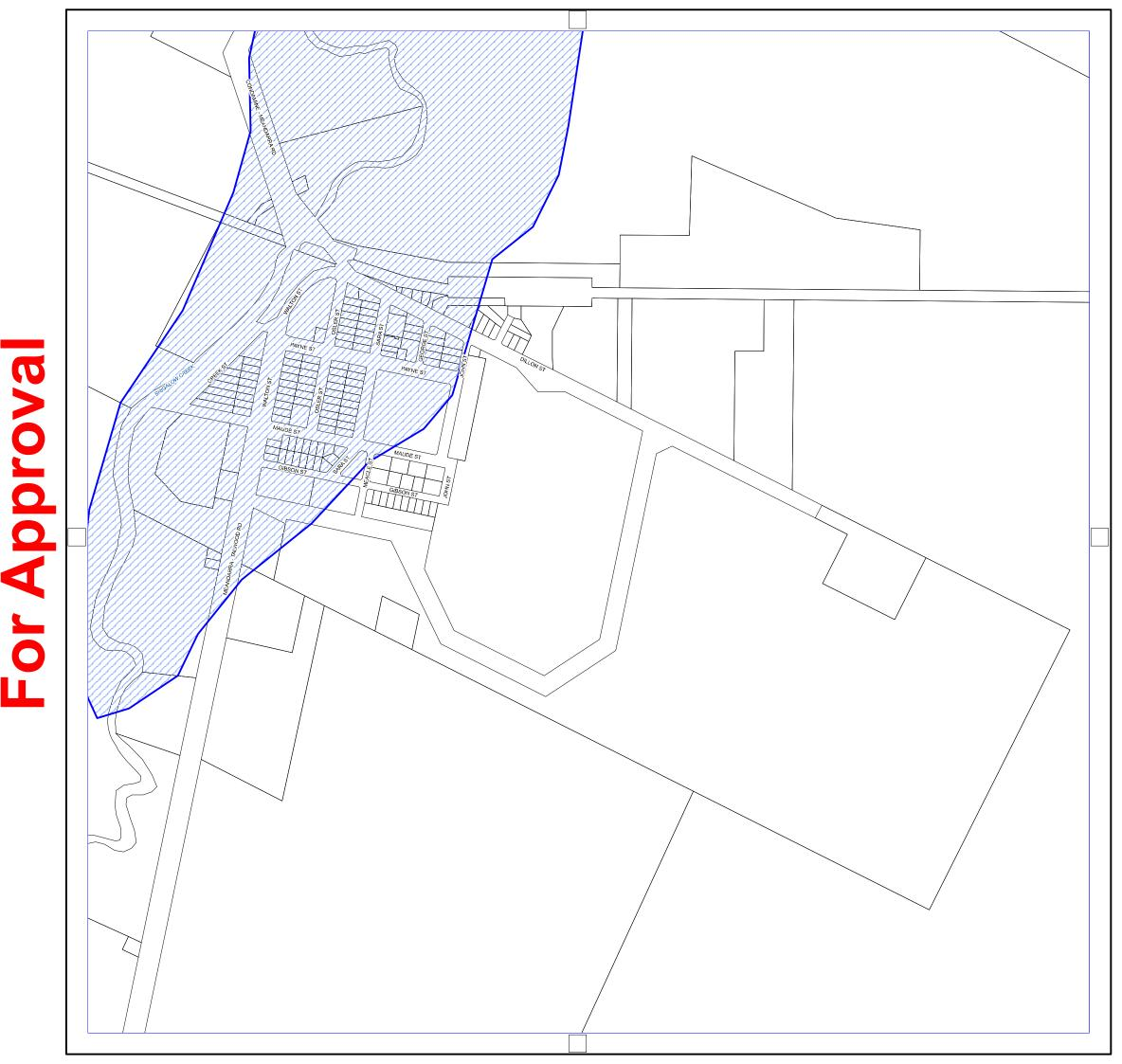
Despite Department of Natural Resources and Mines (DNRM)'s best efforts, DNRM makes no representations or warranties in relation to the Information, and, to the extent permitted by law, exclude or limit all warranties relating to correctness, accuracy, reliability, completeness or currency and all if lability for any direct indirect and consequential costs, losses, damages and expenses incurred in any way (including but not limited to that arising from negligence) in connection with any use of our reliance on the Information.

Copyright Western Downs Regional Council 2019

Date Generated: 30/04/2019

Revision 2.0 Geocentric Datum of Australia 1994 (GDA94)





Western Downs **Regional Council**

Planning Scheme

Flood Hazard Overlay Map (OM-004)

| Leg | er | ۱d |
|-----|----|----|
| | | |


Low Flood Hazard Area (1% AEP) Medium Flood Hazard Area (1% AEP) High Flood Hazard Area (1% AEP) Extreme Flood Hazard Area (1% AEP) Hazard Extents



Potential Flood Hazard Areas

Cadastre

Council Boundary



Western Downs Regional Council (C) The State of Queensland

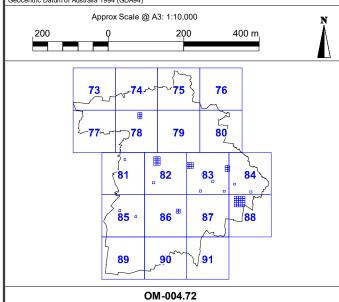
Department of Natural Resources and Mines (DNRM) [2019]

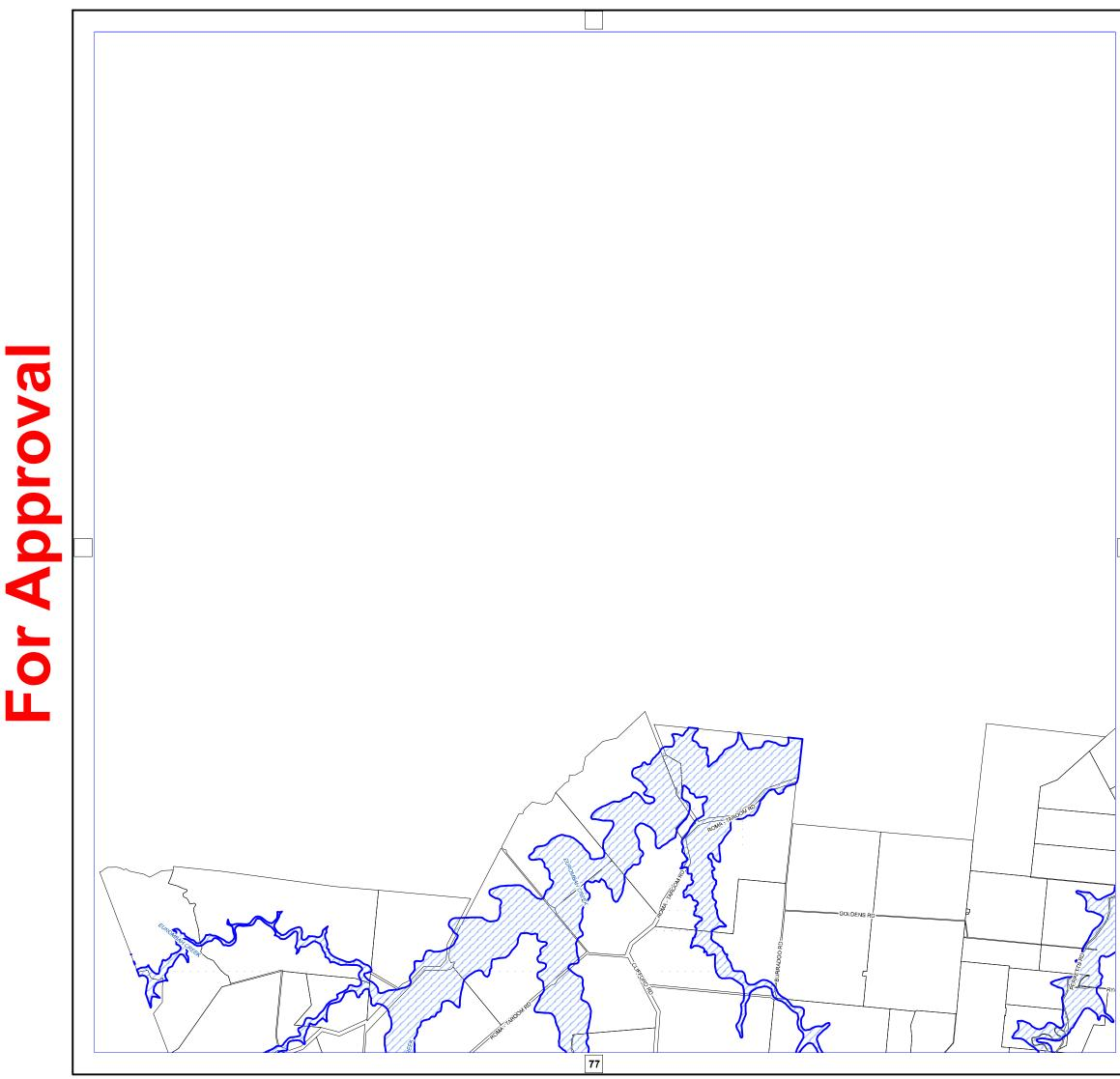
DISCLAIMER: Users of the information recorded in this document (the Information) accept all responsibility and risk associated with the use of the Information and should seek professional advice in relation to dealings with property.

Despite Department of Natural Resources and Mines (DNRM)'s best efforts, DNRM makes no representations or warranties in relation to the Information, and, to the extent permitted by law, exclude or limit all warranties relating to correctness, accuracy, reliability, completeness or currency and all liability for any direct, indirect and consequential costs, losses, damages and expenses incurred in any way (including but not limited to that arising from negligence) in connection with any use of our reliance on the Information.

Copyright Western Downs Regional Council 2019

Date Generated: 30/04/2019 Revision 2.0 Geocentric Datum of Australia 1994 (GDA94)

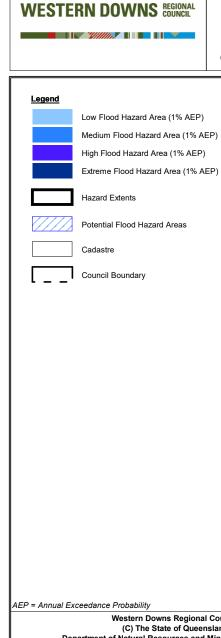






Planning Scheme

Flood Hazard Overlay Map (OM-004)



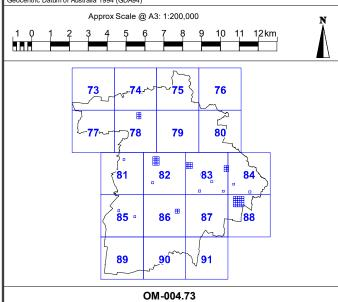
Western Downs Regional Council (C) The State of Queensland Department of Natural Resources and Mines (DNRM) [2019]

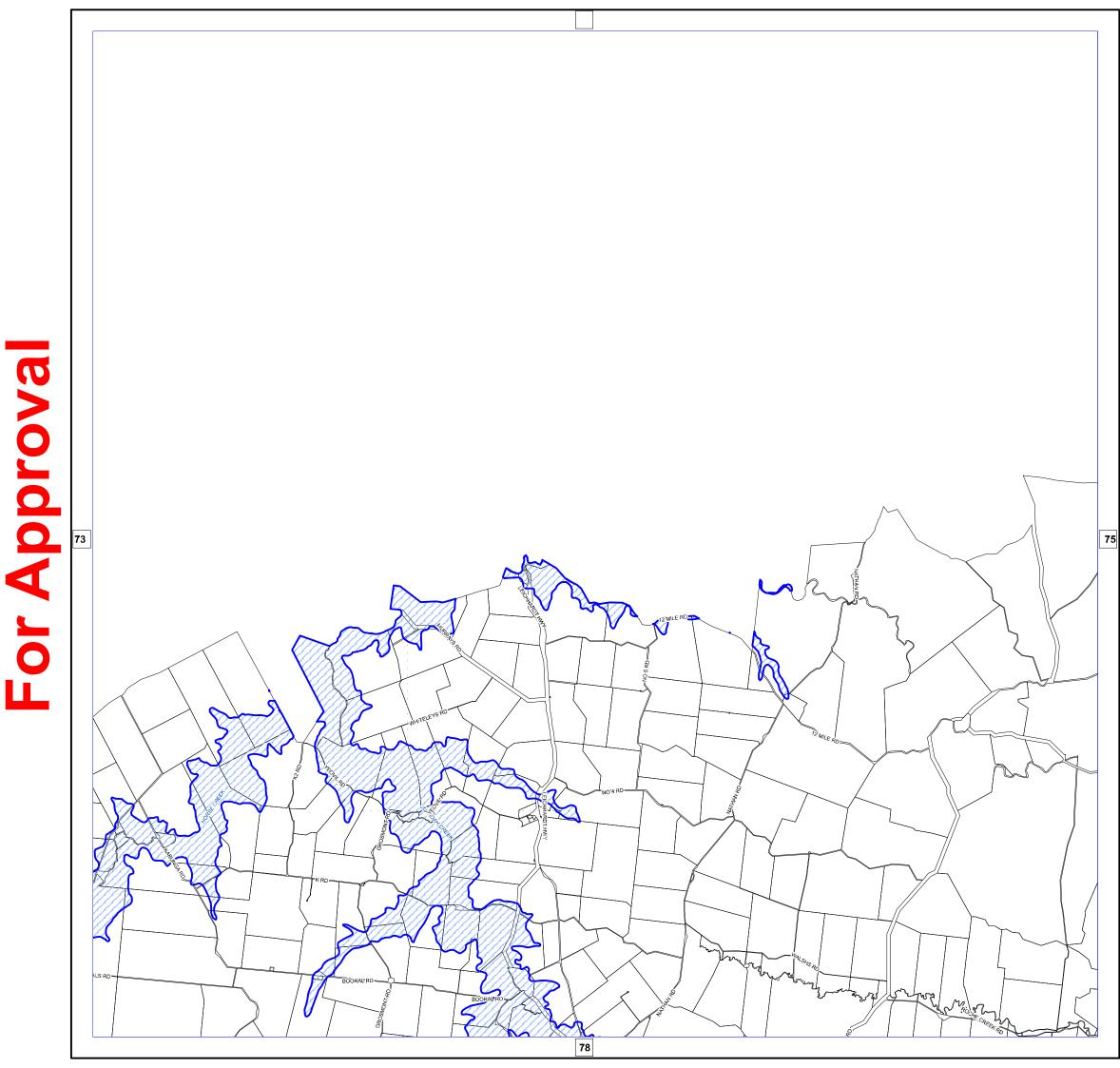
DISCLAIMER: Users of the information recorded in this document (the Information) accept all responsibility and risk associated with the use of the Information and should seek professional advice in relation to dealings with property.

Despite Department of Natural Resources and Mines (DNRM)'s best efforts, DNRM makes no representations or warranties in relation to the Information, and, to the extent permitted by law, exclude or limit all warranties relating to correctness, accuracy, reliability, completeness or currency and all illability for any direct, indirect and consequential costs, losses, damages and expenses incurred in any way (including but not limited to that arising from negligence) in connection with any use of our reliance on the Information.

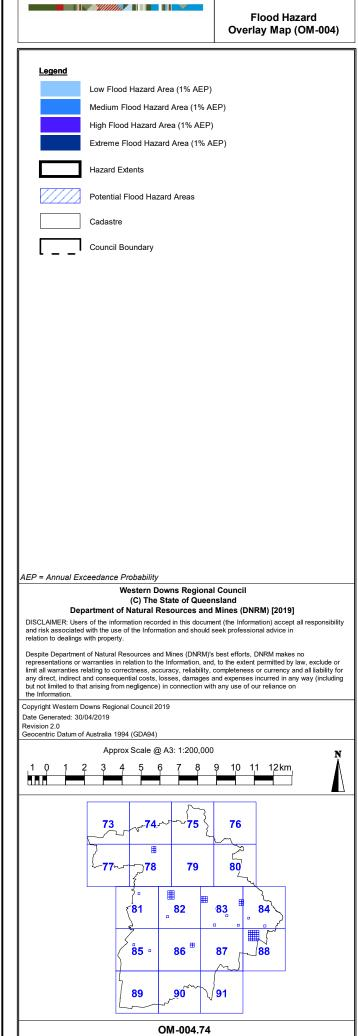
Copyright Western Downs Regional Council 2019

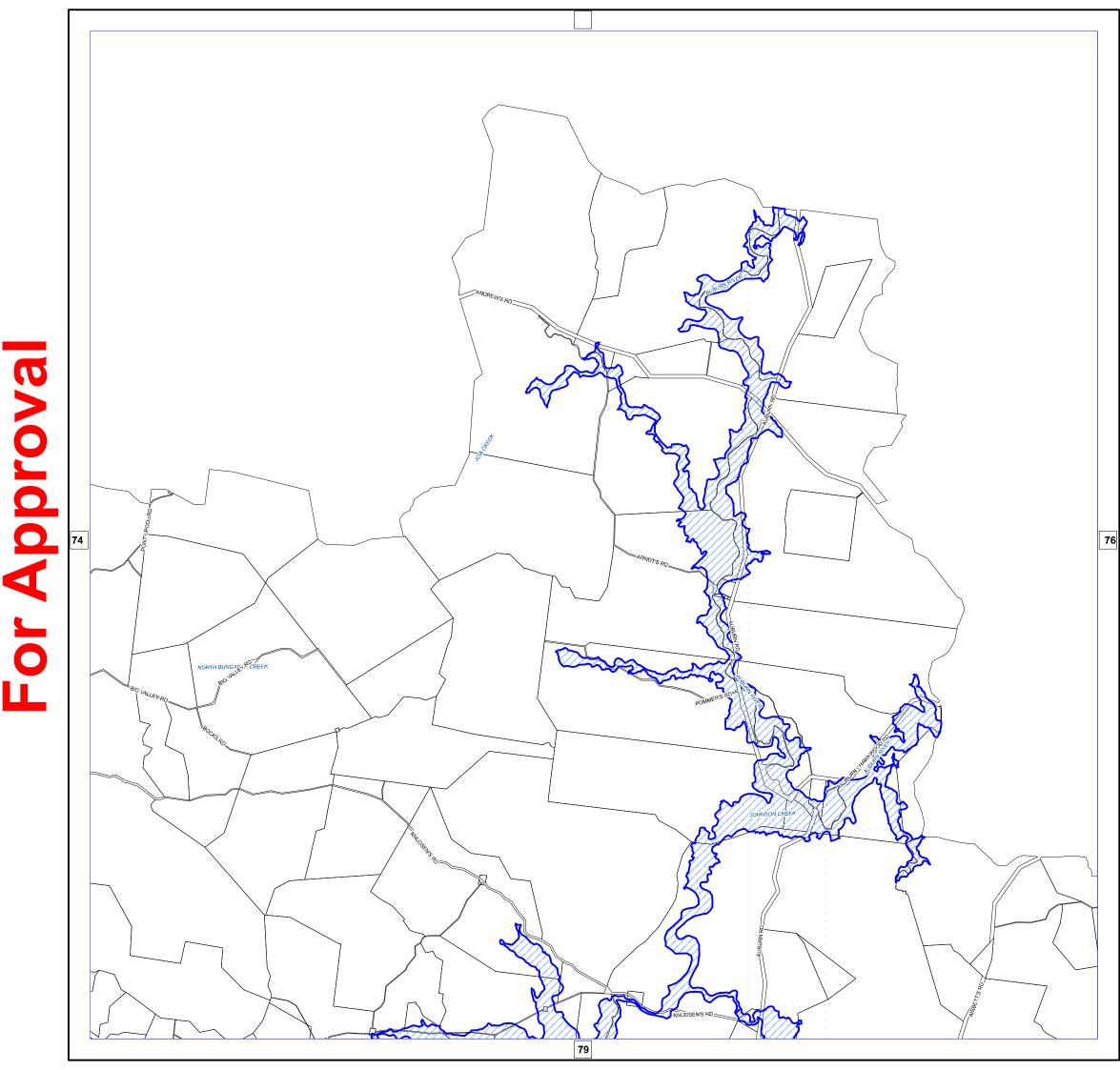
Date Generated: 30/04/2019



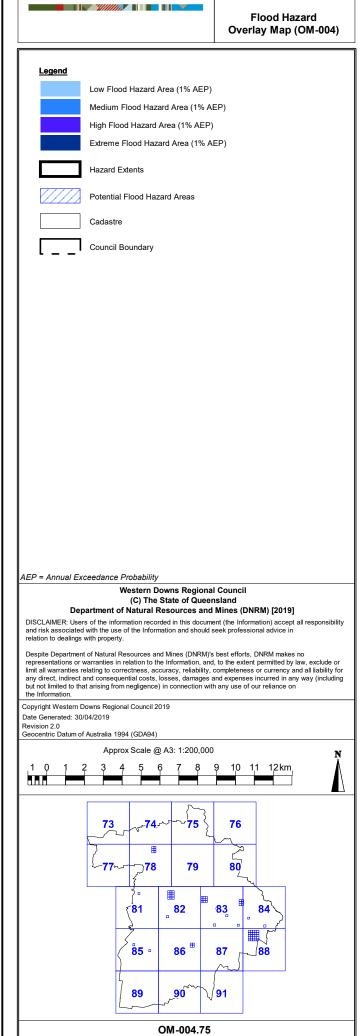


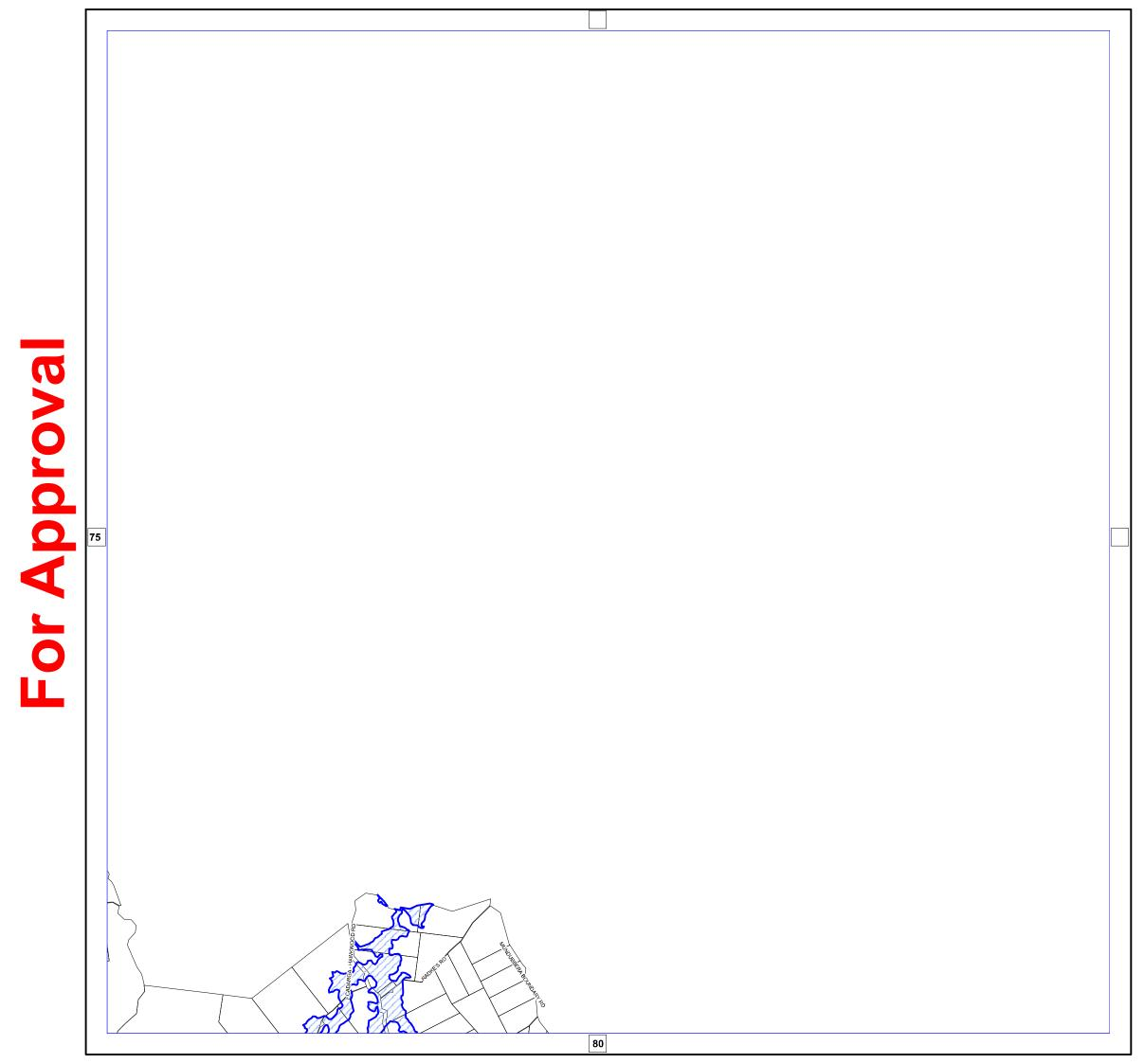












Western Downs Regional Council

Planning Scheme

Flood Hazard Overlay Map (OM-004)

| Leg | jend |
|-----|------|
| | |

Low Flood Hazard Area (1% AEP) Medium Flood Hazard Area (1% AEP) High Flood Hazard Area (1% AEP) Extreme Flood Hazard Area (1% AEP) Hazard Extents

Potential Flood Hazard Areas

Cadastre

Council Boundary

AEP = Annual Exceedance Probability

Western Downs Regional Council (C) The State of Queensland

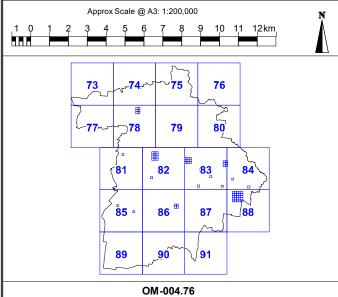
Department of Natural Resources and Mines (DNRM) [2019]

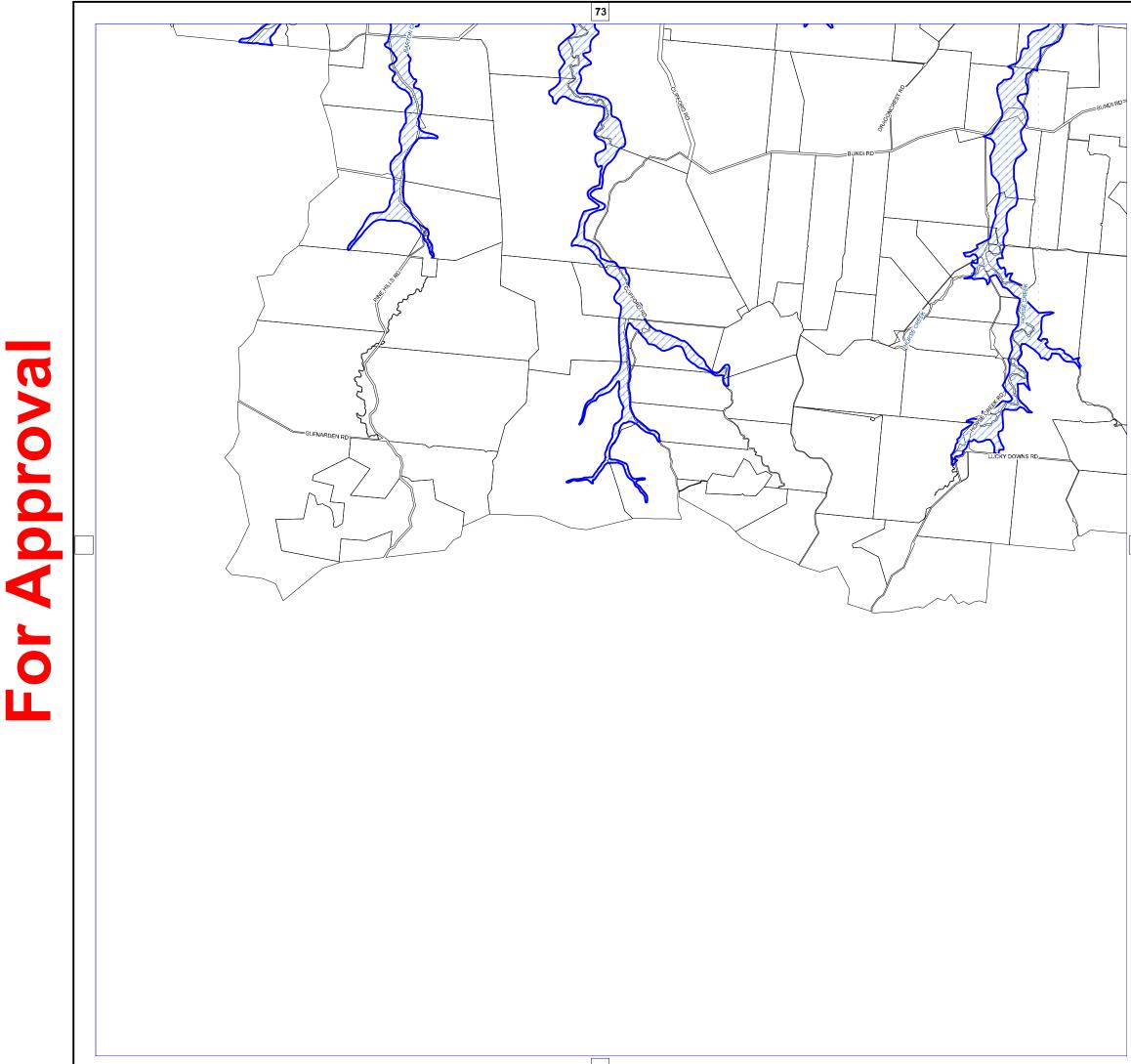
DISCLAIMER: Users of the information recorded in this document (the Information) accept all responsibility and risk associated with the use of the Information and should seek professional advice in relation to dealings with property.

Despite Department of Natural Resources and Mines (DNRM)'s best efforts, DNRM makes no representations or warranties in relation to the Information, and, to the extent permitted by law, exclude or limit all warranties relating to correctness, accuracy, reliability, completeness or currency and all liability for any direct, indirect and consequential costs, losses, damages and expenses incurred in any way (including but not limited to that arising from negligence) in connection with any use of our reliance on the Information.

Copyright Western Downs Regional Council 2019

Date Generated: 30/04/2019







Low Flood Hazard Area (1% AEP) Medium Flood Hazard Area (1% AEP) High Flood Hazard Area (1% AEP) Extreme Flood Hazard Area (1% AEP)

Hazard Extents

Cadastre Council Boundary

Potential Flood Hazard Areas

Legend

78

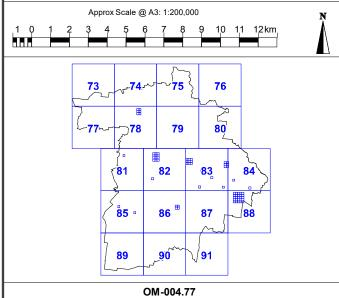
AEP = Annual Exceedance Probability

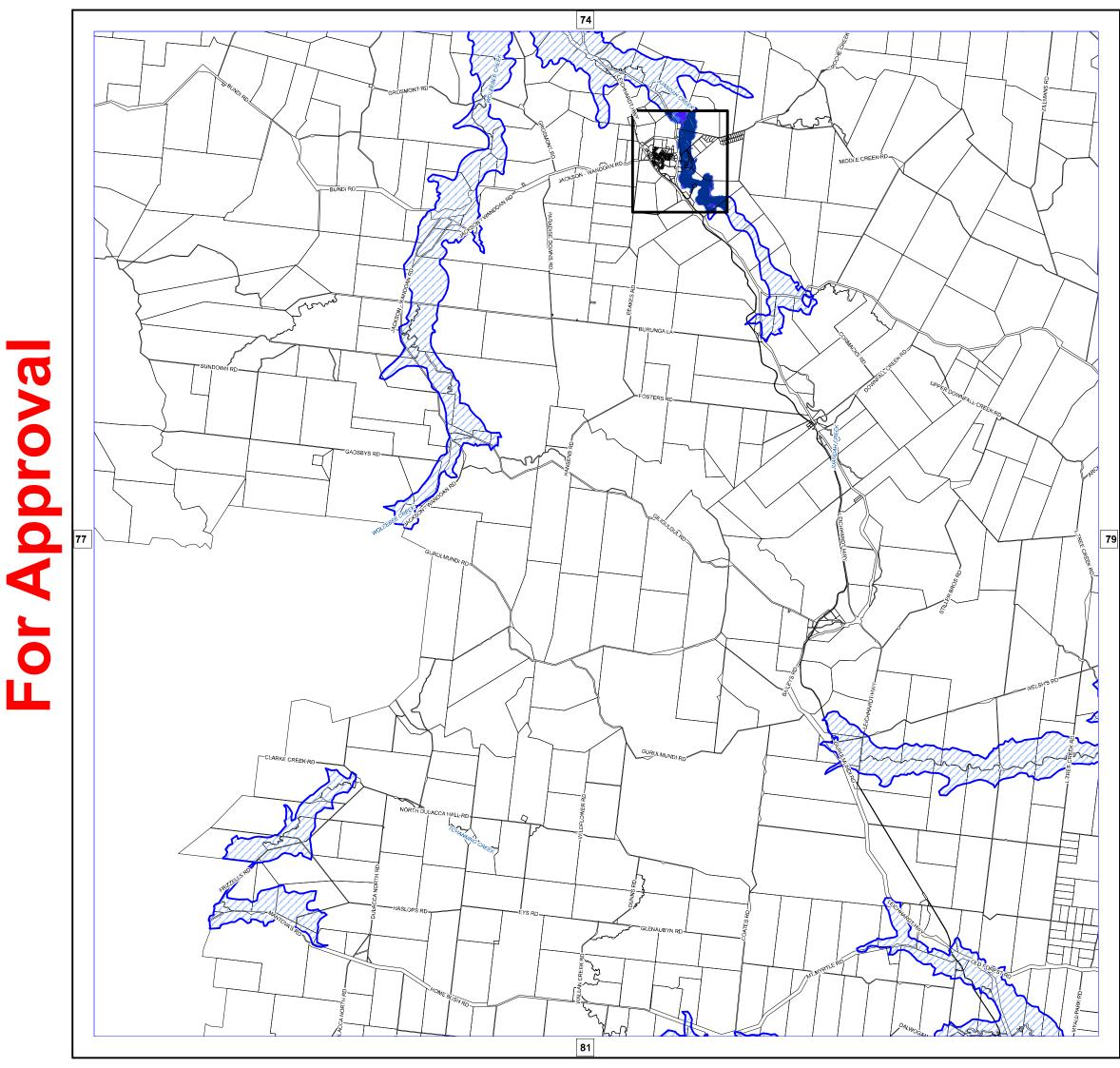
Western Downs Regional Council (C) The State of Queensland Department of Natural Resources and Mines (DNRM) [2019]

DISCLAIMER: Users of the information recorded in this document (the Information) accept all responsibility and risk associated with the use of the Information and should seek professional advice in relation to dealings with property.

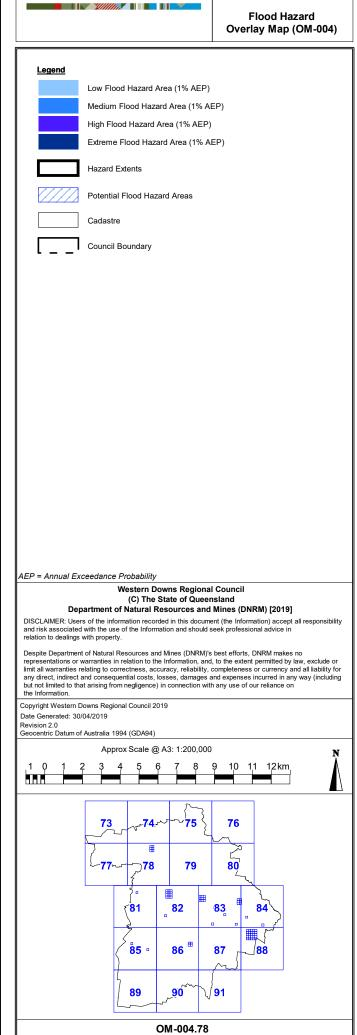
Despite Department of Natural Resources and Mines (DNRM)'s best efforts, DNRM makes no representations or warranties in relation to the Information, and, to the extent permitted by law, exclude or limit all warranties relating to correctness, accuracy, reliability, completeness or currency and all illability for any direct, indirect and consequential costs, losses, damages and expenses incurred in any way (including but not limited to that arising from negligence) in connection with any use of our reliance on the Information.

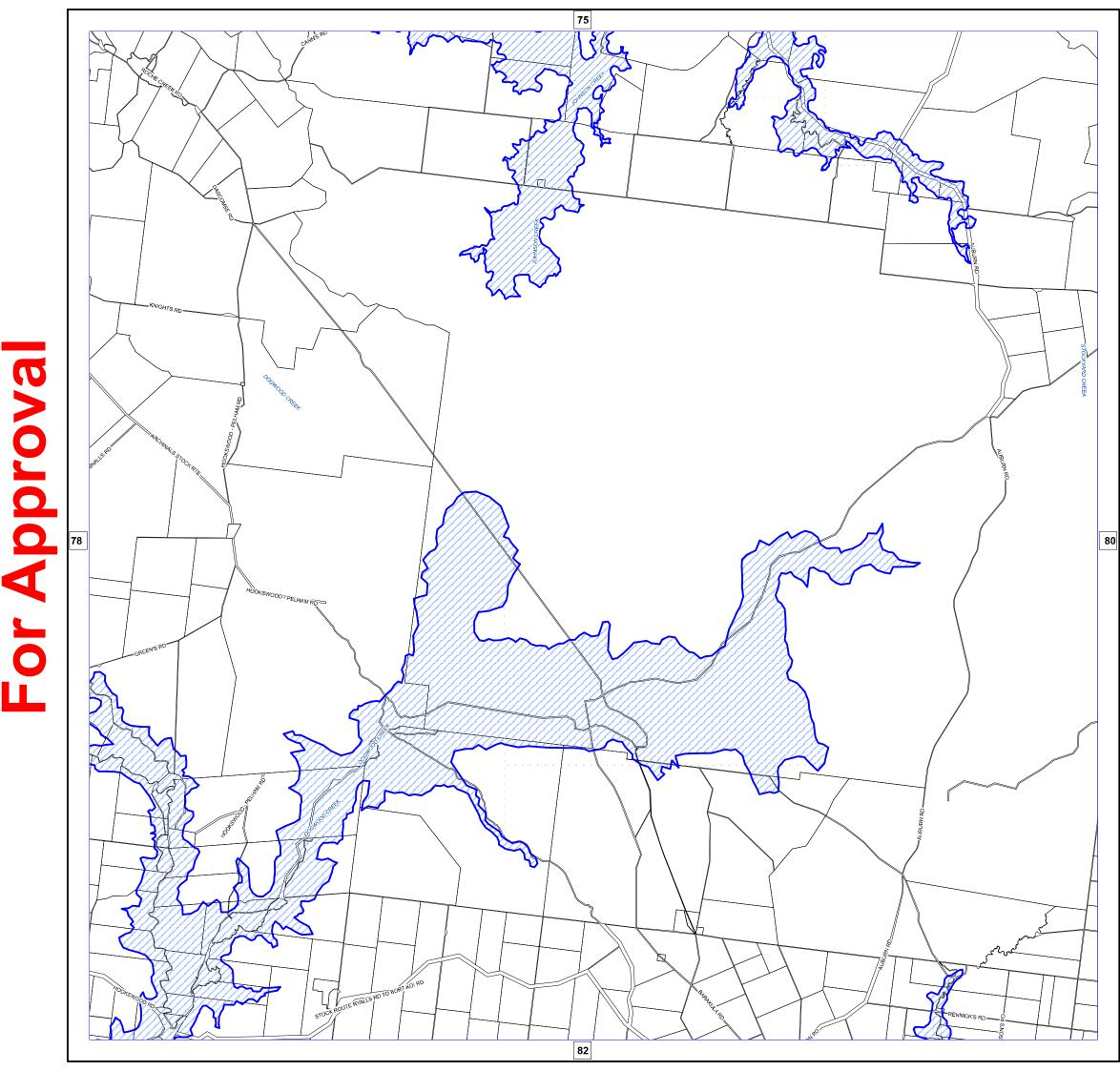
Copyright Western Downs Regional Council 2019 Date Generated: 30/04/2019





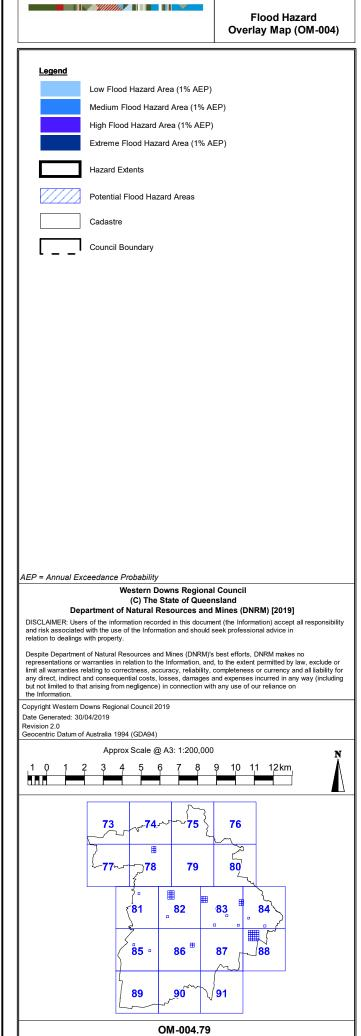


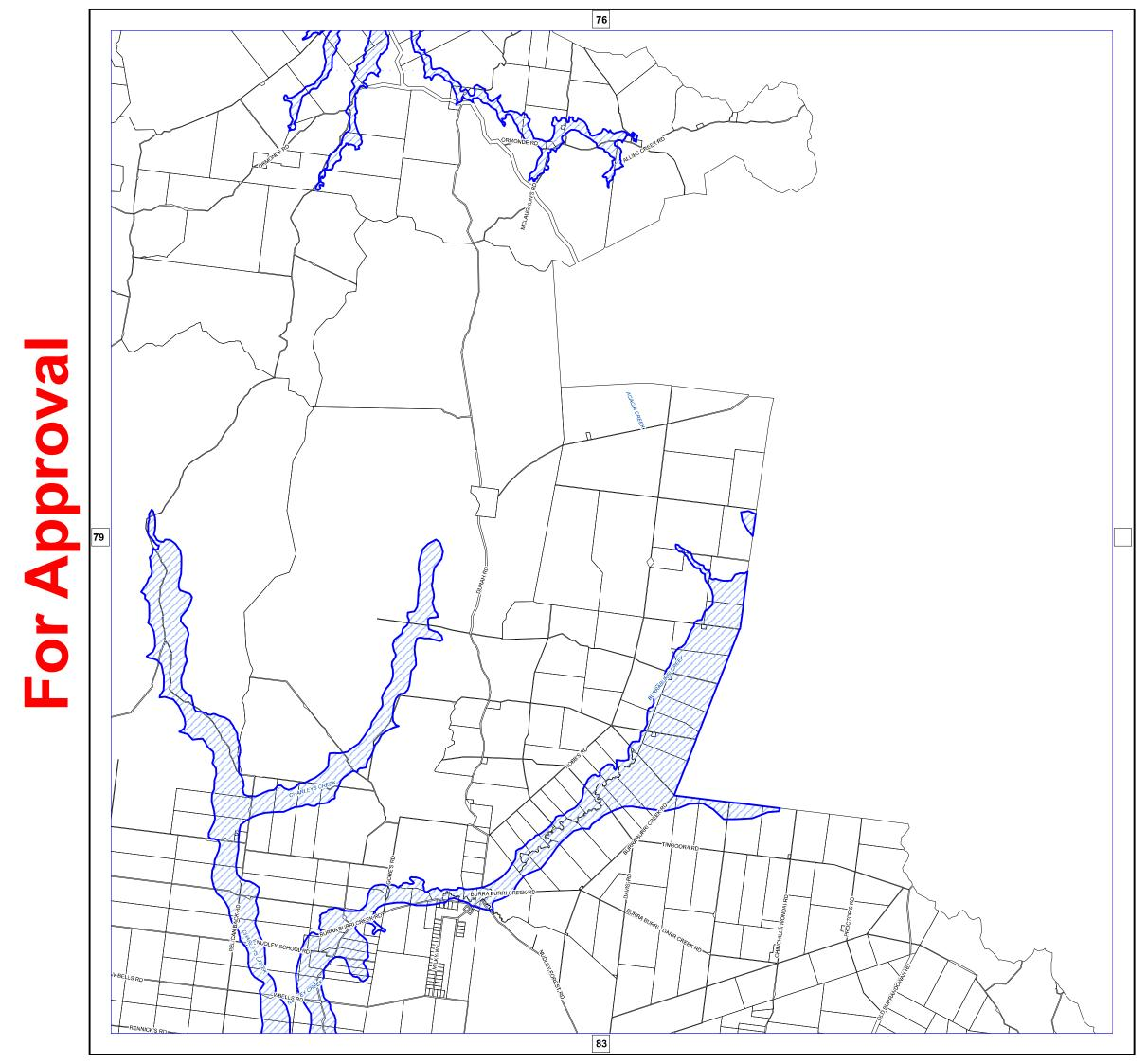






Western Downs





Western Downs Regional Council

Planning Scheme

Flood Hazard Overlay Map (OM-004)

| Leg | end |
|-----|-----|
| | |

Low Flood Hazard Area (1% AEP) Medium Flood Hazard Area (1% AEP) High Flood Hazard Area (1% AEP) Extreme Flood Hazard Area (1% AEP) Hazard Extents

Potential Flood Hazard Areas

Cadastre

Council Boundary

AEP = Annual Exceedance Probability

Western Downs Regional Council (C) The State of Queensland

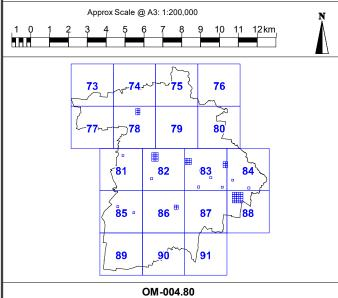
Department of Natural Resources and Mines (DNRM) [2019]

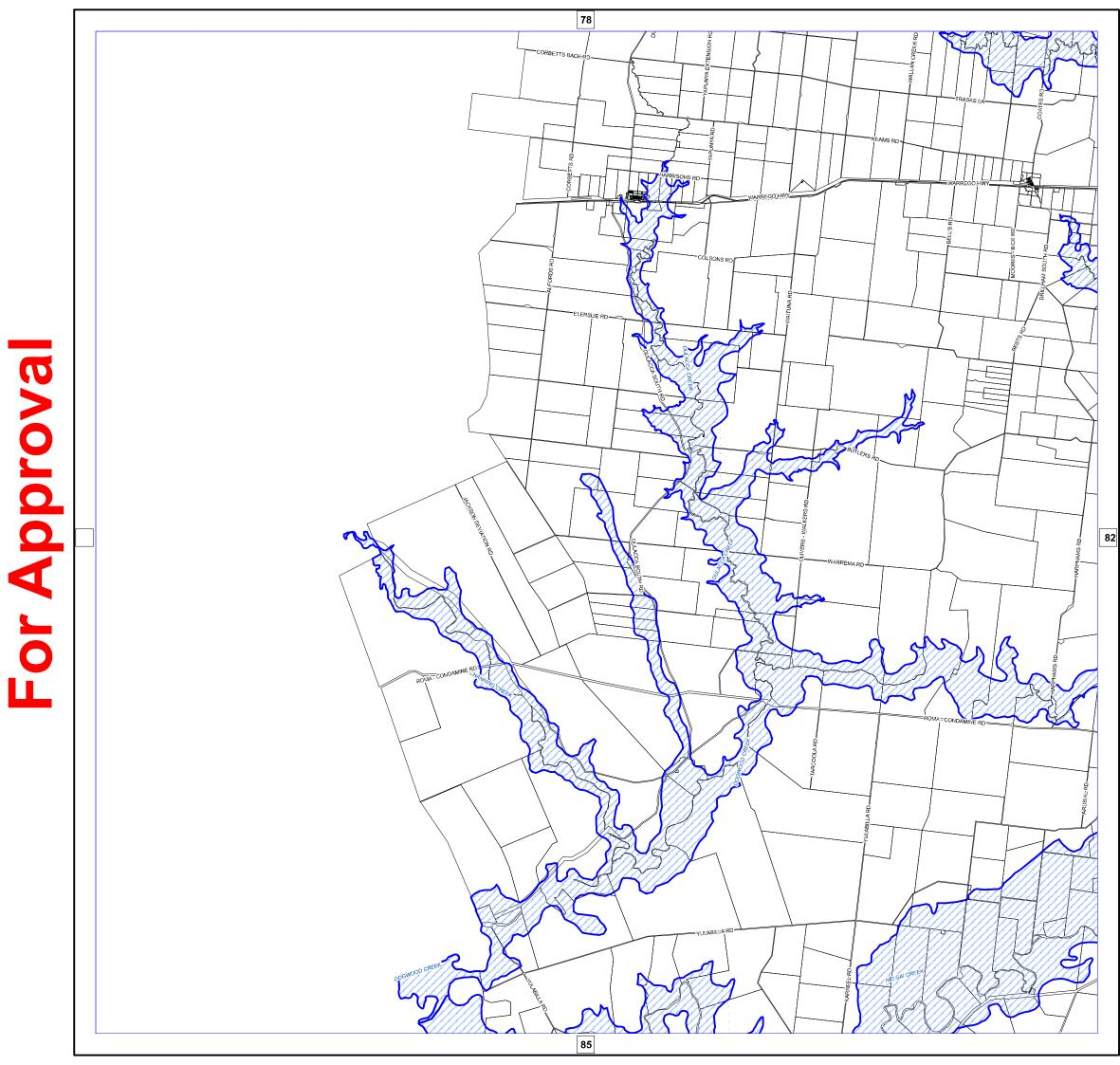
DISCLAIMER: Users of the information recorded in this document (the Information) accept all responsibility and risk associated with the use of the Information and should seek professional advice in relation to dealings with property.

Despite Department of Natural Resources and Mines (DNRM)'s best efforts, DNRM makes no representations or warranties in relation to the Information, and, to the extent permitted by law, exclude or limit all warranties relating to correctness, accuracy, reliability, completeness or currency and all liability for any direct, indirect and consequential costs, losses, damages and expenses incurred in any way (including but not limited to that arising from negligence) in connection with any use of our reliance on the Information.

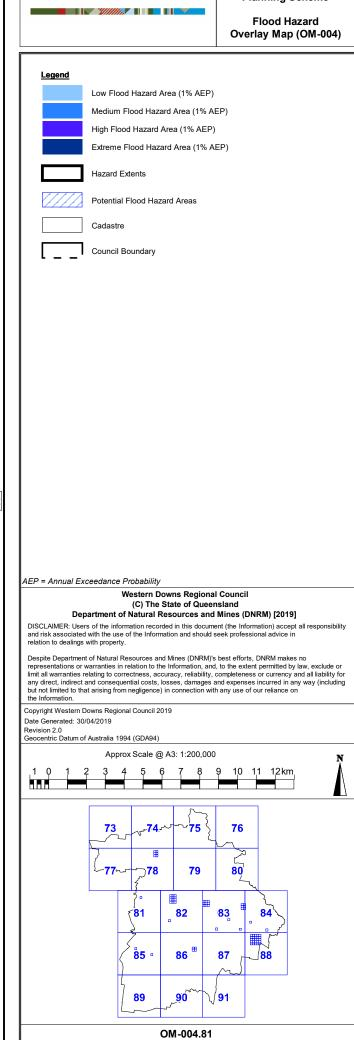
Copyright Western Downs Regional Council 2019

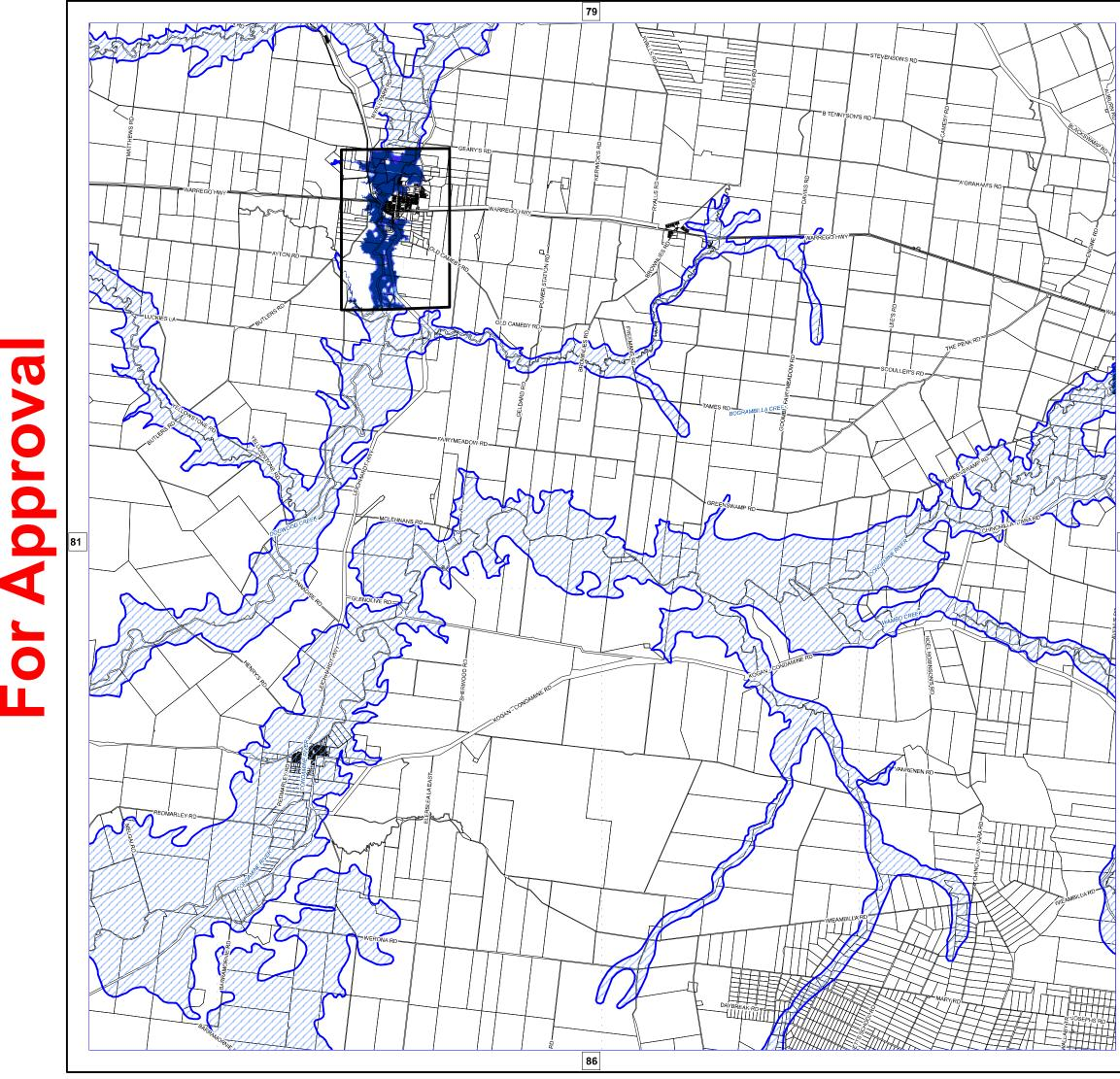
Date Generated: 30/04/2019







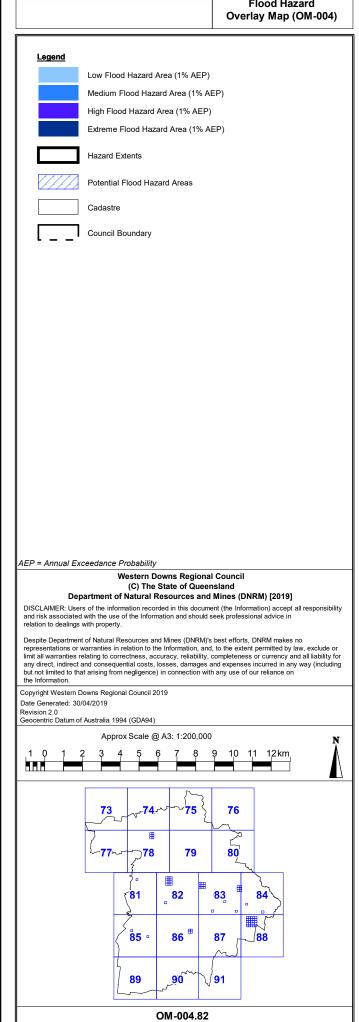


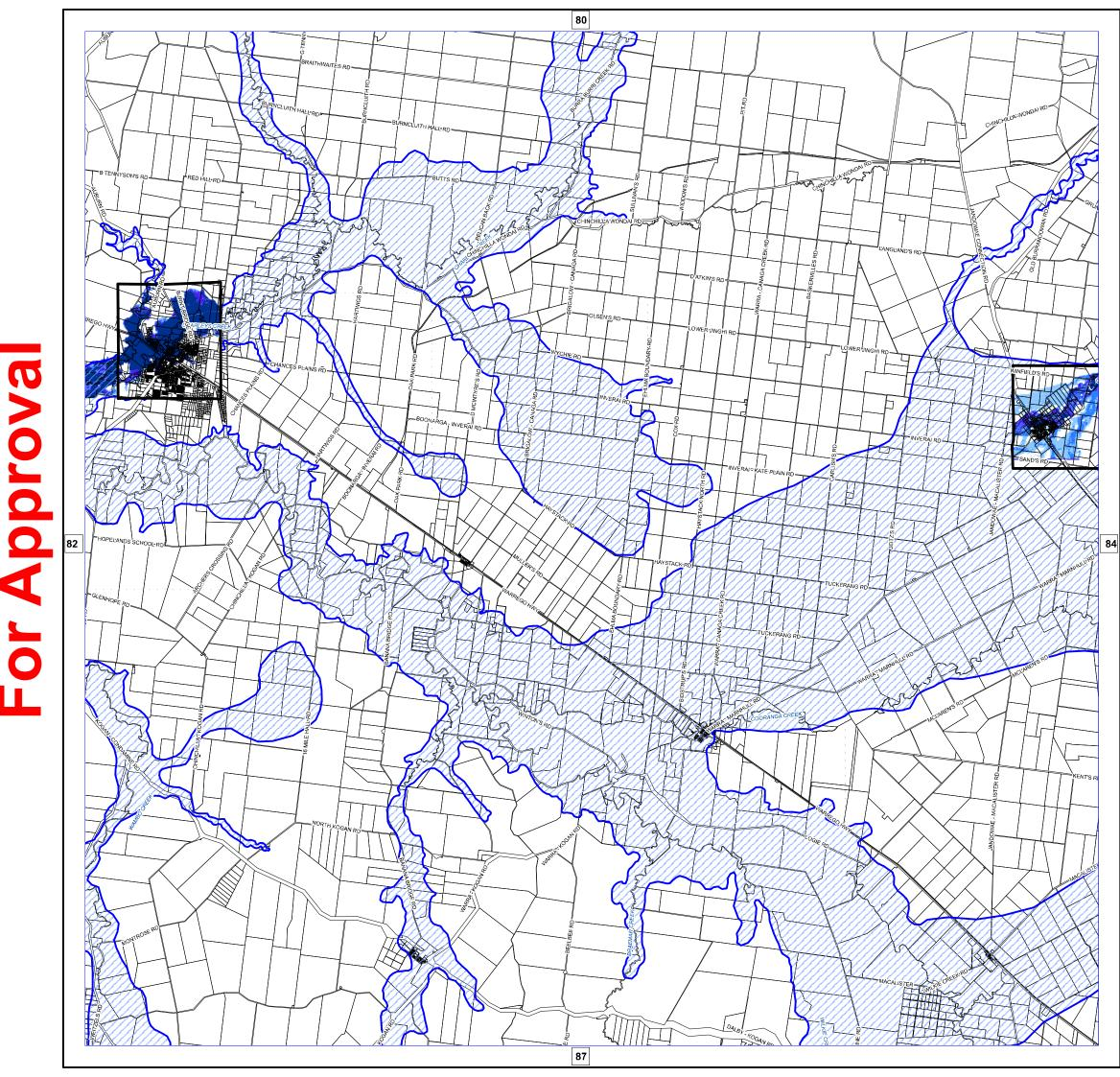




Planning Scheme

Flood Hazard

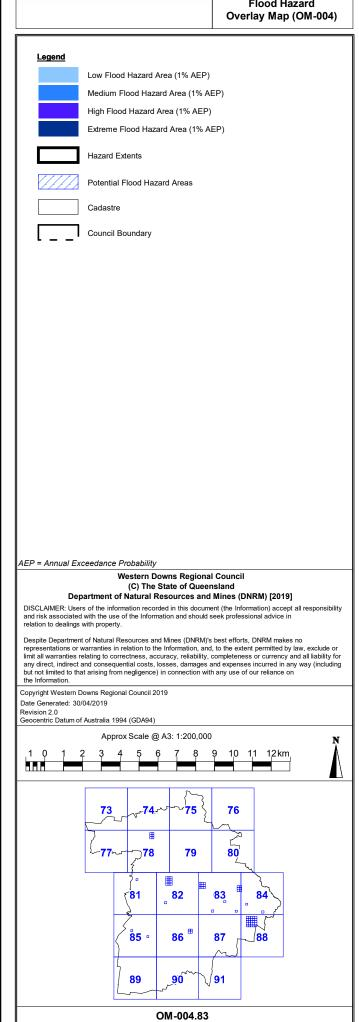


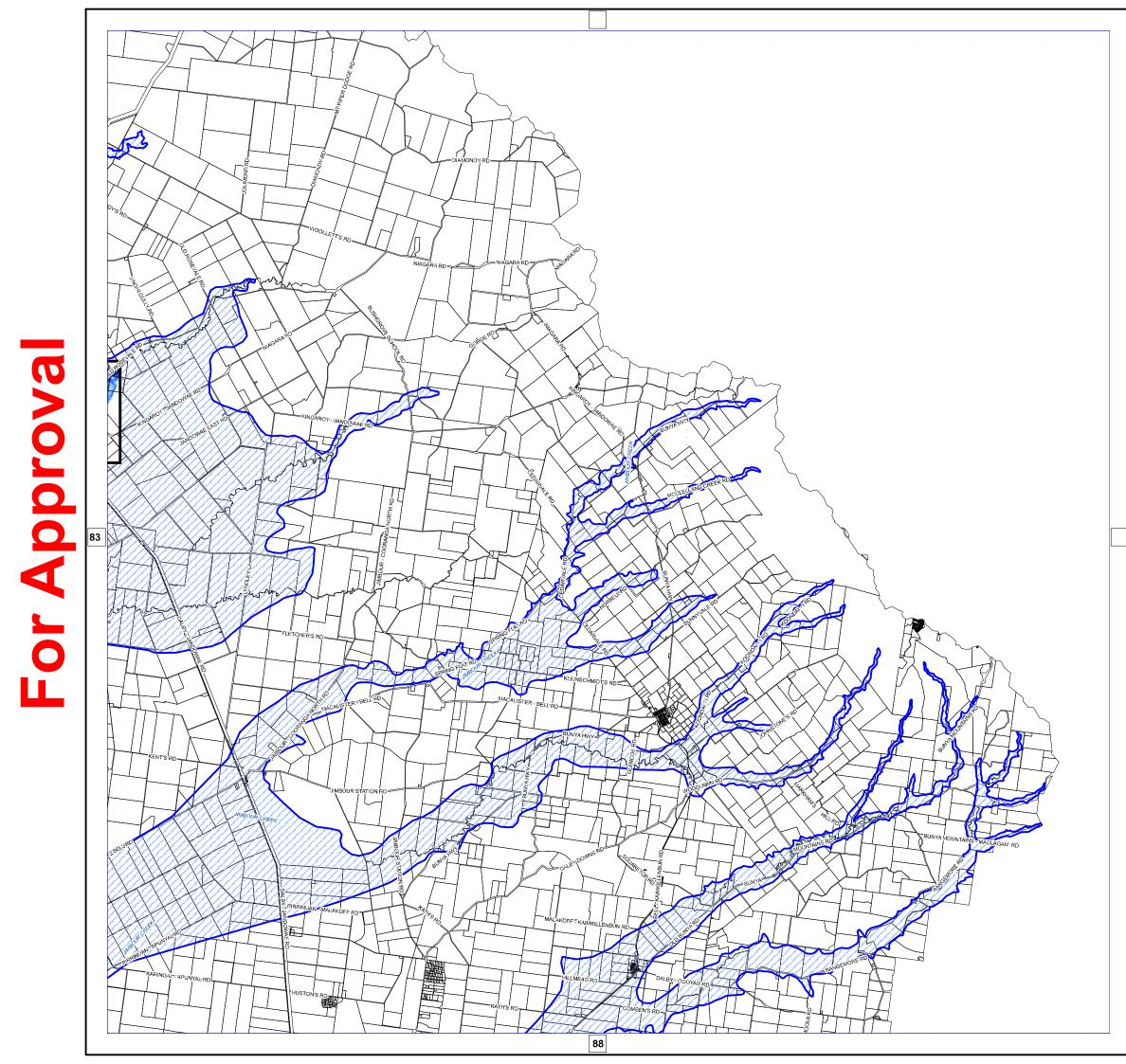




Planning Scheme

Flood Hazard





Western Downs Regional Council

Planning Scheme

Flood Hazard Overlay Map (OM-004)

| Leg | end |
|-----|-----|
| | |

Low Flood Hazard Area (1% AEP) Medium Flood Hazard Area (1% AEP) High Flood Hazard Area (1% AEP) Extreme Flood Hazard Area (1% AEP) Hazard Extents

Potential Flood Hazard Areas

Cadastre

Council Boundary

AEP = Annual Exceedance Probability

Western Downs Regional Council (C) The State of Queensland

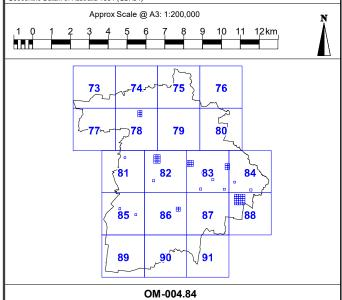
Department of Natural Resources and Mines (DNRM) [2019]

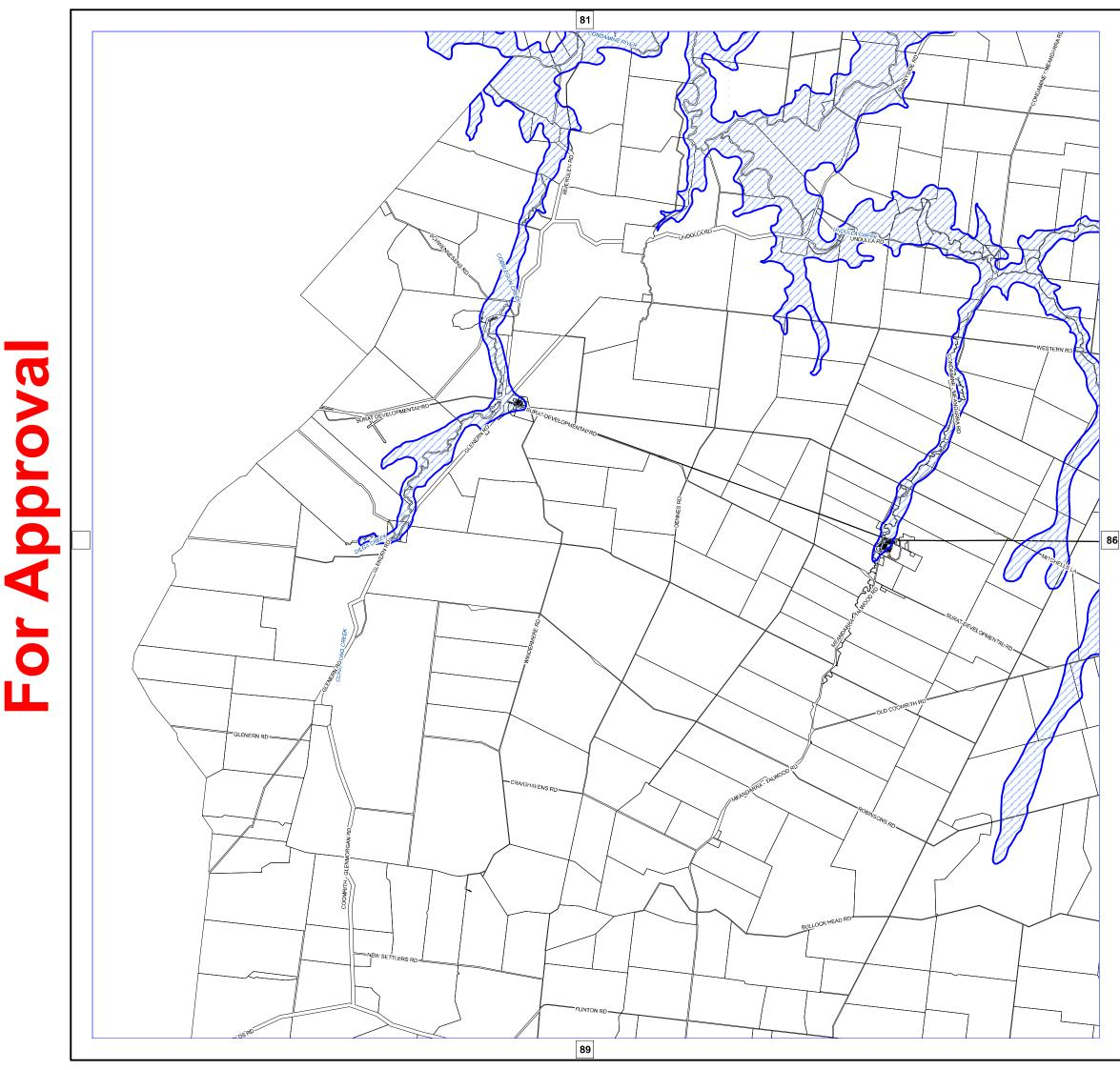
DISCLAIMER: Users of the information recorded in this document (the Information) accept all responsibility and risk associated with the use of the Information and should seek professional advice in relation to dealings with property.

Despite Department of Natural Resources and Mines (DNRM)'s best efforts, DNRM makes no representations or warranties in relation to the Information, and, to the extent permitted by law, exclude or limit all warranties relating to correctness, accuracy, reliability, completeness or currency and all liability for any direct, indirect and consequential costs, losses, damages and expenses incurred in any way (including but not limited to that arising from negligence) in connection with any use of our reliance on the Information.

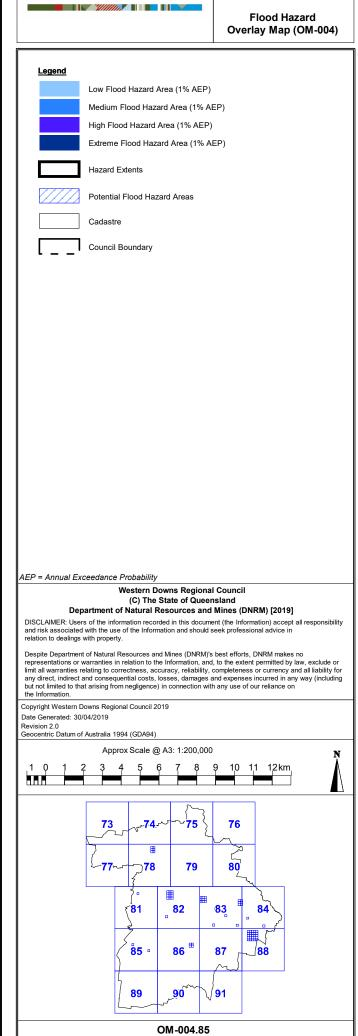
Copyright Western Downs Regional Council 2019

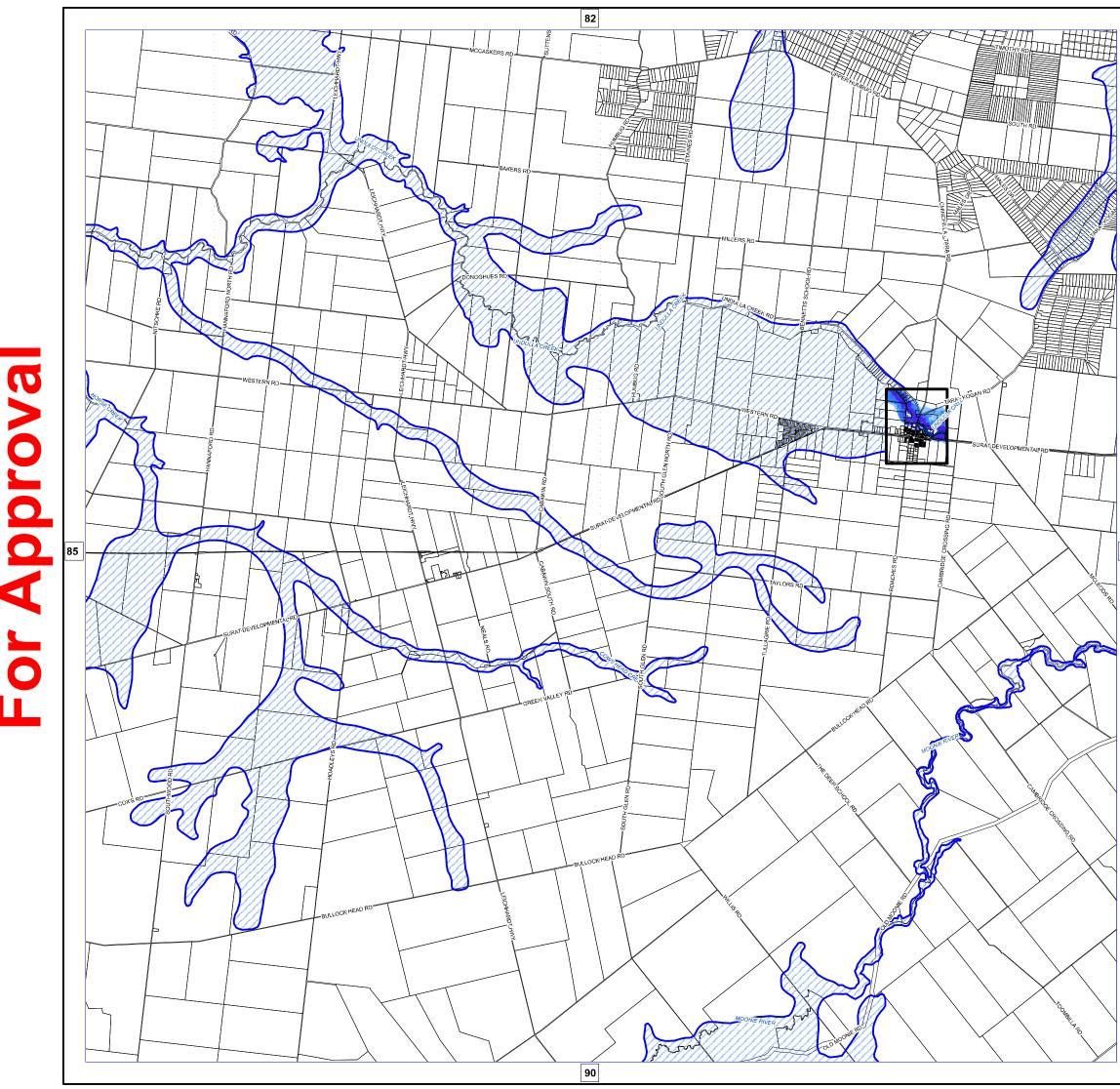
Date Generated: 30/04/2019













Western Downs Regional Council

Planning Scheme

Flood Hazard Overlay Map (OM-004)



Low Flood Hazard Area (1% AEP) Medium Flood Hazard Area (1% AEP) High Flood Hazard Area (1% AEP) Extreme Flood Hazard Area (1% AEP)

Hazard Extents

Potential Flood Hazard Areas

Cadastre

Council Boundary



AEP = Annual Exceedance Probability

Western Downs Regional Council (C) The State of Queensland

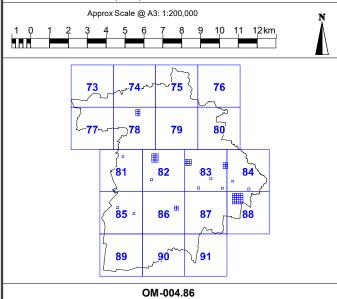
Department of Natural Resources and Mines (DNRM) [2019]

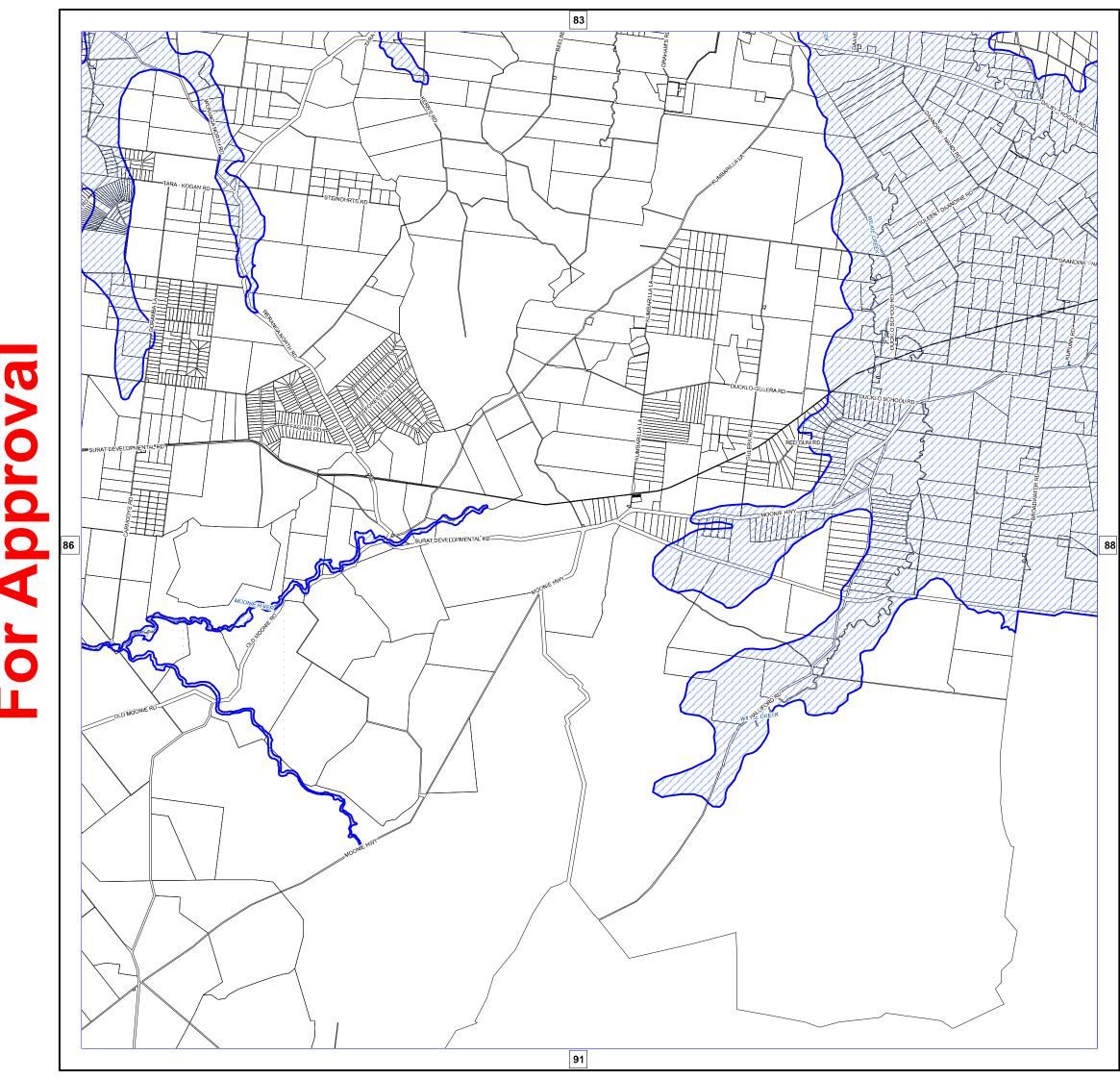
DISCLAIMER: Users of the information recorded in this document (the Information) accept all responsibility and risk associated with the use of the Information and should seek professional advice in relation to dealings with property.

Despite Department of Natural Resources and Mines (DNRM)'s best efforts, DNRM makes no representations or warranties in relation to the Information, and, to the extent permitted by law, exclude or limit all warranties relating to correctness, accuracy, reliability, completeness or currency and all liability for any direct, indirect and consequential costs, losses, damages and expenses incurred in any way (including but not limited to that arising from negligence) in connection with any use of our reliance on the Information.

Copyright Western Downs Regional Council 2019

Date Generated: 30/04/2019



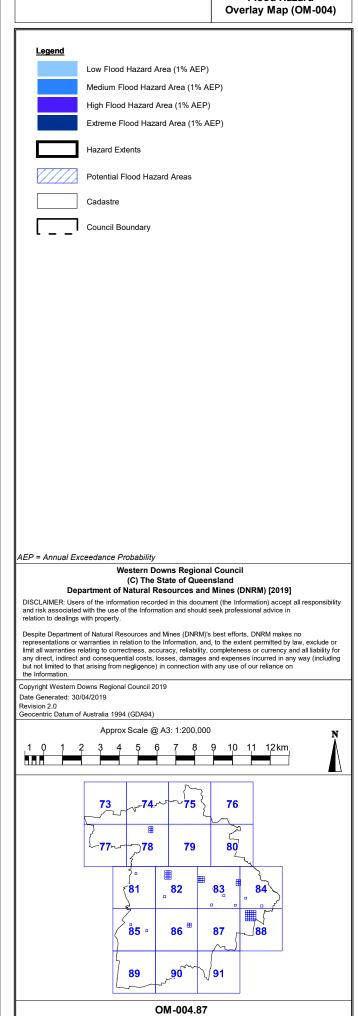


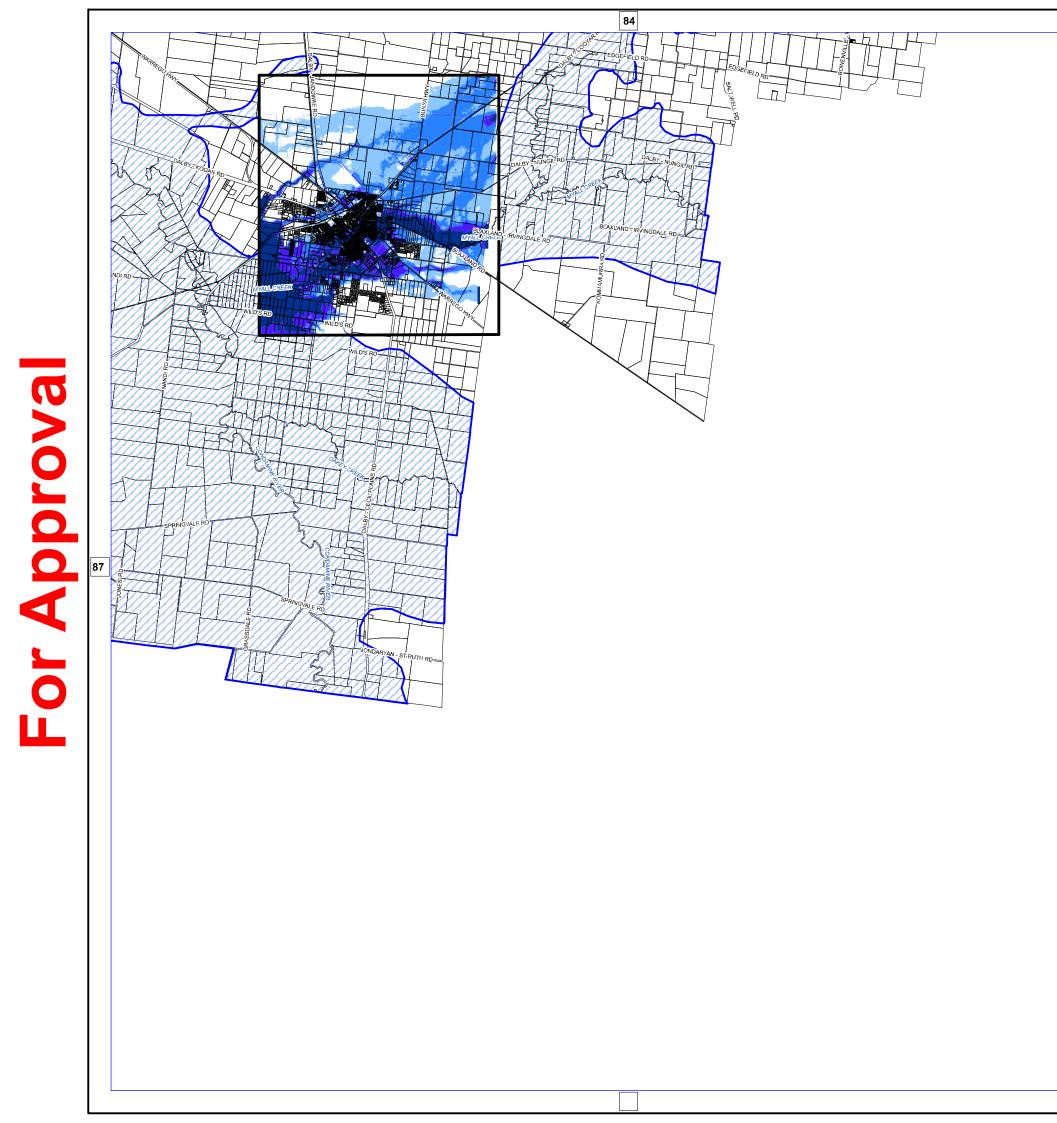


Western Downs **Regional Council**

Planning Scheme

Flood Hazard





Western Downs **Regional Council**

Planning Scheme

Flood Hazard Overlay Map (OM-004)

| Leg | end |
|-----|-----|
| | |

Low Flood Hazard Area (1% AEP) Medium Flood Hazard Area (1% AEP) High Flood Hazard Area (1% AEP) Extreme Flood Hazard Area (1% AEP) Hazard Extents



Potential Flood Hazard Areas

Cadastre

Council Boundary

AEP = Annual Exceedance Probability

Western Downs Regional Council (C) The State of Queensland

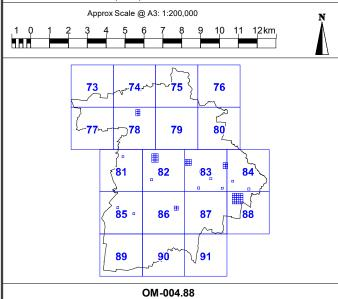
Department of Natural Resources and Mines (DNRM) [2019]

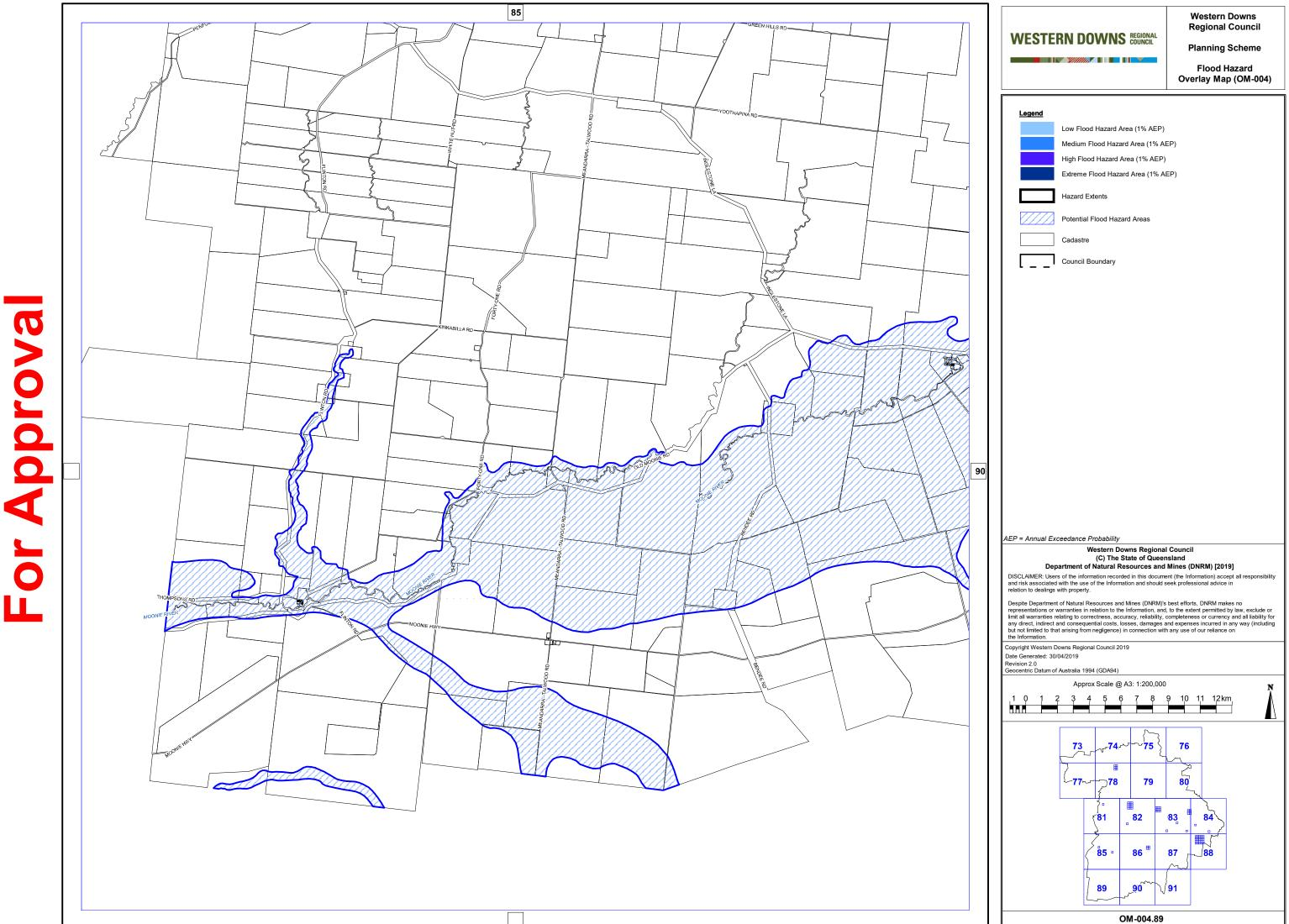
DISCLAIMER: Users of the information recorded in this document (the Information) accept all responsibility and risk associated with the use of the Information and should seek professional advice in relation to dealings with property.

Despite Department of Natural Resources and Mines (DNRM)'s best efforts, DNRM makes no representations or warranties in relation to the Information, and, to the extent permitted by law, exclude or limit all warranties relating to correctness, accuracy, reliability, completeness or currency and all illability for any direct, indirect and consequential costs, losses, damages and expenses incurred in any way (including but not limited to that arising from negligence) in connection with any use of our reliance on the Information.

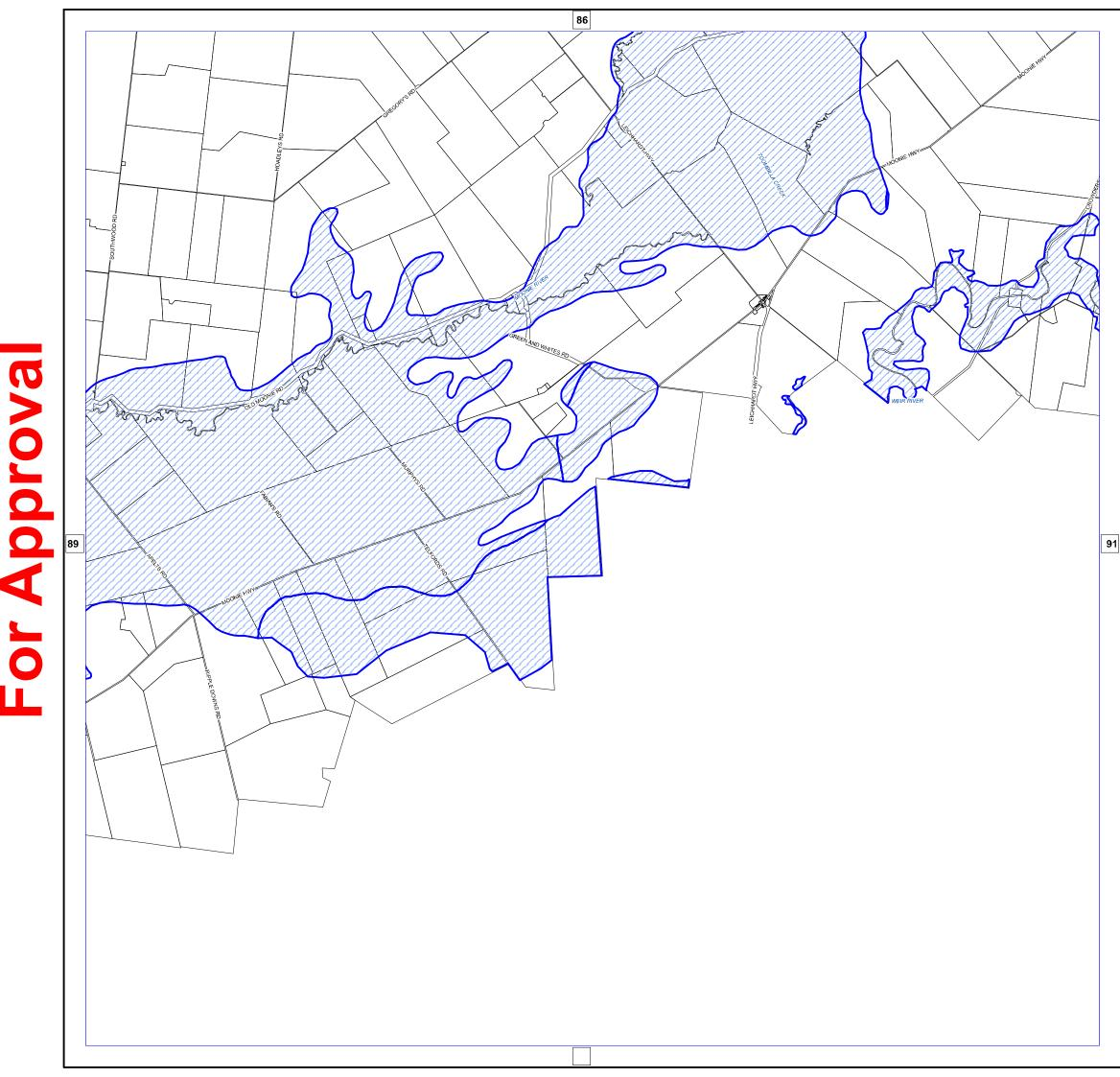
Copyright Western Downs Regional Council 2019

Date Generated: 30/04/2019

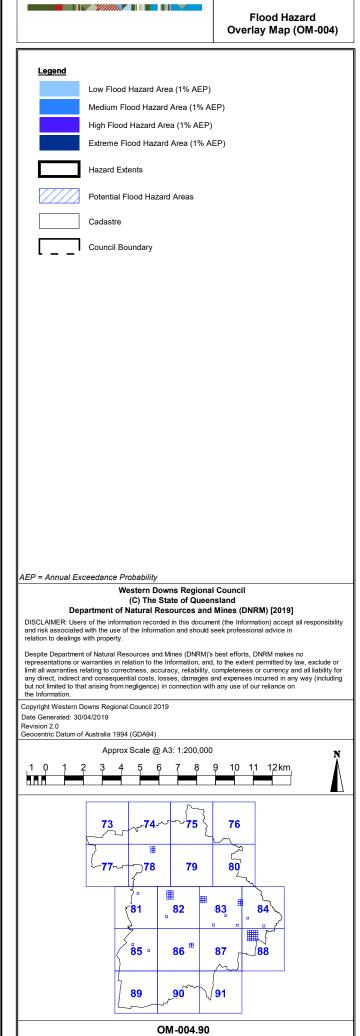


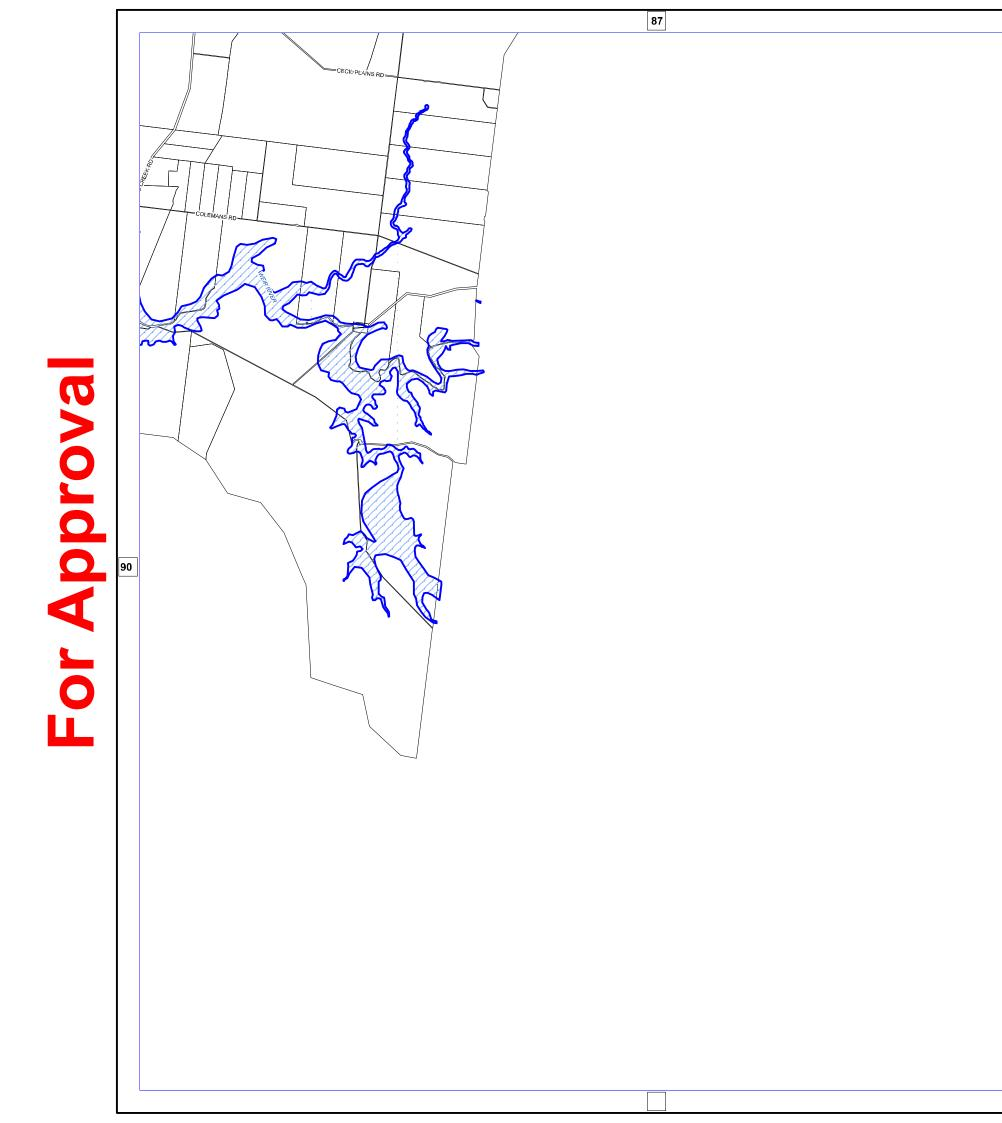












Western Downs Regional Council

Planning Scheme

Flood Hazard Overlay Map (OM-004)

| Leg | jend |
|-----|------|
| | |

Low Flood Hazard Area (1% AEP) Medium Flood Hazard Area (1% AEP) High Flood Hazard Area (1% AEP) Extreme Flood Hazard Area (1% AEP) Hazard Extents

Potential Flood Hazard Areas

Cadastre

Council Boundary

AEP = Annual Exceedance Probability

Western Downs Regional Council (C) The State of Queensland

Department of Natural Resources and Mines (DNRM) [2019]

DISCLAIMER: Users of the information recorded in this document (the Information) accept all responsibility and risk associated with the use of the Information and should seek professional advice in relation to dealings with property.

Despite Department of Natural Resources and Mines (DNRM)'s best efforts, DNRM makes no representations or warranties in relation to the Information, and, to the extent permitted by law, exclude or limit all warranties relating to correctness, accuracy, reliability, completeness or currency and all liability for any direct, indirect and consequential costs, losses, damages and expenses incurred in any way (including but not limited to that arising from negligence) in connection with any use of our reliance on the Information.

Copyright Western Downs Regional Council 2019

Date Generated: 30/04/2019

